# U.S. Navy Marine Species Monitoring Program

This is a work product for the purpose of technical review. All data and information in this presentation is preliminary and should not be cited or reproduced without first contacting the presenter. All field work is conducted under appropriate permits under ESA/MMPA.

Please visit the US Navy Marine Species Monitoring Program web portal for additional information on this project — <a href="https://www.navymarinespeciesmonitoring.us"><u>www.navymarinespeciesmonitoring.us</u></a>

#### Atlantic Large Whale Assessment:

# Passive Acoustic Monitoring in the Northwest Atlantic Ocean (2006– Current)

Genevieve Davis <sup>1</sup>, Mark Baumgartner <sup>2</sup>, Danielle Cholewiak <sup>1</sup>, Julianne Gurnee <sup>1</sup>, Sofie Van Parijs <sup>1</sup>





- <sup>1</sup> Northeast Fisheries Science Center
- <sup>2</sup> Woods Hole Oceanographic Institute

#### PAM in the Northwest Atlantic

- Archival analysis of all existing passive acoustic data
  - Species focus: right, fin, sei, blue, humpback whales



North Atlantic right whale



fin whale



sei whale



blue whale



humpback whale

- 2. Current data collection efforts
  - Consistent effort and data coverage for three years
  - Focus on all species: mysticetes & odontocetes



#### PAM in the Northwest Atlantic

- Archival analysis of all existing passive acoustic data
  - Species focus: right, fin, sei, blue, humpback whales



North Atlantic right whale



fin whale



sei whale



blue whale



humpback whale

- 2. Current data collection efforts
  - Consistent effort and data coverage for three years
  - Focus on all species: mysticetes & odontocetes



### Passive Acoustic Monitoring for NARW

#### Changes in movement:

- Prior to 2010: movements fairly predictable
- Post 2010: Where are they going?
- We need to understand migration routes prior to and post 2010

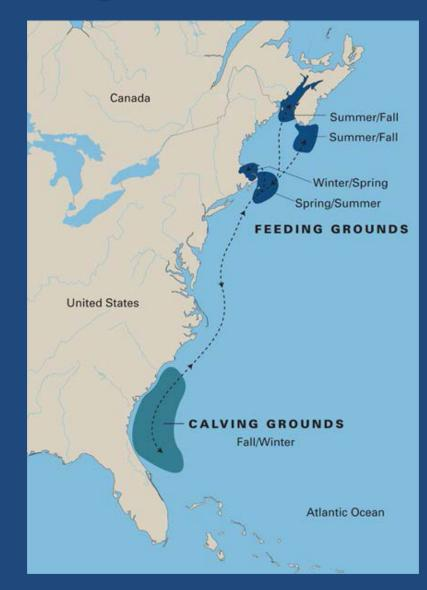





Figure: ocean.si.edu

### Migration routes & seasonal occurrence

o Timing

Distance from Shore

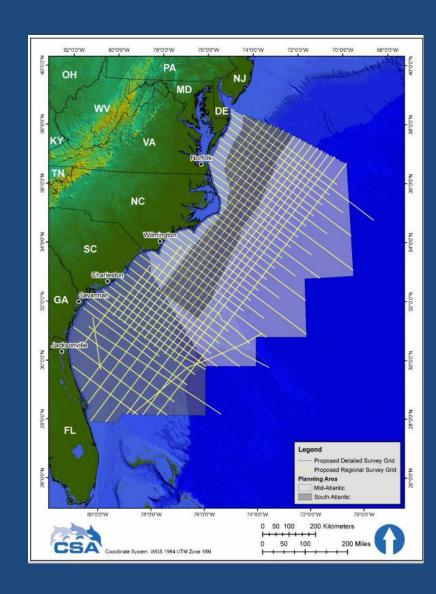
Dispersed or in groups





# Need for information

- Ongoing threats
  - Entanglement and ship strike
  - Renewable energy development
  - Naval operations
- Upcoming threats
  - Seismic exploration (postponed as of today)





# Passive Acoustic Monitoring for NARW seasonal occurence

#### Previous studies:

- Concentration on specific areas
- Often short-term (1-2 years or less)

#### o This project:

- Large scale
- · Call for W. Atlantic data
- Incorporate all available data






#### Data Contributors/Collaborators

- Ana Sirovic, John Hildebrand; Scripps Institution of Oceanography
- Andy Read, Joy Stanistreet, Lynne Hodge; Duke University
- Catherine Berchok; NOAA National Marine Mammal Laboratory
- Chris Clark, Russ Charif, Holger Klinck, Aaron Rice; Cornell University
- Dave Mellinger, Sharon Nieukirk; Oregon State University
- Erin Summers; Maine Department of Marine Resources
- Gary Buchanan; New Jersey Department of Environmental Protection
- Kathleen Dudzinski; Dolphin Communication Project
- · Helen Bailey; University of Maryland
- · Hilary Moors-Murphy; Department of Fisheries and Oceans Canada
- Joel Bell, Jaqueline Bort, Anu Kumar; NAVFAC Naval Facilities Engineering Command
- Julien Delarue, Bruce Martin; JASCO Applied Sciences
- Kate Stafford; University of Washington
- Scott Kraus; New England Aquarium
- Sean Todd; College of the Atlantic
- Susan Parks; Syracuse University
- · Lance Garrison, Melissa Soldevilla; NOAA Southeast Fisheries Science Center
- Mike Thompson, David Wiley, Leila Hatch; NOS Stellwagen Bank National Marine Sanctuary
- Denise Risch, Scottish Association for Marine Science





MARU
(Marine Autonomous
Recording Unit)
Cornell University



HARP
(High-frequency Acoustic Recording Package)
Scripps Institution of Oceanography



AMAR
(Autonomous Multichannel
Acoustic Recorder)
Jasco Applied Sciences







NOAA PMEL & Oregon State University

#### Available Passive Acoustic Data

#### Recordings from:

- 。 2004 to 2014
- o 2 weeks to 2 years of continuous data
- Deployments in the form of:

Single Units

**Arrays** 



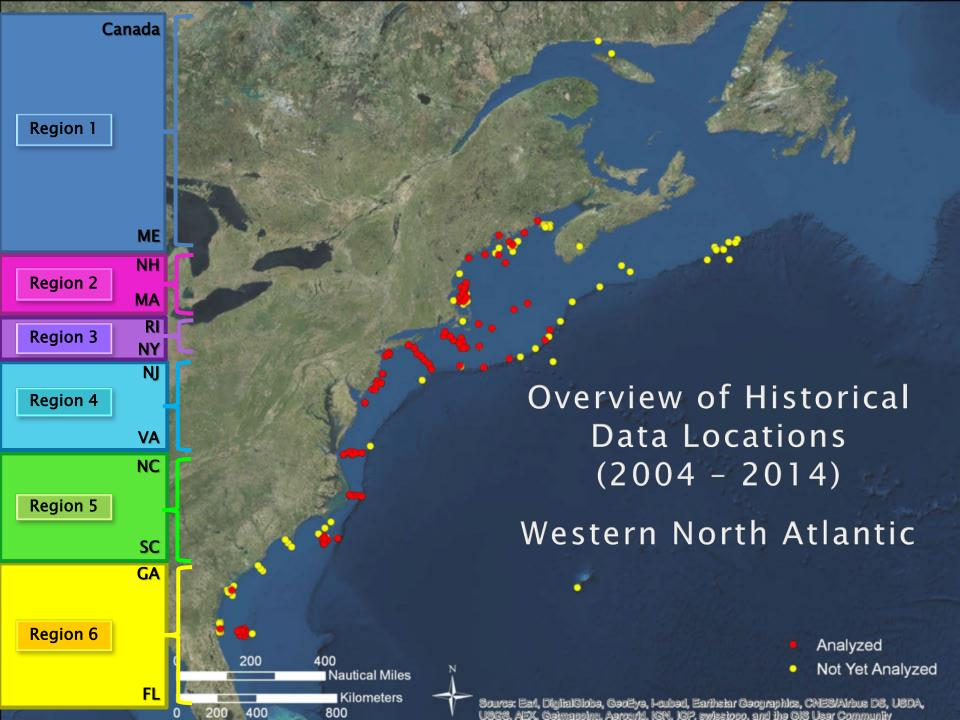




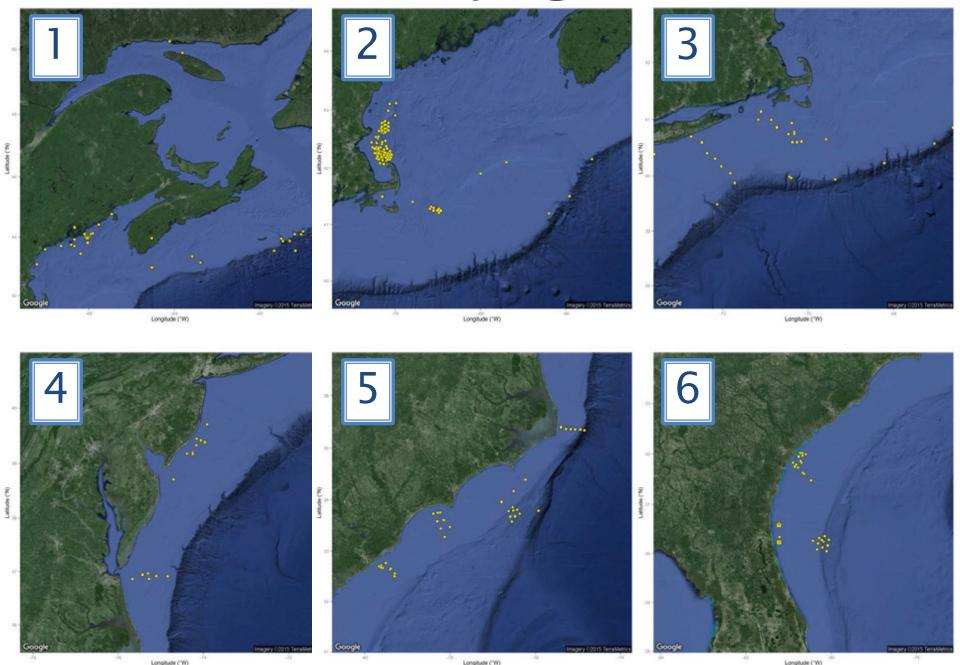








# Data by region

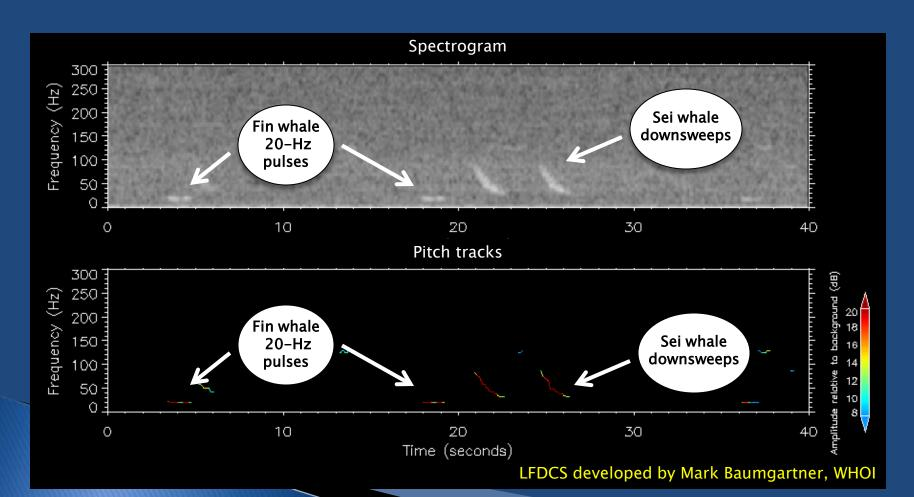


#### Combined Available Data for Migratory **Corridor Analysis** Region 1 2005 2006 2004 2007 2009 2011 2012 2013 2014 Year W Sp Su F W Sp Su F W Sp Su W Sp Su W Sp Su F W Sp Su W Sp Su F W Sp Su F W Sp Su F W Sp Su W Sp Su F Region 2 **Region 3 Region 4** Region 5 Key % of Color Month Code Region 6 25 50 75 100



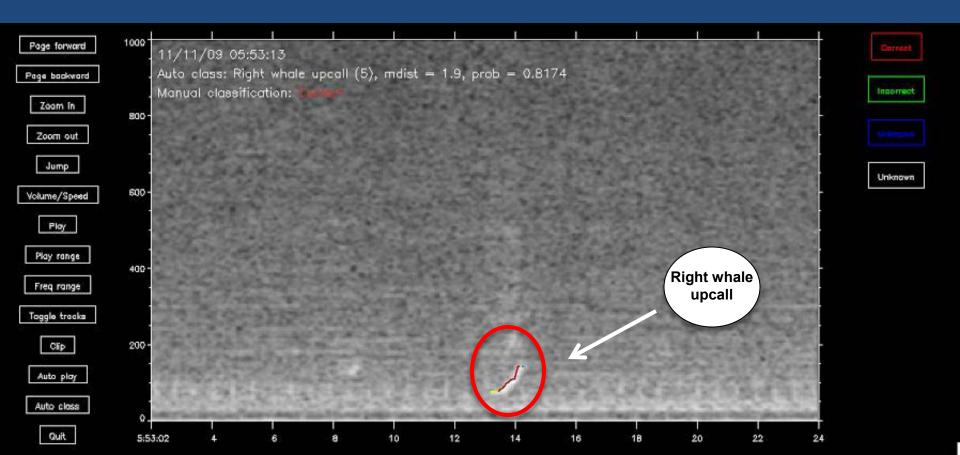
## LFDCS: Low-frequency detection and classification system

- Creates a spectrogram
- Detects sounds and pitch tracks
- Classifies pitch tracks based on call library

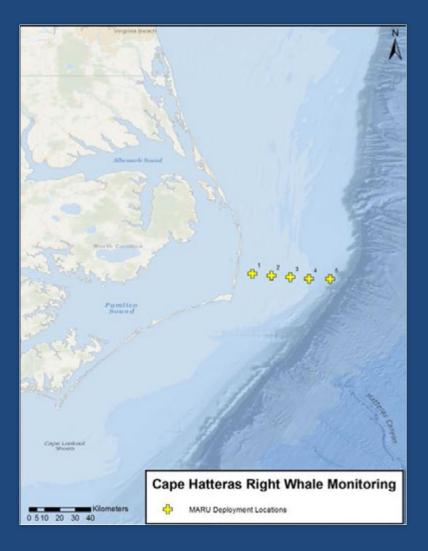


#### Project Methods:

- o Run LFDCS through all data
- Browse data for true detections
  - Daily presence = 3 true detections



# Passive acoustic monitoring for North Atlantic right whales off Cape Hatteras, North Carolina: 2013 – 2015



#### **MARU Deployments:**

October 2013 – June 2014

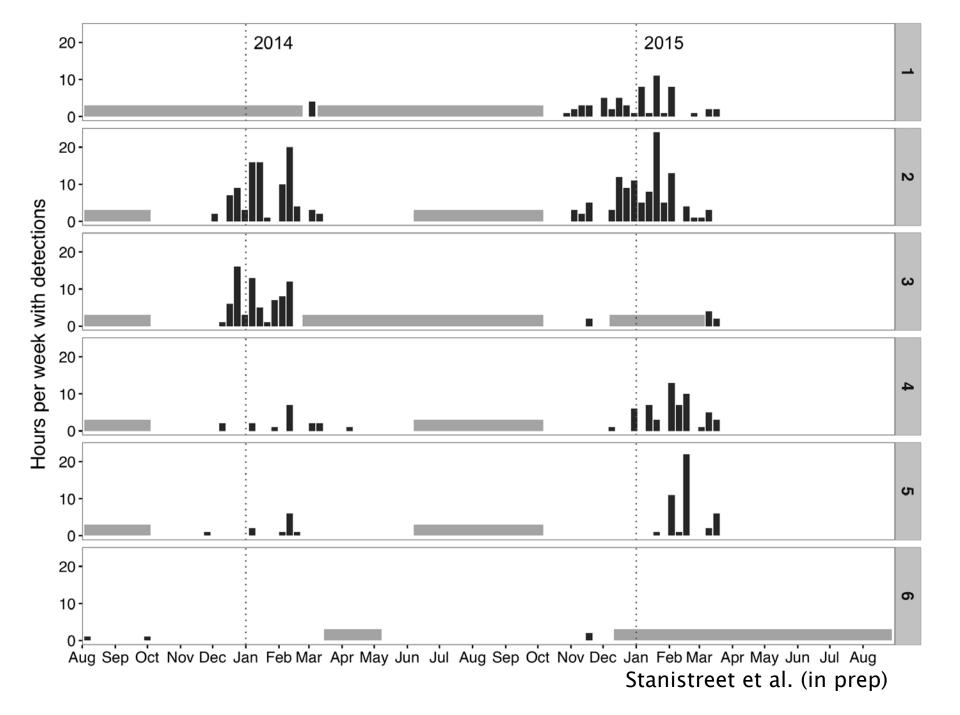
October 2014 – August 2015



Continuous recordings, 2 kHz sampling rate

560 days of monitoring, >55,000 total recording hours across all sites

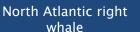
Stanistreet, J. E., Daly, M., Broadhead, T., Davis, G., Bell, J., Nowacek, D. P., Read, A. J., & Van Parijs, S.M. Seasonal occurrence of North Atlantic right whales off Cape Hatteras, North Carolina. (in prep)



#### PAM in the Northwest Atlantic

Archival analysis of all existing passive acoustic data







fin whale



sei whale



blue whale



humpback whale

- 2. Current data collection efforts
  - Consistent effort and data coverage for three years
  - Focus on all species: mysticetes & odontocetes



sperm whale

beaked whales

common dolphin

harbor porpoise

Risso's dolphin

Migratory Corridor Acoustic Deployments: 2015 – 2018 NOAA Northeast & Southeast Fisheries Science Centers, Duke & Cornell University, **Scripps Institution of Oceanography** NEFSC/SEFSC MARUS (2015-2018) NEFSC/SEFSC HARPs (2015-2017 Noise Reference Stations (2014 - Ongoing) GA **DUKE HARPs** 000000 100 200 400 Nautical Miles Kilometers 200 400 800 FL

#### Acknowledgements

- Dana Gerlach, Annamaria Izzi, Eric Matzen, Jenni Stanley, Chris Tremblay - NOAA/NEFSC
- Margaret Daly Cornell & Duke University





Funding & support from:

Fisheries Service







































