

Look Both Ways before Crossing the Channel: Humpback Whale Affinity for Shipping Channels off Virginia can be Lethal

Dan Engelhaupt¹, Jessica M. Aschettino¹, Amy Engelhaupt², Michael Richlen¹, Joel T. Bell³

Abstract

Humpback whales (Megaptera novaeangliae) frequent the waters in the Mid-Atlantic Ocean while migrating between feeding and breeding grounds. Previous studies suggest that some individuals, particularly juveniles and sub-adults, do not make the full migration to breeding grounds during winter months, but rather spend their time foraging in the Mid-Atlantic region. The waters at the mouth of the Chesapeake Bay are heavily utilized by both U.S. Navy and commercial vessels, providing opportunities for interactions between ships and humpback whales in high-use shipping channels. In 2015, the U.S. Navy initiated a multi-year satellite-monitored tagging study as a means to better understand how humpback whales utilize these waters, with a focus on the nearshore coastal region. From December 2015 to February 2017 a total of thirty-two Wildlife Computers LIMPET-configured SPOT6 location-only tags and three LIMPET-F depth recording FastLoc GPS tags were deployed on humpback whales near the mouth of the Chesapeake Bay. Tags transmitted for 2.7—43.8 days (mean=13.9). Whale locations were overlaid onto shipping channels and the nearby U.S. Navy training areas to determine their presence/absence and evaluate overlap. Results indicate that nearly all whales were located within or in close proximity to the shipping channels at some point during tag deployment. Approximately 25% (2,570/10,517) of all filtered locations occurred within shipping channels and nearly eight percent (808/10,517) of filtered locations were located within the U.S. Navy's nearby mine exercise area (W-50). In addition, 8.5% (9/106) of humpback whales catalogued during this study had evidence of propeller strikes, one of which was a deceased whale previously tagged prior to stranding, with locations within and near the shipping channels. Findings to date suggest that a substantial number of humpback whales frequent the high-traffic areas near the mouth of the Chesapeake Bay, an area where habitat preference may prove fatal.

Acknowledgements

Thanks to NAVFAC Atlantic for technical support, project management, and contractual support as well as U.S. Fleet Forces Command for funding this project under the U.S. Navy's Marine Species Monitoring Program. Thanks to observers from NAVFAC Atlantic and fieldwork team member Todd Pusser. Data obtained under NMFS Permit No. 16239 issued to Dan Engelhaupt.

Introduction

- Humpback whales of the West Indies distinct population segment (Bettridge et al. 2015) migrate from six northern feeding grounds in the Gulf of Maine, the Gulf of St. Lawrence, Newfoundland/Labrador, western Greenland, Iceland, and Norway to Caribbean Sea waters during the winter months (Katona and Beard 1990, Palsbøll et al. 1997).
- Some whales do not take part in this migration and use the Mid-Atlantic region to over-winter (Barco et al. 2002).
- Norfolk, Virginia, is home to the world's largest U.S. Navy base, and is also ranked the 6th busiest container port in the U.S (Figure 1).
- Above factors, combined with the presence of recreational and fishing vessels, result in a constant and often heavy flow of vessel traffic through the mouth of the Chesapeake Bay and adjacent areas.



Virginia (United States).

- The North Atlantic Right Whale (*Eubalaena glacialis*) (NARW) Seasonal Management Area (SMA) encompasses a section of the habitat surrounding the mouth of the Chesapeake Bay (Figure 2). The NARW SMA imposes a 10 knot speed restriction from November – April, however speed restrictions are not enforced outside of this area.
- Unusual Mortality Event (UME) declared in April 2017 for humpback whales along the Atlantic east coast from Maine through North Carolina; 10 of 20 whales examined had evidence of injuries sustained from vessel strikes.
- Understanding the occurrence and behavior of humpback whales in this region is important in mitigating potentially harmful impacts on the species. **Primary Objectives**:

- Collect baseline occurrence data (location, group size, behavior) of humpback whales (and other baleen whales opportunistically) in the nearshore waters of Virginia Beach.
- Obtain *identification photographs* of humpback whales for inclusion in local and regional catalogs.
- Collect biopsy samples of humpback whales for sex determination, mitochondrial control region sequencing and microsatellite genotyping of tissue samples, and stable isotope analysis to assess foraging related to prey consumption.
- Conduct satellite tagging to document seasonal humpback whale movement patterns in the nearshore waters off Virginia Beach, specifically whether the whales spend significant time in areas of high shipping traffic and/or areas of U.S. Navy training exercises.



Figure 3. Nearshore survey vessel. Photo © Brian Lockwood.



Figure 4. Wildlife Computers SPOT6 satellite tag deployed on humpback whale.

Methods

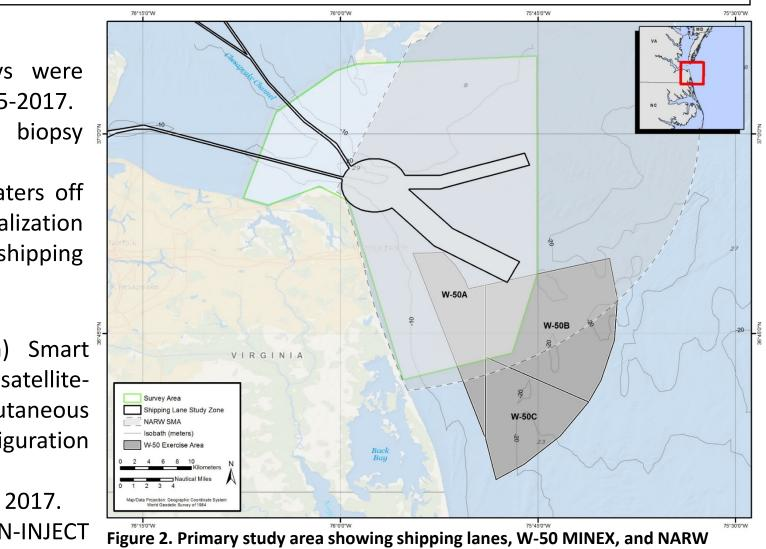
- Small vessel (8.2-meter [Figure 3]) surveys were completed during three field seasons from 2015-2017.
- Surveys focused on photo-identification, biopsy sampling, focal-follows, and satellite tagging.
- Survey area: Nearshore (less than 20 nm) waters off Virginia Beach, VA including the Mine Neutralization Exercise (MINEX) training range (W-50) and shipping channels (shown in Figure 2).

Satellite tagging:

- Wildlife Computers (Redmond, Washington) Smart Position and Temperature (SPOT6) Argos satellitelinked tags in the Low Impact Minimally Percutaneous External-electronics Transmitter (LIMPET) configuration (Andrews et al. 2008) (Figure 4) were utilized.
- LIMPET-F Fastloc[®] GPS tags were also tested in 2017.
- The tags were remotely deployed using a DAN-INJECT JM25 pneumatic projector (<u>www.dan-inject.com</u>)
- dorsal fin or just below the dorsal fin.
- number of transmissions.
- tools provided within Movebank (www.movebank.org)

1-HDR Inc.

2-Amy Engelhaupt Consulting



SMA.

• Two 6.8-centimeter surgical-grade titanium darts with six backwards-facing petals were used to attach tags to the

• Given the existing information on attachment durations of LIMPET tags on humpback whales, maximum tag attachment duration was expected to be less than 30 days; therefore, tags were programmed to maximize the number of transmissions and locations received during attachment rather than to extend battery life.

• Based on satellite availability in the area, tags were programmed to transmit for 22 hours per day with an unlimited

• Locations of tagged individuals were approximated by the Argos system using the Kalman filtering location algorithm (Argos Users Manual[©] 2007-2015 CLS), and unrealistic locations (i.e., those on land) were manually removed using

3-Naval Facilities Engineering Command, Atlantic

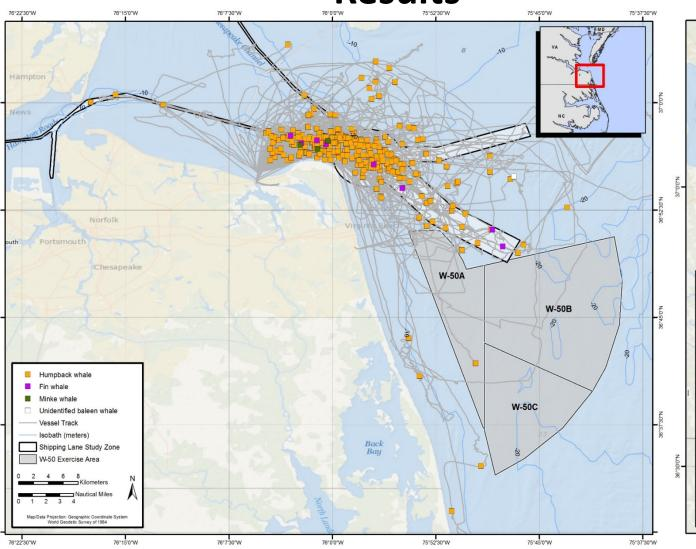
- 72 nearshore surveys completed between January 2015 and March 2017 (Figure 5).
- 322 baleen whales sighted (Figure 5):
- 310 humpback whales (107 unique individuals) • 8 fin whales (6 unique individuals)
- 3 minke whales (2 unique individuals)
- 1 unidentified large whale • 35 satellite tags deployed on humpback whales:
- 32 SPOT6 and 3 LIMPET-F (Figures 6-8) • 53 biopsy samples collected (33 from tagged whales); genetics analyzed on 29 (14 $\stackrel{\frown}{}$ /15 $\stackrel{\frown}{}$)
- 71% (76/107) of humpback whales estimated to
- be juveniles. • Photo-ID results indicate humpback whales spend
- an average of 33 days in the area.

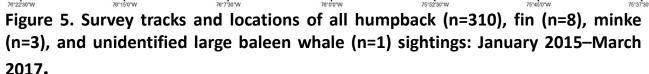
Table 1. Summary of results from satellite tag data, including number of days tag transmitted, number of locations post-filtering, percent of locations in shipping lanes, percent of locations in W-50, and distance from initial tag location (max and mean).

Animal ID	Day Transmitted	Number of Locations Post- Filtering	Within Shipping Lane (%)	Within W-50 (%)	Max Distance from Initial Location (km)	Mean Distance from Initial Location (km)
157915	10.4	163	25.8	9.2	82.6	22.7
157916	13.2	212	12.3	0.0	41.7	11.7
157917	11.3	149	14.8	0.0	506.2	104.3
157918	5.1	76	5.3	0.0	20.7	8.5
157919	11.1	163	29.4	0.0	12.7	5.1
157920	16.5	210	9.0	4.3	241.5	81.1
157921	21.3	231	45.0	4.3	343.6	40.0
157922	3.0	10	60.0	0.0	114.8	33.7
157923	20.6	305	32.5	3.9	189.1	22.0
158674	12.9	163	0.0	0.0	83.3	54.6
158675	3.5	78	9.0	9.0	158.0	62.0
158676	2.7	62	6.5	30.6	31.9	14.9
158677	6.7	163	12.3	4.3	211.8	55.5
158678	6.0	144	4.9	9.0	136.4	34.3
158679	8.4	211	11.4	4.7	204.8	70.8
158680	8.4	215	6.0	6.5	120.0	50.8
158681*	9.3	253	45.5	9.1	20.0	8.2
158682	8.3	206	27.2	4.9	28.8	11.6
158683	12.8	292	31.8	1.0	20.7	9.3
163792	20.6	127	0.0	0.0	26.1	4.6
166671	19.6	498	35.5	13.9	49.3	13.0
166672	7.2	160	35.6	1.9	23.8	8.3
166673	38.7	724	18.6	17.5	94.2	25.7
166674	18.9	319	15.0	23.5	157.7	41.3
166675	10.0	84	27.4	0.0	52.9	19.7
166676	9.2	254	33.9	5.1	103.8	19.1
166677	11.5	265	6.0	54.0	110.6	41.4
166678	18.4	487	51.5	11.3	40.4	13.3
166679	17.2	471	51.4	0.6	26.0	7.8
166680	24.6	705	1.3	1.0	178.8	96.5
166681	11.5	303	46.9	3.6	52.6	8.3
166682	21.8	547	48.4	14.8	40.9	11.7
166683	19.1	512	42.2	10.2	38.5	8.9
166684	10.6	100	0.0	0.0	76.1	28.6
166685	43.8	862	8.2	1.5	237.9	127.8
168231	26.6	217	0.0	0.0	905.3	288.9
168232	10.8	93	0.0	0.0	111.3	34.5
168686	8.2	184	9.8	0.0	66.0	27.3
168687	10.9	200	26.0	1.0	40.3	11.0
168688	5.1	99	53.5	2.0	23.6	13.1
Mean	13.9	262.9	22.5	6.6	125.6	38.8
	ry failed premat			0.0	12010	3010

Andrews, R.D., R.L. Pitman and L.T. Balance. 2008. Satellite tracking reveals distinct movement patterns for Type B and Type C killer whales in the southern Ross Sea, Antarctica. Polar Biology, 31(12), 1461–1468. DOI 10.1007/s00300-008-0487-Barco, S.G., W.A. McLellan, J.M. Allen, R.A. Asmutis-Silvia, R. Mallon-Day, E.M. Meagher, D.A. Pabst, J. Robbins, R.E. Seton, W.M. Swingle, M.T. Weinrich and P.J. Clapham. 2002. Population identity of humpback whales (*Megaptera novaeangliae*) in the water of the US mid-Atlantic states. Journal of Cetacean Research and Management 4:135–141. Bettridge, S., C.S. Baker, J. Barlow, P.J. Clapham, M. Ford, D. Gouveia, D. Mattila, R.M. Pace III, P.E. Rosel, G.K. Silber and P.R. Wade. 2015. Status Review of the Humpback Whale (Megaptera novaeangliae) Under the Endangered Species Act. NOAA Technical Memorandum NMFS-SWFSC-540. National Marine Fisheries Service, La Jolla, California. 263 pp. Katona, S.K. and J.A. Beard. 1990. Population size, migrations, and feeding aggregations of the humpback whale (Megaptera novaeangliae) in the western North Atlantic Ocean. Reports of the International Whaling Commission, Special Issue 12, 295-306. Palsbøll, P.J., J. Allen, M. Berube, P. Clapham, T. Feddersen, P. Hammond, R. Hudson, H. Jorgensen, S. Katona, A.H. Larsen, F. Larsen, J. Lien, D. Mattila, J. Sigurjonsson, R. Sears, T. Smith, R. Sponer, P. Stevick and N. Oien. 1997. Genetic tagging of

humpback whales. Nature, 388, 767–769.





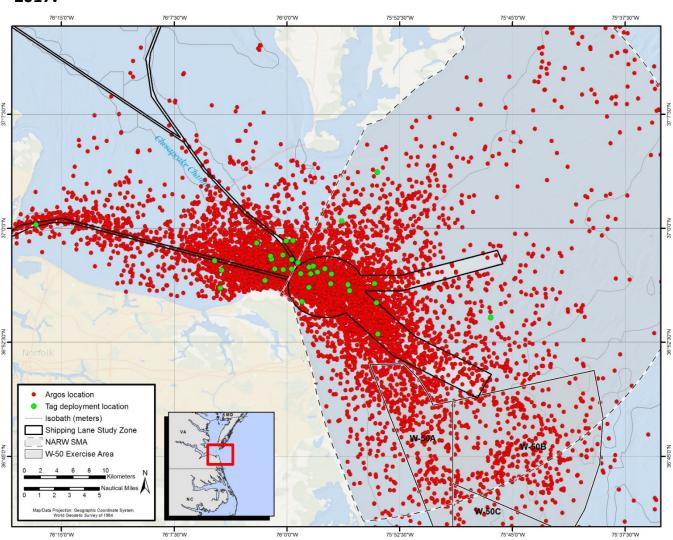



Figure 7. Tag deployment locations (green dots) and all filtered Argos locations (red dots) of humpback whales, showing high concentration in and around the shipping channels – 2,570 of 10,517 (24.4%) of all filtered tag locations were inside shipping channels.

- Satellite tags transmitted 2.7-43.8 days (mean=13.9 days) (**Table 1**).
- Area near mouth of Chesapeake Bay was heavily utilized; 24.4% of all filtered tag locations were inside shipping channels and 7.7% were within the W-50 MINEX range (Figure 7).
- Nine (9/106 = 8.5%) humpbacks in HDR catalog have propeller scars or apparent vessel-related injuries.
- During 2015/2016 field season four whales were encountered with fresh injuries likely from vessel strikes (Figure 9).
- During 2016/2017 field season three whales died of vessel related injuries over an 8-day period; at least one whale had a serious propeller wound (Figure 10).
- 87% of all dives recorded from LIMPET-F tags were in less than 15 meters and 78% of dives were 2 minutes or less.



Argos location

Kilomete

2/20/2017

Villoughby Bank 7:04:13 PM

Virginia Beach waters.



Figure 10. Dead humpback whale that washed ashore on Virginia Beach with large propeller wound, February 2017.

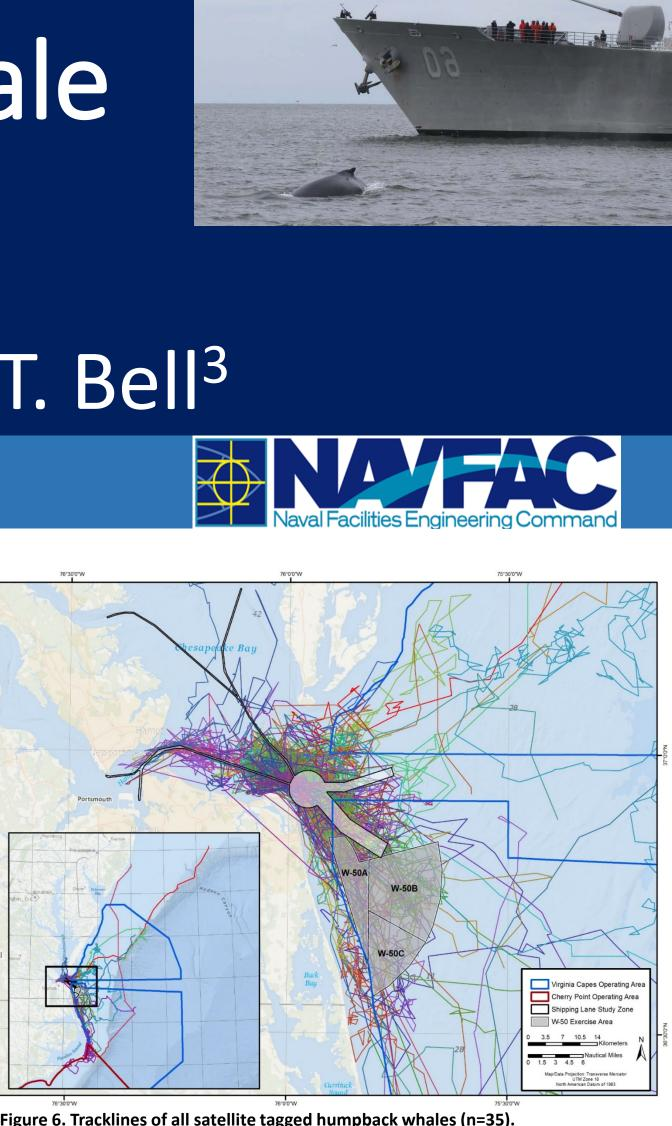
Conclusions

• Humpbacks, as well as fin and minke whales, utilize the waters within and adjacent to the mouth of the Chesapeake Bay from November through March. • Satellite tag results confirm movements within nearshore U.S. Navy training ranges and bay waters west of the Chesapeake Bay Bridge Tunnel. • Habitat preference, likely influenced by prey aggregations, directly overlaps with high-traffic shipping lanes and can have fatal consequences. • Speed restrictions established under the NARW SMA do not protect all areas heavily utilized by humpback and other whales. • UME declared in April 2017 for Mid-Atlantic humpback whales from Maine to North Carolina demonstrates the need for continued research. • Future analyses will 1) incorporate switching state space model techniques and 2) overlap Automatic Identification System data with Fastloc[©] tracks.

Literature Cited

Corresponding Author: Daniel.Engelhaupt@hdrinc.com

Results



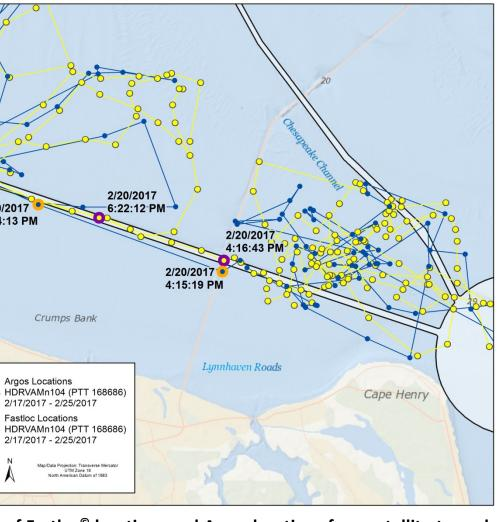


Figure 8. Comparison of Fastloc[©] locations and Argos locations for a satellite-tagged whale in and around shipping lanes at the mouth of the Chesapeake Bay.



