Submitted to:

Naval Facilities Engineering Command Atlantic under Contract No. N62470-15-D-8006, Task Orders 05, 29, and 48, issued to HDR, Inc.





Prepared by

Erin Cummings, Ryan McAlarney, William McLellan, and D. Ann Pabst

Department of Biology and Marine Biology University of North Carolina Wilmington 601 S. College Road Wilmington, NC 28403

Submitted by:



Aerial Surveys for Protected

Marine Species in the

Jacksonville OPAREA: 2017

Annual Progress Report



April 2018

Suggested Citation:

Cummings E., R. McAlarney, W. McLellan, and D.A. Pabst. 2018. *Aerial Surveys for Protected Marine Species in the Jacksonville OPAREA: 2017 Annual Progress Report.*. Prepared for U.S. Fleet Forces Command. Submitted to Naval Facilities Engineering Command Atlantic, Norfolk, Virginia, under Contract No. N62470-15-D-8006 Task Orders 05, 29 and 48, issued to HDR, Inc., Virginia Beach, Virginia. April 2018.

Cover Photo Credit:

Kogiid whale (*Kogia* sp.). Photograph collected by the University of North Carolina Wilmington under National Oceanic and Atmospheric Administration Scientific Permit #16473.

Table of Contents

Ac	rony	ms a	nd Abbreviations	v
1.	Int	rodu	ction	1
2.	Su	ımma	ry of Jacksonville Aerial Surveys	1
3.	Me	ethod	s	2
	3.1	SUF	RVEY DESIGN AND LOGISTICS	2
4.	Re	sults		5
	4.1	MAI	RINE MAMMAL SIGHTINGS	10
	4.2	Doı	PHINS	13
	4.2	2.1	Bottlenose Dolphin (<i>Tursiops truncatus</i>)	13
	4.2	2.2	Atlantic Spotted Dolphin (Stenella frontalis)	15
	4.2	2.3	Rough-toothed Dolphin (Steno bredanensis)	17
	4.2	2.4	Risso's Dolphin (<i>Grampus griseus</i>)	19
	4.2	2.5	Pantropical Spotted Dolphin (Stenella attenuata)	21
	4.3	Wн	ALES	23
	4.3	3.1	Short-finned Pilot Whale (Globicephala macrorhynchus)	23
	4.3	3.2	Minke Whale (Balaenoptera acutorostrata)	25
	4.3	3.3	Kogiid Whale (Kogia sp.)	27
	4.3	3.4	Sperm Whale (Physeter macrocephalus)	29
	4.4	SEA	TURTLES	31
	4.4	1.1	Loggerhead Sea Turtle (Caretta caretta)	33
	4.4	1.2	Leatherback Sea Turtle (Dermochelys coriacea)	36
	4.5	Fisi	+	38
	4.5	5.1	Pelagic Bony Fishes (Osteichthyes)	38
	4.5	5.2	Cartilaginous Fishes (Chondrichthyes)	38
	4.6	VES	SSEL SIGHTINGS	40
	4.6	5.1	Commercial Vessels	40
	4.6	6.2	Military	42
	4.6	5.3	Other Vessels	44
5.	Ac	know	/ledgements	46
6	1 :4	orotu	ura Citad	46

Appendices

- A Aerial Survey Data Sheet
- **B** Event Codes and Species List
- **C** Notes on Sighting Summary Sheets
- **D** Sighting Summary Sheets

Figures

Figure 1. Jacksonville survey area and aerial tracklines for 2017	4
Figure 2a. Total distance surveyed per BSS category during aerial surveys in the Jacksonville survey area in 2017	6
Figure 2b. Effort by BSS for each day during aerial surveys in the Jacksonville survey area in 2017.	6
Figure 2c. Distance-weighted average BSS of quarterly effort during aerial surveys in the Jacksonville survey area in 2017	7
Figure 3a. Number of cetacean sightings per BSS category during aerial surveys in the Jacksonville survey area in 2017	7
Figure 3b. Cetacean sightings per 1,000 km flown by BSS category during aerial surveys in the Jacksonville survey area in 2017	8
Figure 3c. Cetacean sightings per 1,000 km surveyed and the average BSS per month during aerial surveys in the Jacksonville survey area in 2017	8
Figure 4a. Sighting distances by BSS category for 45 of 46 on-effort cetacean sightings during aerial surveys in the Jacksonville survey area in 2017	9
Figure 4b. Average sighting distances by BSS for 45 of 46 on-effort cetacean sightings during aerial surveys in the Jacksonville survey area in 2017. Error bars denote standard deviation for each category	9
Figure 5. All cetacean sightings during aerial surveys conducted in the Jacksonville survey area in 2017.	12
Figure 6. Bottlenose dolphin (<i>Tursiops truncatus</i>) sightings; symbol size indicates group size. White outline denotes off-effort sighting.	14
Figure 7. Atlantic spotted dolphin (<i>Stenella frontalis</i>) sightings; symbol size indicates group size. White outline denotes off-effort sighting.	16
Figure 8. Rough-toothed dolphin (Steno bredanensis) sighting	18
Figure 9. Risso's dolphin (<i>Grampus griseus</i>) sighting	20
Figure 10. Pantropical spotted dolphin (Stenella attenuata) sighting.	22
Figure 11. Short-finned pilot whale (<i>Globicephala macrorhynchus</i>) sightings. White outline denotes off-effort sighting	24
Figure 12. Minke whale (Balaenoptera acutorostrata) sightings.	26
Figure 13. Kogiid whale (Kogia spp.) sighting.	28

Figure 14. Sperm whale (Physeter macrocephalus) sighting	30		
Figure 15a. Number of sea turtle sightings by Beaufort sea state category in the			
Jacksonville survey area in 2017	31		
Figure 15b. Sea turtle sightings per 1,000 km flown by BSS category in the Jacksonville survey area in 2017	32		
Figure 15c. Sea turtle sightings per 1,000 km surveyed and the distance-weighted average BSS per month in the Jacksonville survey area in 2017	32		
Figure 16. Loggerhead sea turtle (Caretta caretta) sightings	35		
Figure 17. Leatherback sea turtle (Dermochelys coriacea) sightings	37		
Figure 18. Pelagic fish sightings	39		
Figure 19. Commercial vessel sightings	41		
Figure 20. Military vessel sightings	43		
Jacksonville survey area in 2017			
Tables			
Table 1. Coordinates for trackline end points for the Jacksonville survey area	3		
survey area from in December 2017. Tracklines are listed in the order in which they	5		
Table 3. Total numbers of sightings and individuals for each species during quarterly flights			
	15		
	17		
	19		
	21		
	23		
Table 10. Minke whale (<i>Balaenoptera acutorostrata</i>) sightings in the Jacksonville survey area in 2017	25		
Table 11. Kogiid whale (Kogia sp.) sightings in the Jacksonville survey area in 2017	27		
Table 12. Sperm whale (<i>Physeter macrocephalus</i>) sightings in the Jacksonville survey area in 2017.	29		
	_		

Table 13. Loggerhead sea turtle (<i>Caretta caretta</i>) sightings in the Jacksonville survey area in 2017	33
Table 14. Leatherback sea turtle (<i>Dermochelys coriacea</i>) sightings in the Jacksonville survey area in 2017	36
Table 15. Ocean sunfish (Mola mola) sightings in the Jacksonville survey area in 2017	38
Table 16. Cartilaginous fish sightings in the Jacksonville survey area in 2017	38
Table 17. Commercial vessel sightings in the Jacksonville survey area in 2017	40
Table 18. Military vessel sightings in the Jacksonville survey area in 2017.	42
Table 19. Other vessel sightings in the Jacksonville survey area in 2017	44

Acronyms and Abbreviations

BSS Beaufort sea state

EWS Early Warning System

km kilometer(s)

m meter(s)

U.S. United States

USWTR Undersea Warfare Training Range

DoN Aerial Surveys for Protected Marine Species in the Jacksonville OPAREA: 2017 Annual Progress Report.	
This page intentionally left blank.	

1. Introduction

This report represents one facet of a collaborative multi-institutional monitoring project intended to provide information on the species composition, population identity, density and baseline behavior of marine mammals and sea turtles present in United States (U.S.) Navy range complexes along the U.S. Atlantic Coast. The program began in 2007, with baseline aerial and vessel surveys, as well as a passive acoustic monitoring component in Onslow Bay, North Carolina, and has since expanded to include study sites offshore of Jacksonville, Florida; Cape Hatteras, North Carolina; and Norfolk, Virginia. In Onslow Bay, four years of monitoring yielded a comprehensive picture of the density, distribution and abundance of marine mammals and sea turtles and provided new insights into residency patterns among pelagic delphinid cetaceans in this region (Read et al. 2014). Nearly nine years of monitoring in Jacksonville has provided similar novel information on the density and distribution of marine mammals and sea turtles in this area. In Cape Hatteras, over six years of dedicated survey effort has provided preliminary information on the complex distribution patterns and high species diversity of the marine mammals and sea turtles within this exceptionally productive site. In 2015, to serve the operational needs of the Atlantic Fleet Training and Testing program, survey effort was extended north into Virginia, creating the Norfolk Canyon survey area. Three years of surveys at this site have provided preliminary information on the distribution and diversity of cetaceans and sea turtles. The current report builds on this past body of work and describes aerial survey monitoring activities that occurred in the Jacksonville (JAX) OPAREA in 2017.

2. Summary of Jacksonville Aerial Surveys

This document is an annual progress report to the U.S. Navy on aerial surveys conducted in the offshore waters of Jacksonville, Florida, from January through December 2017. Survey effort was conducted on a quarterly basis to continue baseline monitoring of species occurrence and distribution patterns established during the previous 9 years. Two consecutive survey days were planned seasonally with flights covering the primary Undersea Warfare Training Range (USWTR) survey area as well as offshore trackline extensions.

A total of 72 tracklines (36 primary USWTR tracklines and 36 offshore extensions) covering 4656.35 kilometers (km) was completed during 2017.

A total of 46 on-effort sightings of 679 individual cetaceans was recorded while on-effort within the study area. The sightings were comprised of nine cetacean species including the bottlenose dolphin (*Tursiops truncatus*; 17 sightings, n=212), Atlantic spotted dolphin (*Stenella frontalis*; 14 sightings, n=336), rough-toothed dolphin (*Steno bredanensis*; 1 sighting, n=36), Risso's dolphin (*Grampus griseus*; 1 sighting, n=19), pantropical spotted dolphin (*Stenella attenuata*; 1 sighting, n=2), short-finned pilot whale (*Globicephala macrorhynchus*; 6 sightings, n=44), minke whale (*Balaenoptera acutorostrata*; 2 sightings, n=3), pygmy or dwarf sperm whale (*Kogia* sp.; one sighting, n=2), and sperm whale (*Physeter macrocephalus*; a single individual). During two sightings (totaling 24 individuals), dolphin species identity could not be established with certainty (i.e., "unidentified delphinids"). Three off-effort sightings were recorded. These included one sighting of short-finned pilot whales (n=3), one sighting of bottlenose dolphins (n=18), and one

sighting of Atlantic spotted dolphins (*n*=15). These three off-effort sightings are included in species sighting maps and tables but are excluded from all other calculations.

A total of 97 sea turtles observations was recorded during the study period. Of these individual sea turtle sightings, 93 were identified as loggerheads (*Caretta caretta*), and four as leatherbacks (*Dermochelys coriacea*). Sea turtles were detected during every day of survey effort.

As has been demonstrated in earlier reports and in other aerial survey studies, sightings decrease dramatically as the Beaufort sea state (BSS) increases (e.g., Gómez de Segura et al. 2006, DeMaster et al. 2001, McAlarney et al. 2014). Effort-corrected cetacean and sea turtle sightings were higher in BSS of 1 and 2 than in BSS>3 during this survey period.

In addition to cetaceans and sea turtles, other pelagic marine vertebrates including ocean sunfish (*Mola mola*) and multiple species of sharks and rays were also observed. Military, commercial, and recreational vessel traffic was also encountered within the survey area.

3. Methods

3.1 Survey Design and Logistics

The University of North Carolina Wilmington provided experienced aerial observers and contracted Orion Aviation (Siler City, North Carolina) to provide appropriate airplanes and certified pilots. Surveys were conducted using National Oceanic and Atmospheric Administration—Southeast Regional Minimum Aircraft and Crew Provisions Guidelines (2013), which require that aircraft are Code of Federal Regulations § 135 certified and that pilots have demonstrated experience working below 305 meters (m) in support of biological observational studies. Surveys were flown in a Cessna 337 Skymaster, at 305 m altitude and 185 km/hour speed, with one pilot, one co-pilot, and two observers. Each observer wore a Nomex® fire-retardant suit, a Switlik® inflatable life jacket, a personal emergency position-indicating radio beacon, and additional safety equipment. An inflatable life raft, plane emergency position-indicating radio beacon, and satellite telephone were also onboard at all times.

The Jacksonville survey area consists of ten 86-km tracklines spaced 7.4 km apart covering 5,727 square kilometers. As discussed at the 2015 Marine Species Monitoring Program Atlantic Technical Review Meeting (30–31 March 2015, Virginia Beach, Virginia), there was interest in better understanding the habitat usage of pelagic cetaceans found beyond the eastern portion of the Jacksonville survey area. Thus, the original tracklines were extended by approximately 44km to the east in 2015, covering an additional 2,903 square kilometers (**Table 1, Figure 1**). Effort conducted on these additional tracklines is included in our analyses. These tracklines are labeled "1–10 Off" in the sighting tables and are also added to the species sightings maps. Equal survey effort was completed quarterly for both the original and extended tracklines.

This survey area is located offshore of the primary calving grounds for the endangered North Atlantic right whale (*Eubalaena glacialis*), off the coast of the southeastern United States (reviewed in Waring et al. 2015, but see Foley et al. 2011). Aerial Early Warning System (EWS) surveys have been conducted in northern Florida and southern Georgia for two decades to warn

Table 1. Coordinates for trackline end points for the Jacksonville survey area.

Transect Line	Western	Waypoint	Eastern \	Waypoint	Offshore Eastern Waypoint			
Line	Latitude (N)	Longitude (W)	Latitude (N)	Longitude (W)	Latitude (N)	Longitude (W)		
1	29.965011	80.700000	29.965011	79.801416	29.965011	79.348467		
2	30.031263	80.700000	30.031263	79.801416	30.031264	79.348467		
3	30.099694	80.700000	30.099694	79.801416	30.099694	79.348467		
4	30.165763	80.700000	30.165763	79.801416	30.165764	79.348467		
5	30.232227	80.700000	30.232227	79.801416	30.232228	79.348467		
6	30.299477	80.700000	30.299477	79.801416	30.299477	79.348467		
7	30.365152	80.700000	30.365152	79.801416	30.365153	79.348467		
8	30.432797	80.700000	30.432797	79.801416	30.432797	79.348467		
9	30.198866	80.700000	30.198866	79.801416	30.498867	79.348467		
10	30.566233	80.700000	30.566233	79.801416	30.566233	79.348467		

mariners in real time about the presence of right whales in the region. These surveys are conducted on a daily basis, weather permitting, from December through March. Aerial survey effort in the Jacksonville survey area provided additional coverage, both of the surrounding geographic region and during the months preceding and following the EWS surveys. In past years, this effort resulted in a number of additional right whale sightings. However, 2017 proved to be an atypical year for North Atlantic right whales, with few animals appearing in their normal nearshore calving habitat. There were no right whales encountered during quarterly surveys or transits to and from the site.

Safety and communication protocols for transiting through the EWS areas were established in January 2009 when JAX offshore survey effort began. The survey team reviewed protocols with researchers from the Florida Fish and Wildlife Conservation Commissionm prior to the start of EWS surveys. The protocols outlined coordination between survey team leaders on the morning of a survey, plane-to-plane communication at the start of an aerial survey, and the maintenance of a 1,000 m altitude for the offshore survey plane while transiting through the EWS area between December and March. The protocols also established the 9.3 km "buffer zone" between the western margin of the JAX survey area and the eastern margin of the EWS surveys (Figure 1).

All aerial surveys were based out of the local Fixed-base Operator in Fernandina Beach, Florida. Prior to an aerial survey, pilots with Orion Aviation would contact SeaLord at Fleet Area Control and Surveillance Facility, Jacksonville to get event codes for passage out of and into U.S. territorial waters.

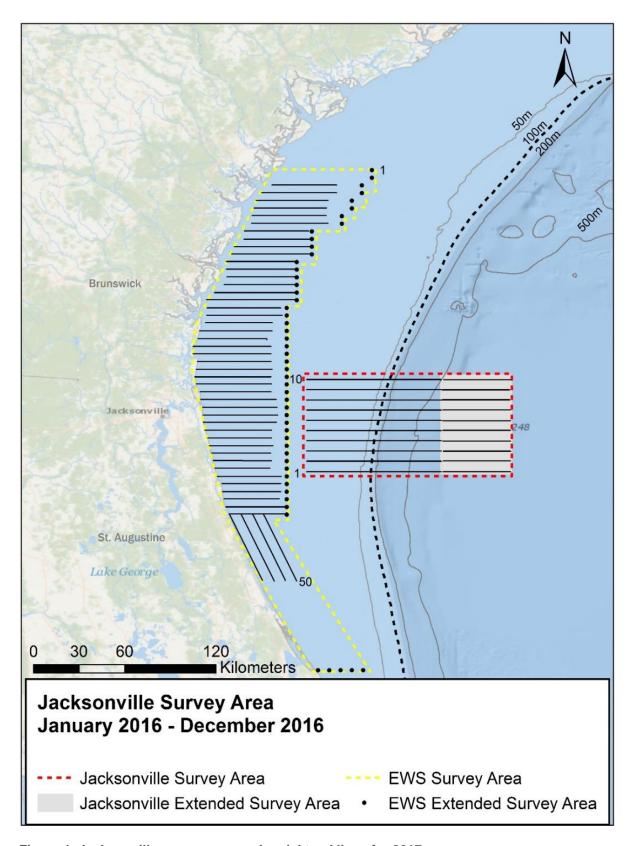


Figure 1. Jacksonville survey area and aerial tracklines for 2017.

4. Results

A total of 72 tracklines (36 within the original survey box and 36 extending into the offshore area) representing 4,656km was surveyed during quarterly effort conducted in 2017 (**Table 2**).

Table 2. Tracklines, km flown, and Hobbs hours during aerial surveys of the Jacksonville survey area from in December 2017. Tracklines are listed in the order in which they were flown.

Date	Tracklines Flown AM	Tracklines Flown PM	Total km Flown	Hobbs Hours
1-Feb-2017	1 to 10 off	7 to 10	777.00	7.5
2-Feb-2017	1 to 6	N/A	515.30	4.5
9-May-2017	1 to 10 off	7 to 10	788.20	7.5
10-May-2017	1 to 6	N/A	516.70	4.0
11-Jul-2017	1 to 8 off	9 and 10 off, 7 to 10	771.45	7.7
12-Jul-2017	1 to 6	N/A	515.15	4.2
8-Nov-2017	10 to 8, 10 to 8 off	1 and 2, 1 and 2 off	772.55	6.8
7 Days	72 trac	klines	4656.35	42.2

An average BSS value was calculated for each survey month to compare conditions across time, weighted by the distance flown at each BSS. Survey effort was terminated when BSS values persisted above 5. Survey conditions ranged from BSS 1 to 4, with the majority of the surveys flown in BSS 2 (52 percent) (**Figures 2a–c**). Cetacean sighting rates dropped off dramatically at BSS greater than 2 (**Figures 3a–c**).

The mean sighting distance for all cetacean sightings was 0.84 km, with 80 percent of sightings occurring within 1.2 km of the trackline (**Figure 4a**). The mean sighting distances for BSS 1 and 2 were very similar (0.84 and 0.88km respectively); this distance dropped to 0.69 km as BSS rose (**Figure 4b**). Average sighting distances were calculated after removing a single outlier (2.18 km from trackline), which was in excess of three standard deviations from the mean.

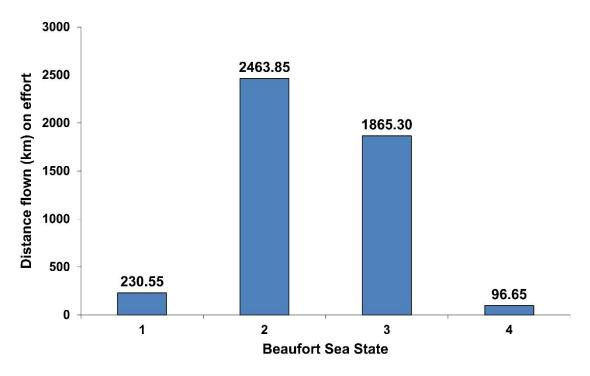


Figure 2a. Total distance surveyed per BSS category during aerial surveys in the Jacksonville survey area in 2017.

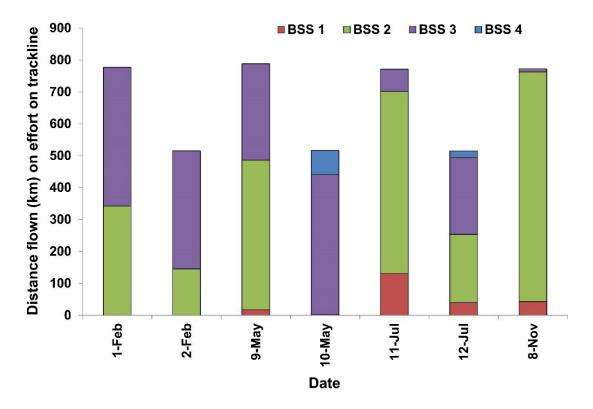


Figure 2b. Effort by BSS for each day during aerial surveys in the Jacksonville survey area in 2017.

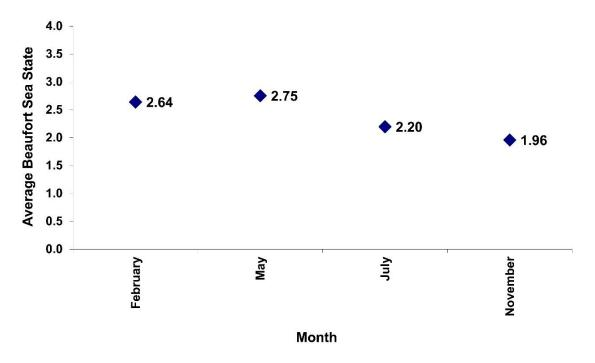


Figure 2c. Distance-weighted average BSS of quarterly effort during aerial surveys in the Jacksonville survey area in 2017.

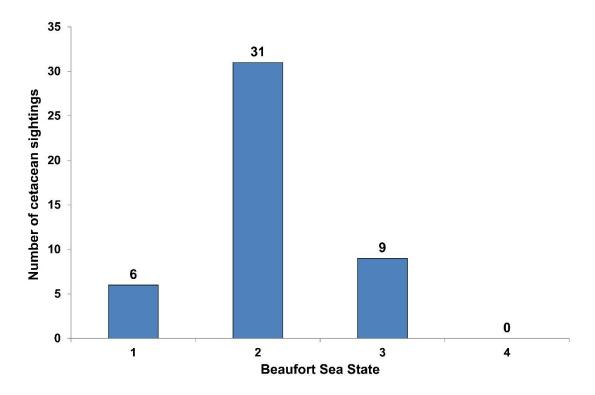


Figure 3a. Number of cetacean sightings per BSS category during aerial surveys in the Jacksonville survey area in 2017.

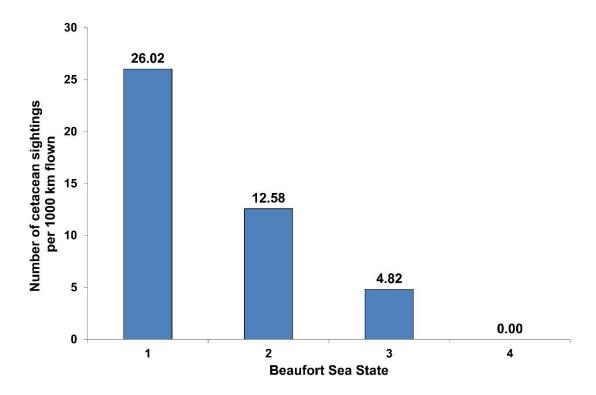


Figure 3b. Cetacean sightings per 1,000 km flown by BSS category during aerial surveys in the Jacksonville survey area in 2017.

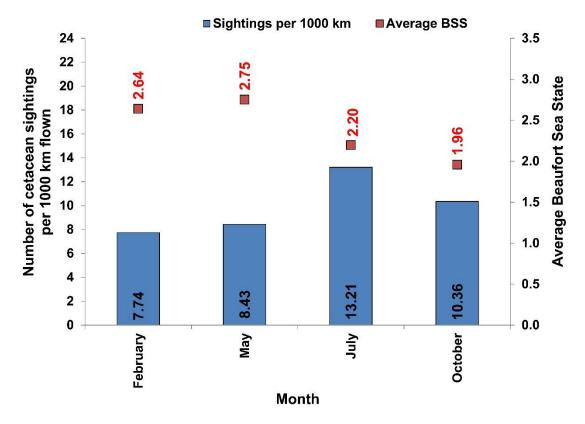


Figure 3c. Cetacean sightings per 1,000 km surveyed and the average BSS per month during aerial surveys in the Jacksonville survey area in 2017.

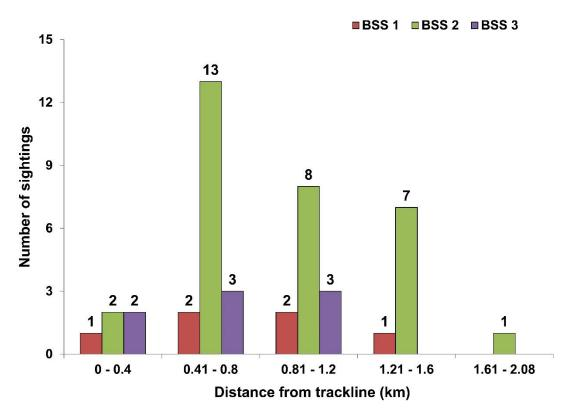


Figure 4a. Sighting distances by BSS category for 45 of 46 on-effort cetacean sightings during aerial surveys in the Jacksonville survey area in 2017.

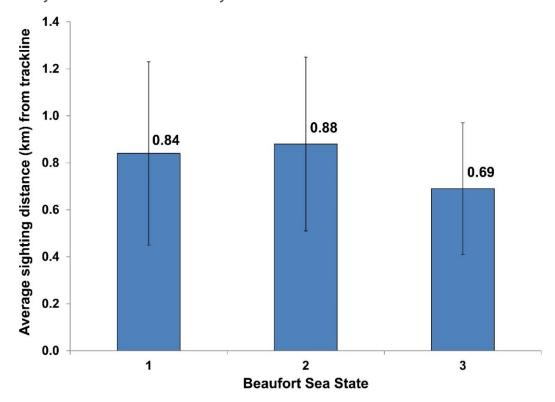


Figure 4b. Average sighting distances by BSS for 45 of 46 on-effort cetacean sightings during aerial surveys in the Jacksonville survey area in 2017. Error bars denote standard deviation for each category.

4.1 Marine Mammal Sightings

A total of 46 sightings of 679 individual cetaceans, representing nine species, was recorded while on-effort during the reporting period (**Table 3**, **Figure 5**). There were also three off-effort sightings—one each for bottlenose dolphins, Atlantic spotted dolphins, and short-finned pilot whales. Information on data sheets, event codes, sighting summary sheets, and details of each sighting are provided in **Appendices A through D**.

Table 3. Total numbers of sightings and individuals for each species during quarterly flights for the Jacksonville survey area in 2017.

							2	017							
		Jan	Feb	Mar	Apr	May	Jun	Jul	Aug	Sep	Oct	Nov	Dec	Total	
Tursiops truncatus	Sightings	-	3	-	-	3	-	9	-	-	-	2	-	17	
	# of individuals	-	16	-	-	40	-	96	-	-	-	60	-	212	
Stenella frontalis	Sightings	-	4	-	-	2	-	3	-	-	-	5	-	14	
	# of individuals	-	161	-	-	55	-	49	-	-	-	71	-	336	
Steno bredanensis	Sightings	-		-	-		-	1	-	-	-		-	1	
	# of individuals	-		-	-		-	36	-	-	-		-	36	
Grampus griseus	Sightings	-		-	-		-	1	-	-	-		-	1	
	# of individuals	-		-	-		-	19	-	-	-		-	19	
Stenella attenuata	Sightings	-		-	-		-	1	-	-	-		-	1	
	# of sightings	-		-	-		-	2	-	-	-		-	2	
Globicephala macrorhynchus	Sightings	-		-	-	5	-	1	-	-	-		-	6	
	# of individuals	-		-	-	27	-	17	-	-	-		-	44	
Balaenoptera acutorostrata	Sightings	-	2	-	-		-		-	-	-		-	2	
	# of individuals	-	3	-	-		-		-	-	-		-	3	
Kogia sp.	Sightings	-		-	-		-	1	-	-	-		-	1	
	# of individuals	-		-	-		-	2	-	-	-		-	2	
Physeter macrocephalus	Sightings	-		-	-	1	-		-	-	-		-	1	
	# of individuals	-		-	-	1	-		-	-	-		-	1	
Unidentified delphinid	Sightings	-	1	-	-		-		-	-	-	1	-	2	
	# of individuals	-	18	-	-		-		-	-	-	6	-	24	
	Total sightings		10			14		17				8		46	
	Total individuals		198			159		221				137		679	
Caratta aaratta	Oi alatin an		4.4			40		0.4				4.4		7.4	
Caretta caretta	Sightings	-	14	-	-	12	-	34	-	-	-	14	-	74	
	# of individuals	-	17	-	-	12	-	48	-	-	-	16	-	93	
Dermochelys coriacea	Sightings	-	1	-	-	1	-		-	-	-	2	-	4	
	# of individuals	-	1	-	-	1	-		-	-	-	2	-	4	
	Total sightings		15			13		34				16		78	
	Total individuals		18			13		48				18		97	

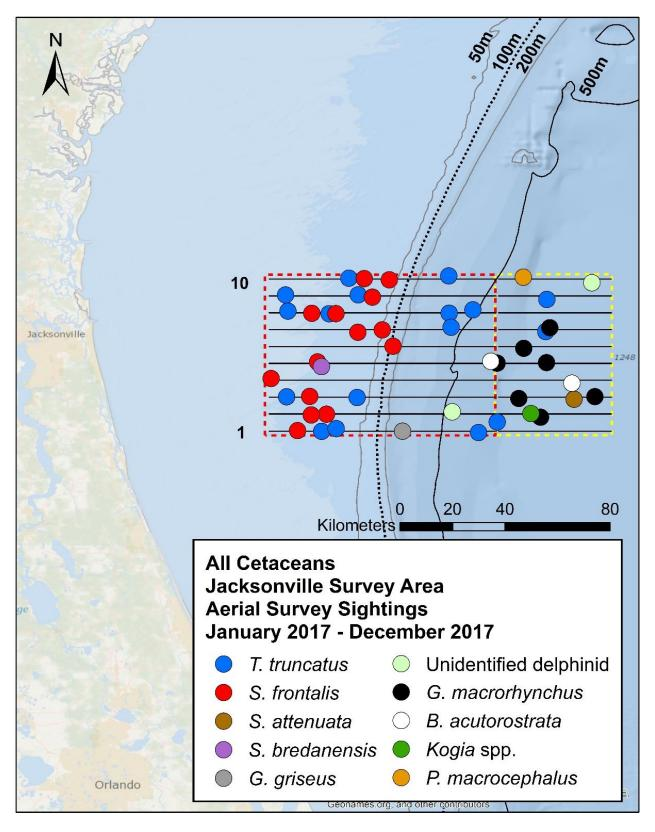


Figure 5. All cetacean sightings during aerial surveys conducted in the Jacksonville survey area in 2017.

4.2 Dolphins

4.2.1 Bottlenose Dolphin (*Tursiops truncatus*)

Bottlenose dolphins were encountered 17 times on-effort (*n*=212) and were the most abundant species encountered in the survey area (**Table 4**). This species was observed during each of our seven survey days. While group size ranged from 3 to 55 (mean=12.5, standard deviation=12.4), 70 percent of sightings were of 15 or fewer individuals. One off-effort sighting of 18 individuals was also documented. Based upon the distance from shore (e.g., greater than 34 km), the bottlenose dolphins observed in this study are most likely of the offshore ecotype (Torres et al. 2003). Bottlenose dolphins were encountered throughout the core study area and in the extended offshore area, and there was no obvious relationship between group size and bathymetry (**Figure 6**).

Table 4. Bottlenose dolphin (*Tursiops truncatus*) sightings in the Jacksonville survey area in 2017. Asterisk denotes off-effort sightings.

Date	Time	Waypoint	Latitude (N)	Longitude (W)	Track Number	BSS	Angle Out	Degree Forward	Best#	Off Effort (*)
1-Feb-2017	15:34:12	46	30.428749	80.463202	8	2	2	90°	3	
1-Feb-2017	15:59:52	55	30.503222	80.348341	9	2	2	90°	3	
2-Feb-2017	9:21:19	4	29.974803	80.435557	1	2	1	100°	10	
9-May-2017	11:56:08	46	30.485271	79.603381	9 Off	2	3	90°	20	
9-May-2017	16:17:52	79	30.569312	80.385470	10	3	2	90°	8	
10-May-2017	9:13:17	3	29.959322	79.873262	1	3	1	90°	12	
10-May-2017	9:30:37	9	30.000904	79.799624		4	2	90°	18	*
11-Jul-2017	12:03:40	29	30.357826	79.607529	7 Off	2	2	90°	6	
11-Jul-2017	15:08:48	45	30.375002	79.981605	7	1	2	90°	16	
11-Jul-2017	15:21:55	51	30.444171	79.895421	8	2	2	90°	13	
11-Jul-2017	15:28:39	55	30.430740	79.989338	8	1	1	90°	20	
11-Jul-2017	15:54:45	63	30.438865	80.625874	8	2	1	60°	12	
11-Jul-2017	16:06:45	69	30.502896	80.635671	9	1	1	90°	3	
12-Jul-2017	9:12:42	4	29.963865	80.492895	1	2	1	100°	4	
12-Jul-2017	10:16:08	24	30.100636	80.631347	3	2	1	90°	5	
12-Jul-2017	10:26:52	31	30.097384	80.352616	3	1	1	90°	17	
8-Nov-2017	9:46:04	6	30.567587	80.324503	10	2	2	90°	5	
8-Nov-2017	10:00:56	10	30.578202	79.990816	10	2	3	70°	55	

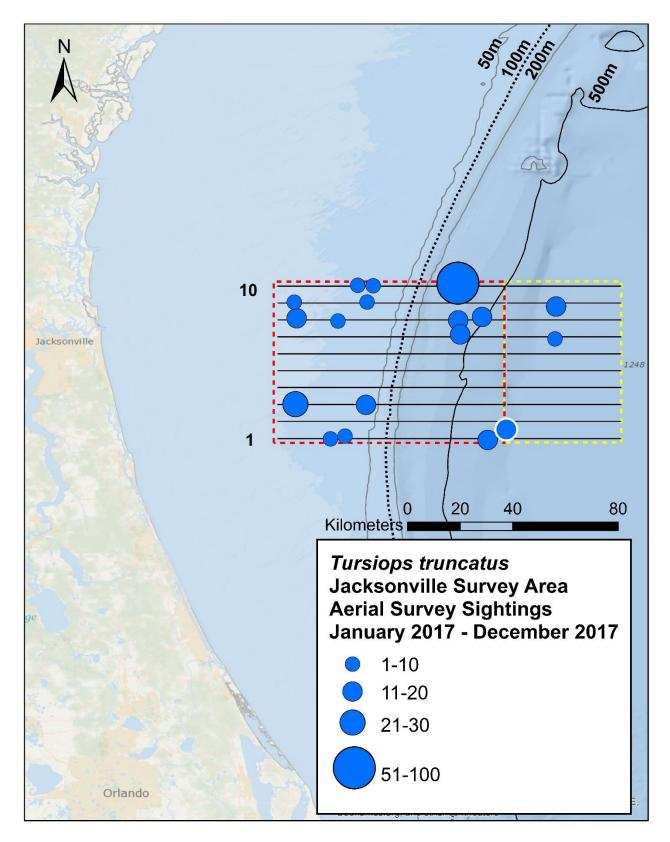


Figure 6. Bottlenose dolphin (*Tursiops truncatus*) sightings; symbol size indicates group size. White outline denotes off-effort sighting.

4.2.2 Atlantic Spotted Dolphin (Stenella frontalis)

The Atlantic spotted dolphin was sighted 14 times on-effort (*n*=336) (**Table 5**). Group size ranged from 4 to 75 individuals (mean=24, standard deviation=19.8). In each of the seven survey days, spotted dolphins were observed predominantly in shallow waters over the continental shelf (**Figure 7**). The one off-effort sighting (*n*=15) also occurred inshore. There are two distinct forms, or ecotypes, of the Atlantic spotted dolphin in the western North Atlantic—a heavily spotted form that typically occurs on the continental shelf and is most often encountered at or inshore of the 200 m isobath, and a less spotted, smaller form that occurs farther offshore and around island archipelagoes (Perrin et al. 1987, 1994). It is likely, based upon the features observed, that the Atlantic spotted dolphins seen during the present study belong to the continental shelf form.

Table 5. Atlantic spotted dolphin (*Stenella frontalis*) sightings in the Jacksonville survey area in 2017. Asterisk denotes off-effort sightings.

Φ	<u>o</u>	Waypoint	Latitude (N)	Longitude (W)	Track Number	S	gle Out	Degree Forward	st #	Off Effort (*)
	Time	Wa	Lat	Lor	Tra	BSS	Angle	Deç For	Best	Off
1-Feb-2017	14:50:26	36	30.355466	80.349652	7	2	2	90°	48	
1-Feb-2017	16:36:09	64	30.562845	80.225762	10	2	2	90°	22	
2-Feb-2017	10:21:34	19	30.101763	80.540000	3	2	1	90°	16	
2-Feb-2017	11:36:53	37	30.238162	80.509190	5	2	2	90°	75	
9-May-2017	15:14:22	66	30.429150	80.436419	8	3	2	100°	40	
10-May-2017	10:00:15	15	30.028675	80.533765	2	3	1	90°	15	
10-May-2017	10:00:15	15	30.028675	80.533765		3	1	90°	15	*
11-Jul-2017	16:17:29	75	30.493976	80.292565	9	2	2	90°	12	
12-Jul-2017	11:13:56	41	30.172754	80.692506	4	1	2	90°	4	
12-Jul-2017	12:05:34	57	30.300050	80.210934	6	3	1	90°	33	
8-Nov-2017	9:46:04	6	30.567587	80.324503	10	2	2	90°	30	
8-Nov-2017	11:18:11	26	30.430557	80.531969	8	2	4	90°	5	
8-Nov-2017	12:33:28	39	30.364778	80.253486	7	2	1	90°	11	
8-Nov-2017	15:18:49	49	29.966990	80.588102	1	2	4	150°	19	
8-Nov-2017	16:43:30	67	30.031849	80.473445	2	2	2	150°	6	

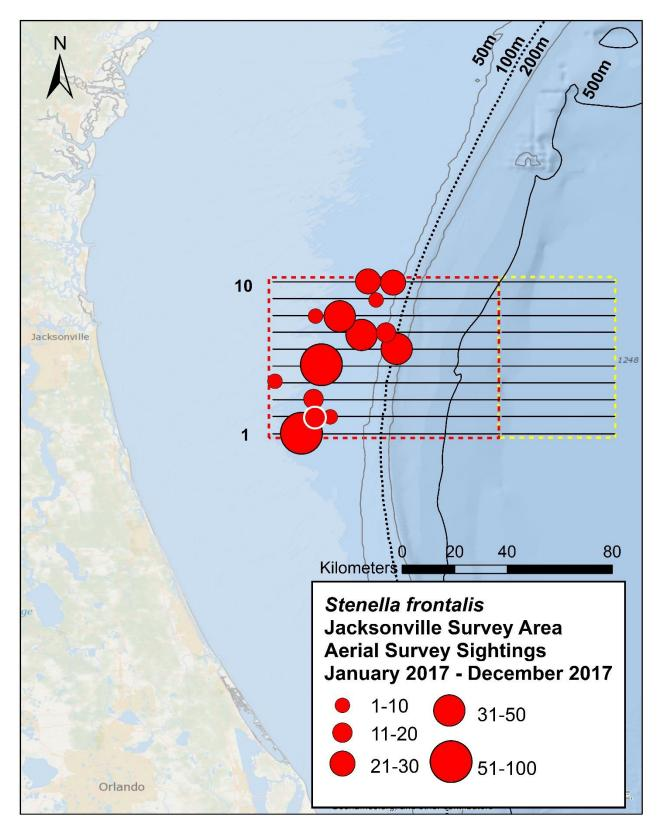


Figure 7. Atlantic spotted dolphin (*Stenella frontalis*) sightings; symbol size indicates group size. White outline denotes off-effort sighting.

4.2.3 Rough-toothed Dolphin (Steno bredanensis)

A single sighting of rough-toothed dolphins (*Steno bredanensis*) (*n*=36) occurred in July over the inshore waters of the USWTR range (**Table 6**, **Figure 8**). Rough-toothed dolphins have been observed infrequently and in groups of under 50 individuals since surveys began in this area in 2009. To date, all sightings have been confined to waters inside the 100-m isobath.

Table 6. Rough-toothed dolphin (*Steno bredanensis*) sightings in the Jacksonville survey area in 2017.

Date	Time	Waypoint	Latitude (N)	Longitude (W)	Track Number	BSS	Angle Out	Degree Forward	Best #	Off Effort (*)
12-Jul-2017	11:26:04	49	30.219728	80.493599	5	1	2	90°	36	

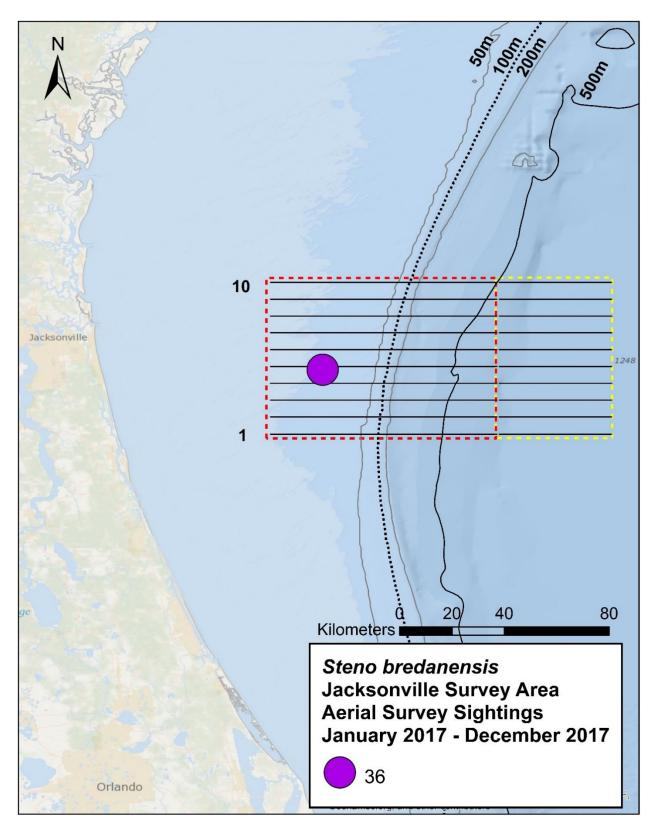


Figure 8. Rough-toothed dolphin (Steno bredanensis) sighting.

4.2.4 Risso's Dolphin (Grampus griseus)

A single sighting of Risso's dolphins (*Grampus griseus*) (*n*=19) occurred in July east of the 200 m isobath (**Table 7**, **Figure 9**). Risso's dolphins have been found along the mid-Atlantic continental shelf edge year round, with some movement north during spring, summer, and fall, and into the mid-Atlantic bight during winter (Waring et al. 2015).

Table 7. Risso's dolphin (*Grampus griseus*) sightings in the Jacksonville survey area in 2017.

Date	Time	Waypoint	Latitude (N)	Longitude (W)	Track Number	BSS	Angle Out	Degree Forward	Best#	Off Effort (*)
12-Jul-2017	9:28:26	11	29.964265	80.173488	1	3	2	90	19	

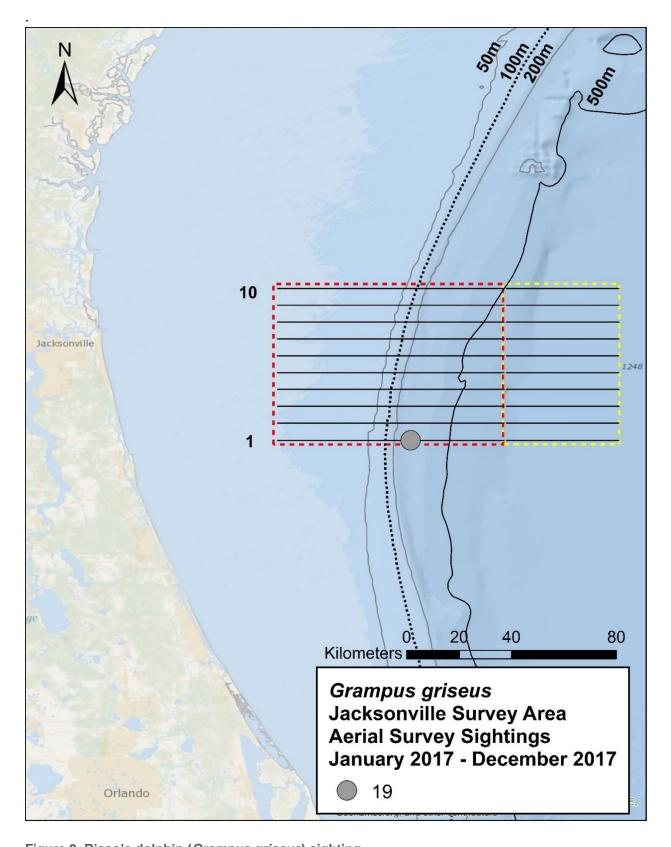


Figure 9. Risso's dolphin (*Grampus griseus*) sighting.

4.2.5 Pantropical Spotted Dolphin (Stenella attenuata)

A pair of pantropical spotted dolphins were encountered in the offshore portion of the range this July (**Table 8, Figure 10**). The only previous sighting of this species occurred in September of 2013 (*n*=25) and was observed within the USWTR survey area.

Table 8. Pantropical Spotted dolphin (*Stenella attenuata*) sightings in the Jacksonville survey area in 2017.

Date	Time	Waypoint	Latitude (N)	Longitude (W)	Track Number	BSS	Angle Out	Degree Forward	Best#	Off Effort (*)
11-Jul-2017	10:56:07	12	30.090687	79.495777	3 Off	2	2	100°	2	

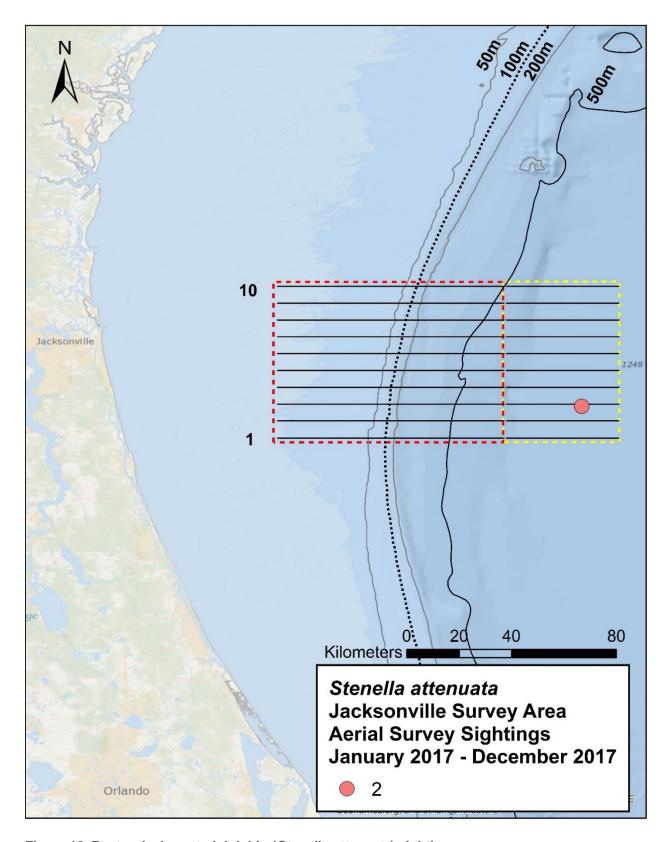


Figure 10. Pantropical spotted dolphin (Stenella attenuata) sighting.

4.3 Whales

4.3.1 Short-finned Pilot Whale (*Globicephala macrorhynchus*)

All six on-effort sightings of short-finned pilot whales (*Globicephala macrorhynchus*) occurred in the offshore extension of the range (**Figure 11**). One off-effort sighting occurred between the eastern ends of two USWTR survey tracklines (**Table 9**). The expansion of the survey area farther offshore has allowed continued understanding of this species habitat use; pilot whale sightings have only occurred farther offshore since 2011, despite consistent coverage of the entire survey area.

Table 9. Short-finned pilot whale (*Globicephala macrorhynchus*) sightings in the Jacksonville survey area in 2017. Asterisk denotes off-effort sighting.

Date	Time	Waypoint	Latitude (N)	Longitude (W)	Track Number	BSS	Angle Out	Degree Forward	Best #	Off Effort (*)
9-May-2017	9:44:39	7	30.019788	79.628150	2 Off	2	1	90°	4	
9-May-2017	10:01:33	13	30.093847	79.714132	3 Off	2	2	90°	1	
9-May-2017	10:39:30	21	30.233258	79.799679			1	90°	3	*
9-May-2017	10:47:03	25	30.235394	79.604733	5 Off	2	1	90°	12	
9-May-2017	11:09:09	32	30.292144	79.694624	6 Off	2	1	90°	3	
9-May-2017	11:25:40	38	30.373306	79.591869	7 Off	2	2	90°	7	
11-Jul-2017	11:05:21	16	30.101075	79.413508	3 Off	2	2	90°	17	

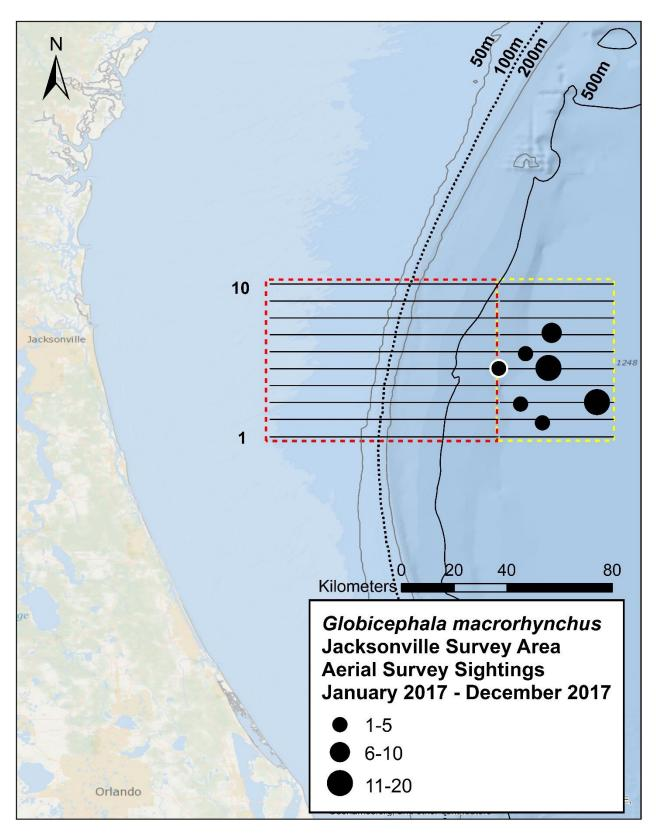


Figure 11. Short-finned pilot whale (*Globicephala macrorhynchus*) sightings. White outline denotes off-effort sighting.

4.3.2 Minke Whale (Balaenoptera acutorostrata)

Minke whales (*Balaenoptera acutorostrata*) were observed within the original USWTR survey area and its offshore extension (**Table 10**, **Figure 12**). Both sightings were recorded during winter surveys and included a mother-calf pair. This pattern is similar to previous sightings in this area from 2009 to 2011. There has been a six-year gap since the last sighting in the survey area.

Table 10. Minke whale (*Balaenoptera acutorostrata*) sightings in the Jacksonville survey area in 2017.

Date	Time	Waypoint	Latitude (N)	Longitude (W)	Track Number	BSS	Angle Out	Degree Forward	Best#	Off Effort (*)
1-Feb-2017	10:36:32	10	30.153988	79.504374	4 Off	3	1	90°	1	
2-Feb-2017	12:00:58	42	30.240533	79.824773	5	3	1	90°	2	

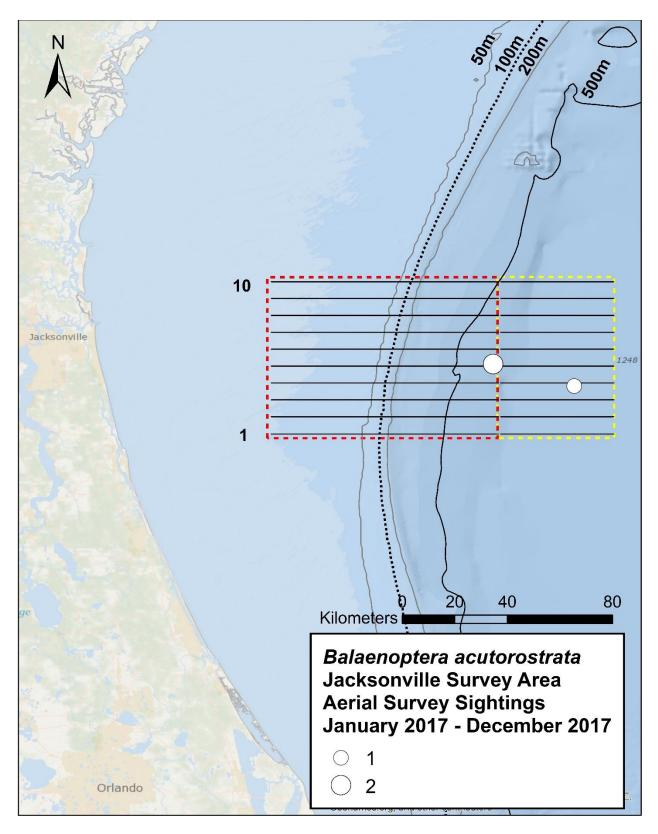


Figure 12. Minke whale (Balaenoptera acutorostrata) sightings.

4.3.3 Kogiid Whale (Kogia sp.)

The cryptic nature of kogiid whales (*Kogia* spp.) makes them difficult to detect as sea (reviewed in Staudinger et al. 2014). In 2009, a single kogiid whale was observed within the USWTR survey area. This year, a pair of whales was recorded in the offshore extension of the survey area (**Table 11**, **Figure 13**). Differences in the external pigmentation of the false gill slit make it possible to distinguish dwarf (*Kogia sima*) and pygmy (*K. breviceps*) sperm whales (Keenan-Bateman et al. 2016). Because this pigmentation pattern is usually not observable from the air, we identify these species to the genus level. Vocalizations collected and identified from high-frequency acoustic recording packages suggests that these species may be present in this area in greater numbers than suggested by visual observations (Hodge et al. in press).

Table 11. Kogiid whale (Kogia sp.) sightings in the Jacksonville survey area in 2017.

_	Date	Time	Waypoint	Latitude (N)	Longitude (W)	Track Number	BSS	Angle Out	Degree Forward	Best #	Off Effort (*)
	11-Jul-2017	10:33:15	6	30.034146	79.666446	2 Off	2	1	90°	2	

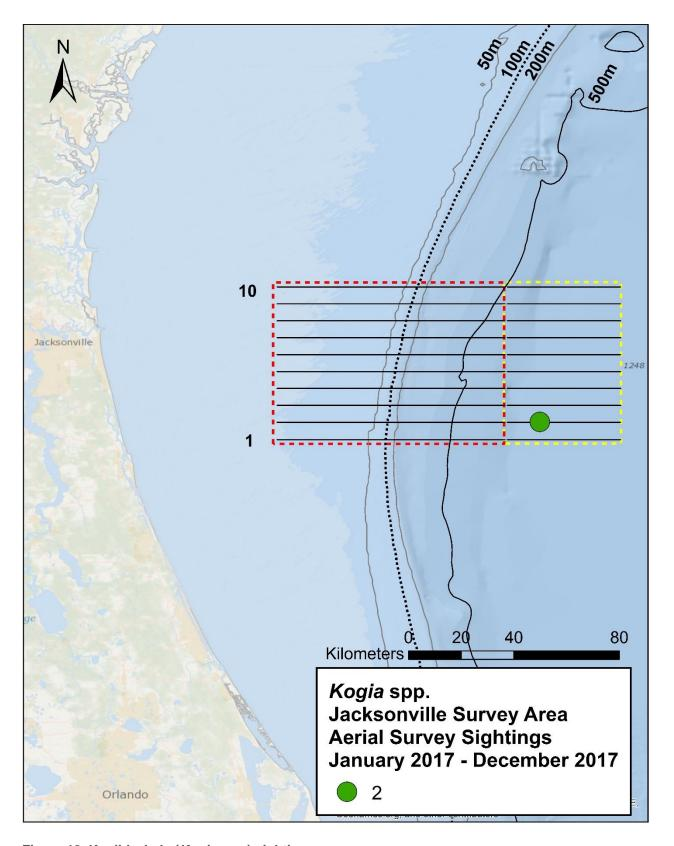


Figure 13. Kogiid whale (Kogia spp.) sighting.

4.3.4 Sperm Whale (Physeter macrocephalus)

This year's sighting of a lone sperm whale (*Physeter macrocephalus*) in the offshore extension of the range marks the third time this species has been observed since effort began in 2009 (**Table 12, Figure 14**). Both previous sightings occurred inside the USWTR survey box just offshore of the 100 m isobath.

Table 12. Sperm whale (*Physeter macrocephalus*) sightings in the Jacksonville survey area in 2017.

Date	Time	Waypoint	Latitude (N)	Longitude (W)	Track Number	BSS	Angle Out	Degree Forward	Best #	Off Effort (*)
9-May-2017	12:18:54	52	30.573200	79.696373	10 Off	2	3	60°	1	

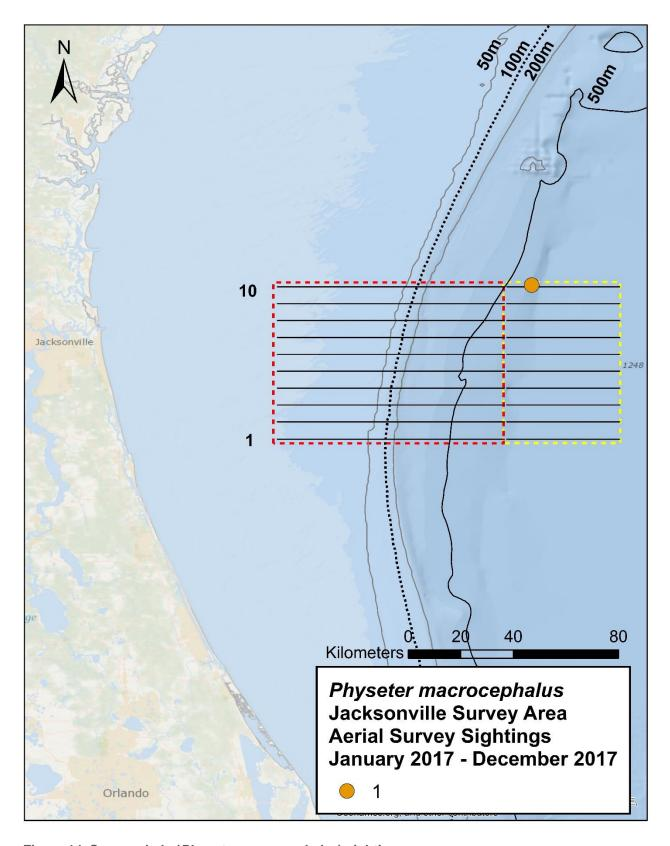


Figure 14. Sperm whale (*Physeter macrocephalus*) sighting.

4.4 Sea Turtles

A total of 97 sea turtles was observed during the reporting period (see **Tables 13 and 14**, **Figures 16 and 17** in **Sections 4.4.1 and 4.4.2**, respectively). Sightings occurred in lower sea states (BSS<3) with effort-corrected sighting rates inversely proportional to BSS (**Figures 15a and 15b**). Sea turtles were observed every day of survey effort with the highest sighting rates in July (**Figure 15c**). Observation rates ranged from a low of 10/1,000 km flown during our spring surveys to a high of 37.3/1,000 km in the summer (**Figure 15c**). Loggerhead sea turtles (*Caretta caretta*) constituted the vast majority of sea turtles sighted (95 percent) followed by leatherback sea turtles (*Dermochelys coriacea*) (5 percent).

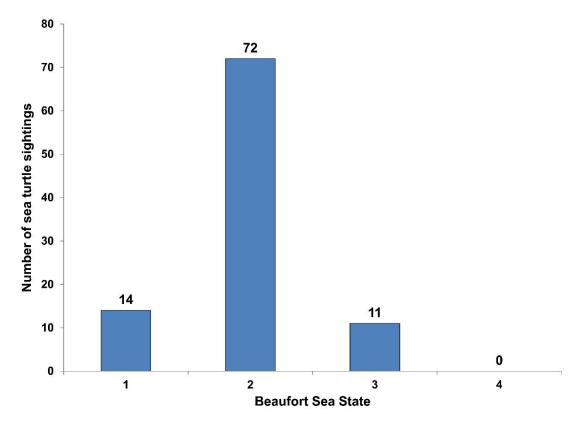


Figure 15a. Number of sea turtle sightings by Beaufort sea state category in the Jacksonville survey area in 2017.

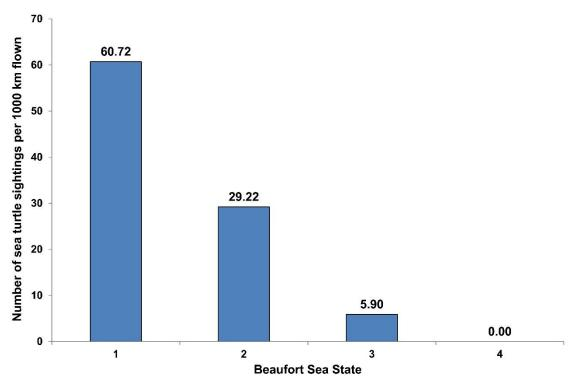


Figure 15b. Sea turtle sightings per 1,000 km flown by BSS category in the Jacksonville survey area in 2017.

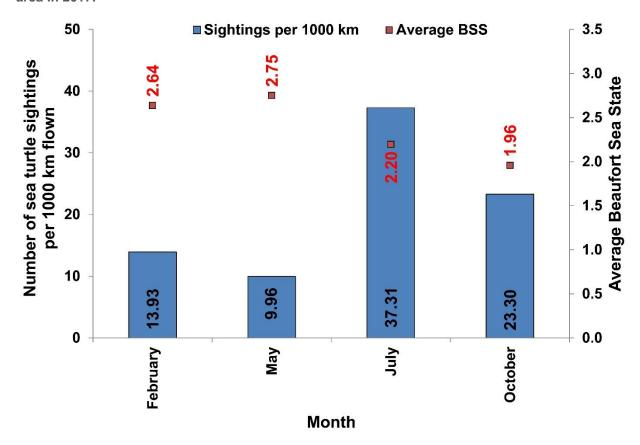


Figure 15c. Sea turtle sightings per 1,000 km surveyed and the distance-weighted average BSS per month in the Jacksonville survey area in 2017.

4.4.1 Loggerhead Sea Turtle (Caretta caretta)

A total of 93 loggerhead sea turtles ($Caretta\ caretta$) was observed (**Table 13**). This species was encountered every day of survey effort and were predominantly recorded in the shallower waters over the continental shelf. A small number of individuals occurred beyond the shelf break (n= 9) but these sightings do not apprea to have a seasonal component (**Figure 16**).

Table 13. Loggerhead sea turtle (Caretta caretta) sightings in the Jacksonville survey area in 2017.

-	<u> </u>			I					
Date	Time	Waypoint	Latitude (N)	Longitude (W)	Track Number	BSS	Angle Out	Degree Forward	Best #
1-Feb-2017	14:43:23	33	30.366436	80.582522	7	2	1	90°	1
1-Feb-2017	14:43:29	34	30.366418	80.578686	7	2	1	90°	1
1-Feb-2017	14:44:57	34	30.366727	80.524838	7	2	2	90°	1
1-Feb-2017	15:27:26	44	30.432692	80.261879	8	2	2	90°	1
1-Feb-2017	15:36:45	43	30.434325	80.482343	8	2	2	90°	2
1-Feb-2017	15:46:02	51	30.498898	80.676501	9	2	1	90°	1
1-Feb-2017	15:48:07	52	30.499750	80.599812	9	2	2	90°	1
1-Feb-2017	16:29:41	52	30.566514	80.216993	10	2	1	90°	1
2-Feb-2017	9:28:26	5	29.966152	80.369417	1	2	2	90°	1
2-Feb-2017	9:29:27	8	29.966622	80.331125	1	2	2	90°	1
2-Feb-2017	10:18:55	17	30.100620	80.608142	3	2	2	90°	2
2-Feb-2017	10:27:12	17	30.100559	80.488121	3	2	3	90°	1
2-Feb-2017	11:32:08	33	30.232983	80.619459	5	2	1	90°	2
2-Feb-2017	12:35:58	47	30.299614	80.341727	6	3	1	60°	1
9-May-2017	9:18:00	3	29.965106	79.776140	1 Off	2	2	90°	1
9-May-2017	10:25:37	14	30.159534	79.585343	4 Off	2	2	90°	1
9-May-2017	10:31:03	18	30.164132	79.770770	4 Off	2	2	90°	1
9-May-2017	10:49:50	20	30.226623	79.551421	5 Off	2	1	90°	1
9-May-2017	14:34:08	59	30.375420	80.537209	7	3	2	90°	1
9-May-2017	15:25:01	54	30.433941	80.638382	8	3	2	90°	1
9-May-2017	16:28:22	65	30.565947	80.519356	10	3	2	90°	1
10-May-2017	10:05:00	18	30.030636	80.699888	2	3	2	90°	1
10-May-2017	10:10:49	13	30.101054	80.571481	3	3	2	100°	1
10-May-2017	10:50:44	25	30.164771	80.422137	4	3	2	90°	1
10-May-2017	10:56:54	19	30.165558	80.647740	4	3	1	90°	1
10-May-2017	11:47:48	27	30.298659	80.561699	6	3	2	90°	1
11-Jul-2017	11:22:12	21	30.167381	79.690531	4 Off	2	1	90°	1
11-Jul-2017	14:46:47	28	30.362882	80.644714	7	1	2	90°	1
11-Jul-2017	14:47:03	39	30.362992	80.635190	7	1	1	90°	2
11-Jul-2017	14:48:55	29	30.363228	80.569260	7	1	2	90°	1
11-Jul-2017	14:49:04	40	30.363313	80.563410	7	1	2	90°	2
11-Jul-2017	14:51:01	30	30.363228	80.493528	7	1	2	90°	1
11-Jul-2017	14:56:57	42	30.363484	80.279119	7	2	1	90°	1
11-Jul-2017	15:41:38	42	30.436413	80.390942	8	2	2	90°	1

Date	Time	Waypoint	Latitude (N)	Longitude (W)	Track Number	BSS	Angle Out	Degree Forward	Best #
11-Jul-2017	15:42:14	43	30.436175	80.414278	8	2	2	90°	3
11-Jul-2017	16:07:53	52	30.498916	80.599862	9	2	2	90°	1
11-Jul-2017	16:09:32	72	30.496834	80.542304	9	2	1	90°	2
11-Jul-2017	16:10:55	53	30.496985	80.494004	9	2	2	90°	1
11-Jul-2017	16:13:25	54	30.496887	80.407913	9	2	2	90°	2
11-Jul-2017	16:13:39	73	30.496876	80.399903	9	2	2	90°	2
11-Jul-2017	16:21:04	58	30.496220	80.264431	9	2	2	90°	2
11-Jul-2017	17:09:31	88	30.570090	80.350883	10	2	1	90°	1
11-Jul-2017	17:10:43	69	30.570189	80.404036	10	1	2	90°	1
11-Jul-2017	17:12:07	89	30.569535	80.466114	10	2	2	100°	1
12-Jul-2017	9:03:15	3	29.964052	80.668319	1	2	1	90°	2
12-Jul-2017	9:04:46	4	29.962949	80.614012	1	2	1	90°	2
12-Jul-2017	9:06:47	5	29.963120	80.540496	1	2	1	90°	2
12-Jul-2017	9:18:36	7	29.963598	80.418526	1	2	2	90°	2
12-Jul-2017	9:18:47	8	29.963562	80.412865	1	2	1	90°	1
12-Jul-2017	10:07:04	19	30.034540	80.571649	2	2	2	90°	1
12-Jul-2017	10:08:38	20	30.034374	80.631701	2	2	2	90°	1
12-Jul-2017	10:19:24	19	30.098035	80.592619	3	2	1	90°	2
12-Jul-2017	10:21:28	28	30.098108	80.518233	3	2	3	90°	1
12-Jul-2017	11:05:14	26	30.168058	80.489432	4	2	1	60°	1
12-Jul-2017	11:06:18	38	30.167970	80.530716	4	1	3	90°	1
12-Jul-2017	11:07:41	39	30.167785	80.584021	4	1	3	90°	1
12-Jul-2017	11:20:50	32	30.229513	80.654318	5	2	2	90°	1
12-Jul-2017	11:24:41	47	30.230008	80.519960	5	1	2	90°	1
12-Jul-2017	11:35:46	52	30.230186	80.342778	5	1	3	90°	2
12-Jul-2017	12:16:18	61	30.303211	80.363380	6	2	2	90°	1
8-Nov-2017	9:37:13	3	30.567722	80.477682	10	2	2	90°	1
8-Nov-2017	9:41:09	4	30.567696	80.336849	10	2	2	90°	1
8-Nov-2017	10:19:56	15	30.567574	79.482950	10 off	2	3	60°	1
8-Nov-2017	10:30:52	18	30.497994	79.482366	9 off	2	3	90°	1
8-Nov-2017	11:02:33	15	30.498099	80.566743	9	2	2	90°	1
8-Nov-2017	11:11:26	24	30.434116	80.607067	8	2	2	70°	2
8-Nov-2017	11:27:28	20	30.434490	80.394198	8	2	2	90°	1
8-Nov-2017	11:28:00	30	30.434546	80.375166	8	2	1	60°	1
8-Nov-2017	12:34:16	33	30.366308	80.278927	7	2	1	90°	1
8-Nov-2017	12:39:28	34	30.364818	80.487737	7	2	2	90°	1
8-Nov-2017	12:42:16	42	30.364790	80.612545	7	2	3	90°	2
8-Nov-2017	15:13:16	47	29.965532	80.675161	1	2	1	80°	1
8-Nov-2017	15:36:46	53	29.966090	80.129082	1	2	2	90°	1
8-Nov-2017	15:44:45	55	29.965776	79.834084	1	2	3	90°	1

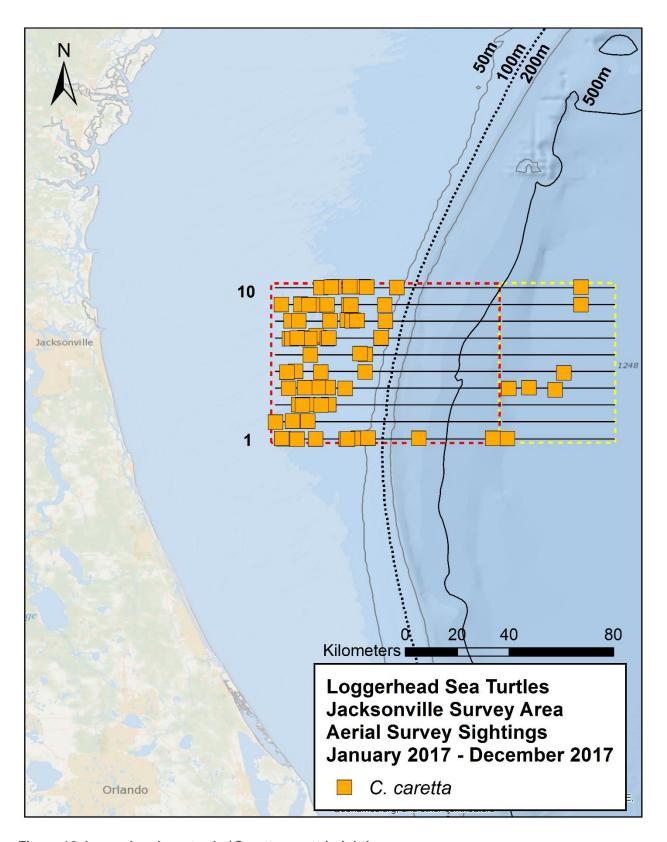


Figure 16. Loggerhead sea turtle (Caretta caretta) sightings.

4.4.2 Leatherback Sea Turtle (*Dermochelys coriacea*)

A total of four leatherback sea turtles (*Dermochelys coriacea*) was recorded (**Table 14, Figure 17**). This species was observed in three of the four months surveyed. Leatherback sea turtles were predominantly recorded in the shallower waters over the continental shelf, although one occurred beyond the 200 m isobath.

Table 14. Leatherback sea turtle (*Dermochelys coriacea*) sightings in the Jacksonville survey area in 2017.

Date	Time	Waypoint	Latitude (N)	Longitude (W)	Track Number	BSS	Angle Out	Degree Forward	Best #
1-Feb-2017	15:02:00	40	30.366635	80.144608	7	3	2	90°	1
10-May-2017	11:46:11	26	30.299442	80.502556	6	3	1	90°	1
8-Nov-2017	11:25:58	29	30.434369	80.448439	8	2	1	80°	1
8-Nov-2017	15:26:37	42	29.966295	80.486250	1	1	1	90°	1

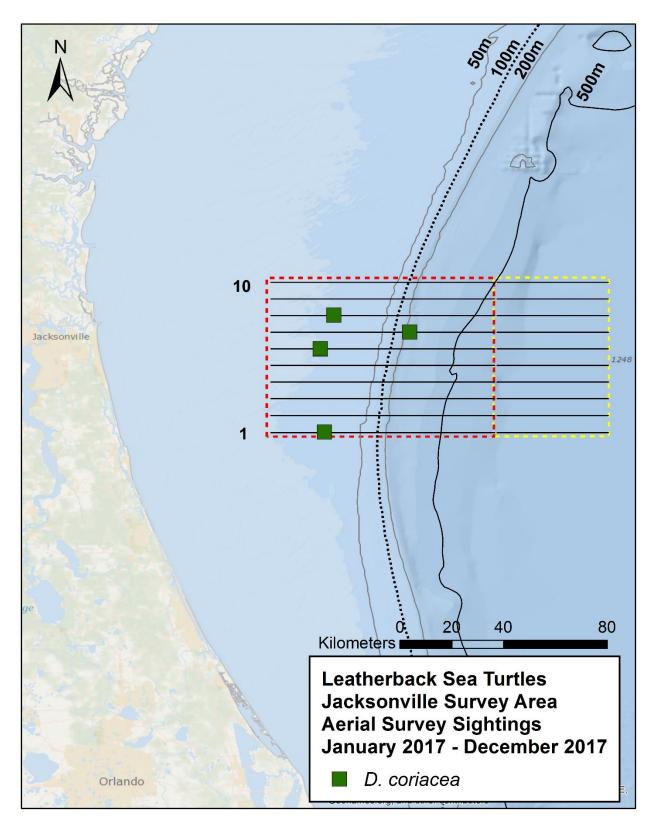


Figure 17. Leatherback sea turtle (Dermochelys coriacea) sightings.

4.5 Fish

4.5.1 Pelagic Bony Fishes (Osteichthyes)

Four ocean sunfish (*Mola mola*) were recorded this year, one inshore of the 100m isobath and three beyond 500 m. (**Table 15, Figure 18**).

Table 15. Ocean sunfish (Mola mola) sightings in the Jacksonville survey area in 2017.

Date	Time	Waypoint	Latitude (N)	Longitude (W)	Track Number	BSS	Angle Out	Degree Forward	Best #
1-Feb-2017	16:14:30	49	30.500246	79.825579	9	2	1	90°	2
8-Nov-2017	15:27:53	52	29.966046	80.446342	1	2	3	110°	1
8-Nov-2017	15:41:53	54	29.966100	79.939986	1	2	3	70°	1

4.5.2 Cartilaginous Fishes (Chondrichthyes)

Two manta rays (*Manta birostris*) and seven sharks were recorded during the reporting period (**Tabel 16**). One shark was identified to species as a great white (*Carcharodon carcharias*) and four could be identified as hammerheads. Sharks were observed throughout the study period with no discernable spatial or temporal trends (**Figure 18**).

Table 16. Cartilaginous fish sightings in the Jacksonville survey area in 2017.

Date	Time	Waypoint	Latitude (N)	Longitude (W)	Track Number	BSS	Angle Out	Degree Forward	Best #	Comments
1-Feb-2017	16:15:12	60	30.500420	79.798396	9	2	1	90°	1	Hammerhead
2-Feb-2017	11:21:28	27	30.170427	80.628455	4	2	3	90°	1	Great white
2-Feb-2017	11:33:30	34	30.233152	80.566698	5	2	2	90°	1	Shark
9-May-2017	14:43:08	60	30.361182	80.202478	7	3	1	90°	1	Manta ray
9-May-2017	15:10:36	50	30.428412	80.331955	8	3	2	90°	1	Manta ray
11-Jul-2017	15:47:02	45	30.436047	80.598311	8	1	2	90°	1	Shark
12-Jul-2017	11:06:35	27	30.167937	80.541683	4	2	2	90°	1	Hammerhead
8-Nov-2017	11:35:27	31	30.434572	80.110498	8	2	2	90°	1	Hammerhead
8-Nov-2017	12:25:52	29	30.365205	80.187540	7	2	1	90°	1	Hammerhead

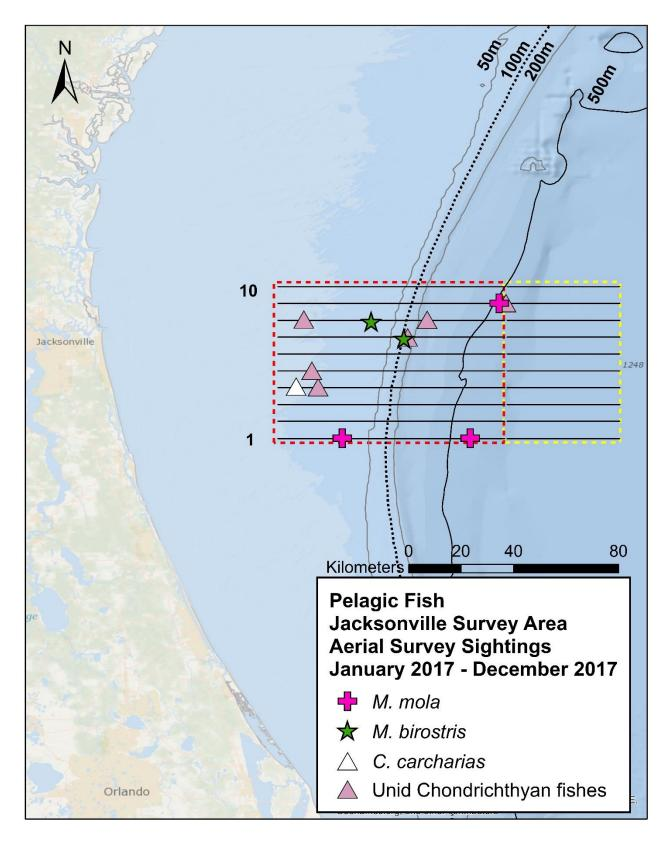


Figure 18. Pelagic fish sightings.

4.6 Vessel Sightings

4.6.1 Commercial Vessels

A total of 10 commercial vessels (e.g., tugs, barges, tankers, commercial fishing, and cargo vessels) was observed in the study site (**Table 17**, **Figure 19**).

Table 17. Commercial vessel sightings in the Jacksonville survey area in 2017.

Date	Time	Waypoint	Latitude (N)	Longitude (W)	Track Number	BSS	Angle Out	Degree Forward	Best #	Comments
2-Feb-2017	9:27:11	7	29.965859	80.415766	1	2	1	90°	1	Cargo vessel
2-Feb-2017	9:29:06	6	29.966470	80.344265	1	2	1	90°	1	Cargo vessel
2-Feb-2017	12:39:23	39	30.299453	80.482584	6	3	3	45°	1	Shrimp boat
9-May-2017	14:31:25	44	30.364900	80.638356	7	2	1	90°	2	Tug + barge
9-May-2017	14:48:46	47	30.359747	79.986995	7	3	3	45°	1	Cargo vessel
9-May-2017	15:09:55	64	30.429022	80.306424	8	3	4	90°	1	Tanker
9-May-2017	15:51:39	75	30.502242	79.964797	9	3	3	60°	1	Cargo vessel
11-Jul-2017	15:43:36	59	30.436457	80.467175	8	2	3	45°	1	Tug + barge
11-Jul-2017	16:21:12	78	30.496183	80.260280	9	2	4	60°	1	Cargo vessel
12-Jul-2017	11:39:08	36	30.230223	80.225138	5	4	4	90°	1	Cargo vessel

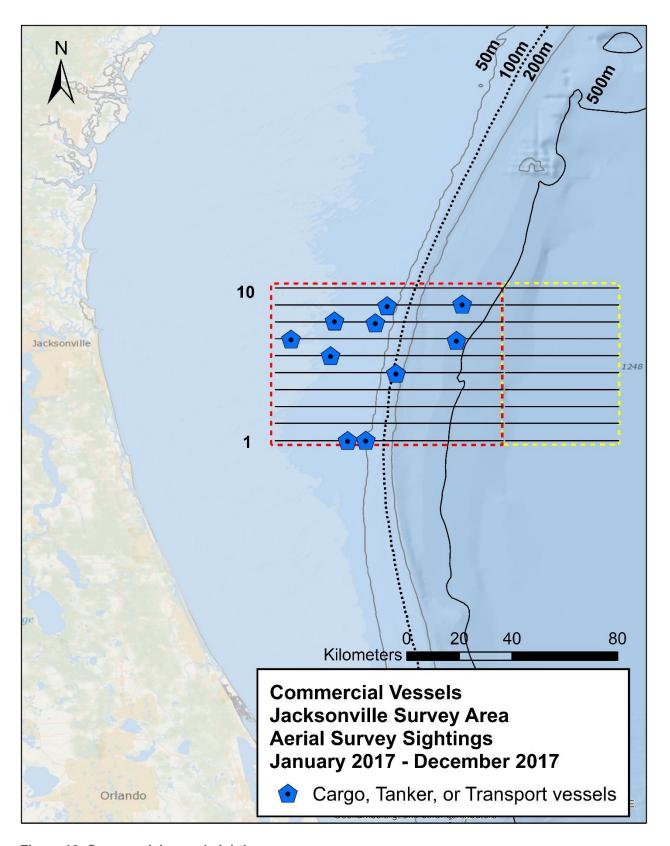


Figure 19. Commercial vessel sightings.

4.6.2 Military

Two U.S. military vessels were observed during the reporting period (Table 18, Figure 20).

Table 18. Military vessel sightings in the Jacksonville survey area in 2017.

Date	Time	Waypoint	Latitude (N)	Longitude (W)	Track Number	BSS	Angle Out	Degree Forward	Best #	Comments
2-Feb-2017	11:33:45	35	30.233201	80.557499	5	2	1	60°	1	Military vessel
9-May-2017	14:33:56	45	30.372834	80.544367	7	3	2	60°	1	Military vessel

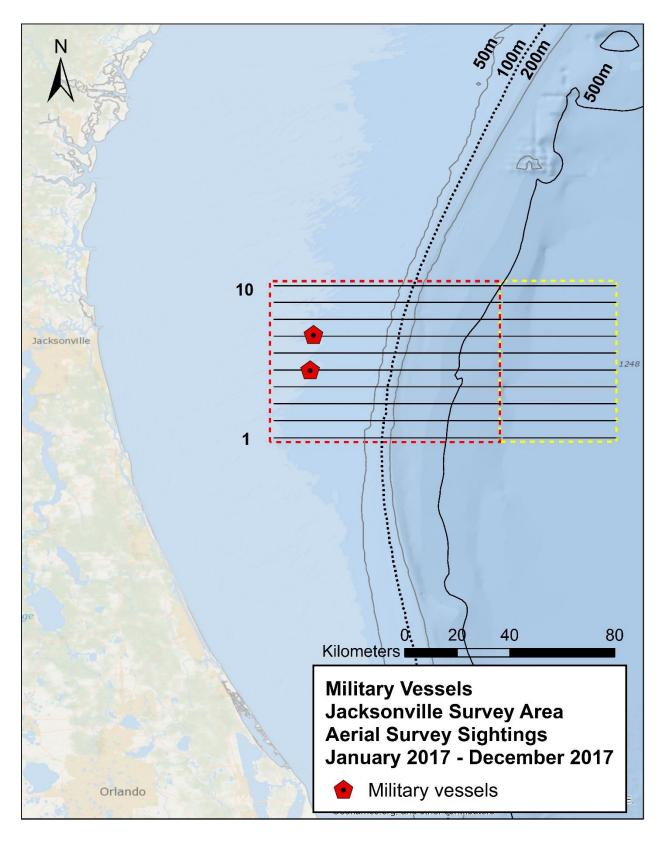


Figure 20. Military vessel sightings.

4.6.3 Other Vessels

Thirty-eight other vessels, classified as recreational fishing vessels or yachts, were recorded in the survey area (**Table 19, Figure 21**).

Table 19. Other vessel sightings in the Jacksonville survey area in 2017. (Rec. F/V = recreational fishing vessel)

Date	Time	Waypoint	Latitude (N)	Longitude (W)	Track Number	BSS	Angle Out	Degree Forward	Best#	Comments
1-Feb-2017	15:48:30	53	30.499767	80.586333	9	2	2	90°	1	Rec. F/V
1-Feb-2017	15:50:03	46	30.499783	80.529659	9	2	2	45°	2	Rec. F/V
2-Feb-2017	9:29:41	7	29.966667	80.322098	1	2	1	90°	2	Rec. F/V
2-Feb-2017	9:30:42	9	29.966463	80.283897	1	2	1	45°	2	Rec. F/V
2-Feb-2017	10:01:58	11	30.031491	80.304715	2	3	2	60°	1	Rec. F/V
2-Feb-2017	10:06:37	14	30.031584	80.457438	2	2	2	45°	1	Rec. F/V
2-Feb-2017	10:32:01	19	30.101377	80.307307	3	3	2	60°	2	Rec. F/V
2-Feb-2017	10:33:25	23	30.100919	80.254584	3	3	1	90°	1	Rec. F/V
2-Feb-2017	10:35:31	24	30.101265	80.175865	3	3	2	45°	1	Rec. F/V
2-Feb-2017	11:15:53	25	30.165565	80.506109	4	2	1	90°	1	Rec. F/V
2-Feb-2017	11:44:13	34	30.233507	80.336108	5	3	3	60°	1	Rec. F/V
9-May-2017	9:38:10	5	30.022595	79.472777	2 Off	2	1	45°	1	Yacht
9-May-2017	10:50:39	21	30.225751	79.521214	5 Off	2	2	60°	1	Yacht
9-May-2017	14:43:34	46	30.361604	80.185311	7	3	2	45°	1	Rec. F/V
9-May-2017	15:07:22	63	30.431543	80.210566	8	3	2	90°	1	Rec. F/V
9-May-2017	15:33:58	58	30.499497	80.631403	9	3	2	60°	2	Rec. F/V
9-May-2017	15:34:43	74	30.499446	80.603562	9	3	2	90°	2	Rec. F/V
9-May-2017	16:09:13	62	30.567937	80.183410	10	3	1	60°	1	Rec. F/V
10-May-2017	9:55:35	13	30.031373	80.542011	2	3	2	90°	1	Rec. F/V
10-May-2017	10:46:31	18	30.167480	80.271091	4	3	3	90°	3	Rec. F/V
10-May-2017	11:12:37	22	30.233635	80.244386	5	3	1	90°	1	Rec. F/V
10-May-2017	11:37:28	30	30.300882	80.185765	6	3	1	90°	1	Rec. F/V
11-Jul-2017	16:13:52	55	30.496845	80.392605	9	2	2	60°	1	Rec. F/V
12-Jul-2017	10:20:20	27	30.098098	80.559233	3	2	3	90°	1	Rec. F/V
8-Nov-2017	10:49:20	21	30.498515	80.104727	9	2	2	60°	1	Rec. F/V
8-Nov-2017	12:27:02	30	30.365278	80.227110	7	2	2	60°	2	Rec. F/V
8-Nov-2017	15:14:22	39	29.965611	80.639255	1	1	2	60°	1	Rec. F/V
8-Nov-2017	15:36:08	44	29.966088	80.151920	1	2	2	60°	1	Rec. F/V
8-Nov-2017	16:40:36	53	30.031815	80.445448	2	2	2	60°	1	Yacht

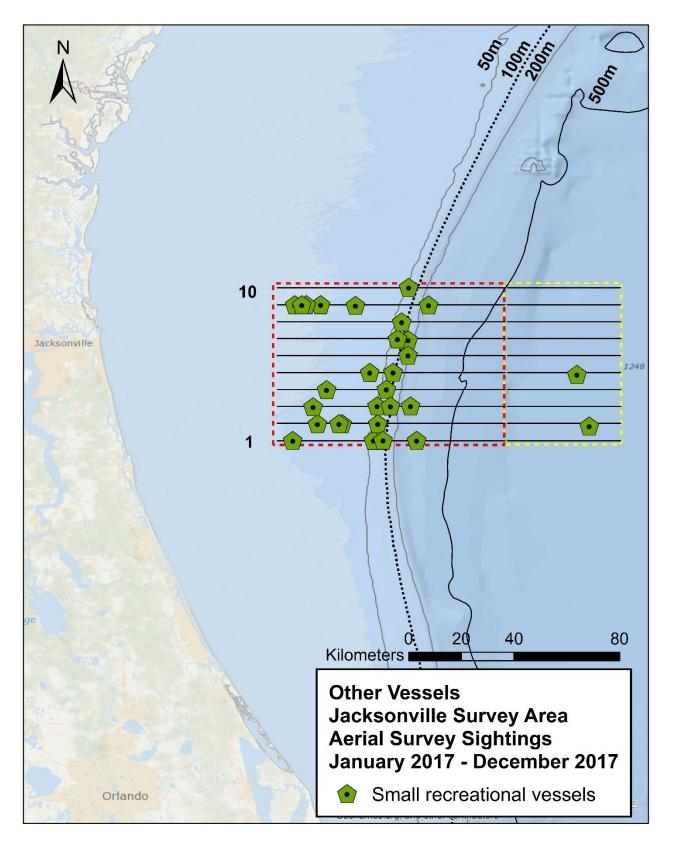


Figure 21. Other vessel sightings.

5. Acknowledgements

For collaborative efforts, we thank our colleagues at Duke University Marine Lab (Kim Urian, Andy Read, Heather Foley, Zach Swaim, Jennifer Dunn, and Lynne Hodge) and St. Andrews University (Charles Paxton and Len Thomas). We thank Ed Coffman, owner and operator of Orion Aviation, and his highly skilled pilots: Rich Waterman, Stan Huddle, Dave Huddle, John Esties, and Bob Stickle, for excellent flying and a high level of professionalism. We thank U.S. Fleet Forces Command and Joel Bell (NAVFAC Atlantic) for their continued support of this work. Surveys are conducted under National Oceanic and Atmospheric Administration Scientific Permit Nos. 16473 and 20527, held by the University of North Carolina Wilmington, and National Oceanic and Atmospheric Administration General Authorization Letters of Confirmation Nos. 16185 and 19903 held by Duke University.

6. Literature Cited

- DeMaster, D.P., L.F. Lowry, K.J. Frost, and R.A. Bengtson. 2001. The effect of sea state on estimates of abundance for beluga whales (*Delphinapterus leucas*) in Norton Sound, Alaska. *Fishery Bulletin* 99:197–201.
- Foley, H.J., R.C. Holt, R.E. Hardee, P.B. Nilsson, K.A. Jackson, A.J. Read, D.A. Pabst, and W.A. McLellan. 2011. Observations of a western North Atlantic right whale (*Eubalaena glacialis*) birth offshore of the protected southeast U.S. critical habitat. *Marine Mammal Science* 27:E234–E240.
- Gómez de Segura, A., E.A. Crespo, S.N. Pedraza, P.S. Hammond, and J.A. Raga. 2006.


 Abundance of small cetaceans in waters of the central Spanish Mediterranean. *Marine Biology* 150:149-160.
- Hodge, L.E.W., S. Baumann-Pickering, J.T. Bell, E.W. Cummings, H. Foley, J.A. Hildebrand, R. McAlarney, W.A. McLellan, D.A. Pabst, Z. Swaim, D.M. Waples, and A.J. Read. Accepted. Heard but not seen: Occurrence of *Kogia* spp. along the western North Atlantic shelf break. *Marine Mammal Science*.
- Keenan-Bateman, T.F., W.A. McLellan, C.A. Harms, M.A. Piscitelli, S.G. Barco, V.G. Thayer, G.N. Lovewell, K.L. Clark, P.K. Doshkov, D.S. Rotstein, C.W. Potter, and D.A. Pabst. 2016. Prevalence and anatomic site of *Crassicauda* sp. infection and its use in species identification in kogiid whales from the mid-Atlantic United States. *Marine Mammal Science*. 32(3):868–883. DOI: 10.1111/mms.12300
- McAlarney, R.J., E.W. Cummings, D.A. Pabst, and W.A. McLellan. 2014. *Protected Species Monitoring in the Jacksonville OPAREA Jacksonville, Florida, January 2013 December 2013*. In: *Annual Report 2013*. Submitted to The Department of the Navy, Norfolk, Virginia.

- Perrin, W.F., D.K. Caldwell, and M.C. Caldwell. 1994. Atlantic spotted dolphin *Stenella frontalis* (G. Cuvier, 1829). Pages 173–190 in S.H. Ridgway and R. Harrison (eds). *Handbook of Marine Mammals. Volume 5: The First Book of Dolphins*. Academic Press, San Diego, California.
- Perrin, W.F., E.D. Mitchell, J.G. Mead, D.K. Caldwell, M.C. Caldwell, P.J.H. van Bree, and W.H. Dawbin. 1987. Revision of the spotted dolphins, *Stenella* sp. *Marine Mammal Science* 3:99–170.
- Read, A.J., S.G. Barco, J. Bell, D.L. Borchers, M.L. Burt, E.W. Cummings, J. Dunn, E.M. Fougeres, L. Hazen, L.E. Williams Hodge, A.M. Laura, R.J. McAlarney, P. Nilsson, D.A. Pabst, C.G.M. Paxton, S.Z. Schneider, K.W. Urian, D.M. Waples, and W.A. McLellan. 2014. Occurrence, distribution and abundance of cetaceans in Onslow Bay, North Carolina, USA. *Journal of Cetacean Research and Management*14:23–35.
- Staudinger, M.D., R. McAlarney, W.A. McLellan, and D.A. Pabst. 2014. Foraging ecology and niche segregation in pygmy (*Kogia breviceps*) and dwarf (*Kogia sima*) sperm whales from waters of the U.S. mid-Atlantic coast. *Marine Mammal Science* 30:626–655.
- Torres, L.G., P.E. Rosel, C. D'Agrosa, and A.J. Read. 2003. Improving management of overlapping bottlenose dolphin ecotypes through spatial analysis and genetics. *Marine Mammal Science* 19:502–514.
- Waring, G.T., E. Josephson, K. Maze-Foley, and P.E. Rosel, editors. 2015. *U.S. Atlantic and Gulf of Mexico Marine Mammal Stock Assessments 2014.* NOAA Technical Memorandum NMFS-NEFSC-231. National Marine Fisheries Service, Northeast Fisheries Science Center, Woods Hole, Massachusetts.

DoN Aerial Surveys for Protected Marine Species in the Jacksonville OPAREA: 2017 Annual Progress Report.
This page intentionally left blank.



Aerial Survey Data Sheet



AERIAL SURVEY DATA SHEET


	Append	ix A						AL	KIAI	_ 50	KVE	Y DA	IAS	SHEE					
Date:				Obser	rver Si	de:			2 6		GPS#	·		i				Page_	of
Pilot/Co-	Pilot_	_		_	_	Obse	rvers L	eft/Ri	ght:		_				Hobbs	s:			
Time	Waypoint #	Event	Heading	Track#	Observer R / L	Visibility	BSS	Cloud	Glare L	Glare R	Vertical Angle	Horizontal degree	Sighting Cue	Species	Reliability	Min #	Max #	Best Est	Comments
		ī																	
	<u> </u>																		

DoN | Aerial Surveys for Protected Marine Species in the Jacksonville OPAREA: 2017 Annual Progress Report.

This page intentionally left blank.

В

Event Codes and Species List



Codes for Variables on USWTR Aerial Survey Data Sheet

Date: Month, Day, Year Track#: opportunistic track line=99

Event:

1.1 = On effort/on track 2.0 = Sighting-breaking track/off effort (real time)

1.2 = Off effort 2.3 = Vessel sighting

3.1 = Change in environmental conditions 2.4 = Sighting of marine mammal (real location)

2.41 = Location of Sighting Cue, No Animals sighted

10.0 = Opportunistic sighting(s) 2.42 = Break from sighting

PF = Preflight XB = Cross Beach 2.7 = Sighting of sea turtle (real location)

WU = Wheels Up 2.8 = Sighting of large vessel (Military, commercial,

WD = Wheels Down etc.

TE = Transit Leg on Effort 2.9 = Unidentified sighting, requires comments

Confidence of cue

1 = definite

2 = probable

3 = possible/unsure

Beaufort Sea State:

0 = slick, calm, mirror-like

1 = small waves

2 = whitecaps 0-33%, waves 1-2 feet

3 = whitecaps 33-50%, waves 2-3 feet

4 = whitecaps 50-65%, waves 3-5 feet

5 = whitecaps > 65%, waves > 5 feet

6 = too rough too survey

Cloud Cover:

01 = clear

02 = partly cloudy

03 = continuous layer of clouds

04 = rain

05 = haze

99 = other, requires comments

Glare

0 = No glare 1 = 0-25 %2 = 25 -50 % 3 = >50%

Visibility:

1 = clear to horizon

2 = half the distance to the horizon

3 = less than half the distance to the horizon

Sighting Cues:

1 = Blow

2 = Splash

3 = Body Part 4 = Breach

5 = Other (needs comments)


Vertical Angle is given in rough increments of 20 degrees with 1 being directly on the trackline and 4 being anything outside of survey wide to horizon

Horizontal Angle is given assuming the nose of the plane is 0 degrees and directly off the wing is 90 degrees – measurements are taken from 1-180 on each side of the plane.

		Species Co.		
Common Name	Scientific Name	Species Code		
Cetaceans	Eubalama alasialia	Egl		
North Atlantic right whale Minke whale	Eubalaena glacialis	Bac		
	Balaenoptera acutorostrata	Bbo		
sei whale	Balaenoptera borealis			
in whale	Balaenoptera physalus	Bph		
Brydes whale	Balaenoptera edeni	Bed		
numpback whale	Megaptera novaeangliae	Mno		
midentified balaenopterid	Family Balaenopteridae	BALA		
sperm whale	Physeter macrocephalus	Pma		
bygmy sperm whale	Kogia breviceps	Kbr		
lwarf sperm whale	Kogia sima	Ksi		
midentified Kogia	Kogia spp.	KOGI		
Northern bottlenose whale	Hyperoodon ampullatus	Ham		
Cuvier's beaked whale	Ziphius cavirostris	Zca		
Mesoplodon beaked whale	Genus Mesoplodon	MESO		
nidentified beaked whale	Family Ziphiidae	ZIPH		
narbor porpoise	Phocoena phocoena	Pph		
iller whale	Orcinus orca	Oor		
nelon-headed whale	Peponocephala electra	Pel		
ygmy killer whale	Feresa attenuata	Fat		
alse killer whale	P seudorca crassidens	Per		
Risso's dolphin	Grampus griseus	Ggr		
ong-finned pilot whale	Globicephala melas	Gme		
hort-finned pilot whale	Globicephala macrorhynchus	Gma		
unidentified pilot whale	Genus Globicephala	GLOB		
rough-toothed dolphin	Steno bre danensis	Sbr		
Atlantic white-sided dolphin	Lagenorhynchus acutus	Lac		
Fraser's dolphin	Lagenor hynchus actuus Lagenodelphis hosei	Lho		
common dolphin	Delphinus delphis	Dde		
oottlenose dolphin	Tursiops truncatus	Ttr		
spotted dolphin	Stenella frontalis	Sfr		
striped dolphin	Stenella coeruleoalba	Sco		
spinner dolphin	Stenella longirostris	Scl		
midentified Stenella	Genus Stenella	STEN		
unidentified delphinid	Family <i>Delphinidae</i>	DELP		
ınidentified cetacean		CETA		
Pinnipeds				
ray seal	Halichoerus grypus	Hgr		
narbor seal	Phoca vitulina	Pvi		
narp seal	Phoca groenlandica	Pgr		
nooded seal	Cystophora cristata	Cer		
nidentified phocid	Family Phocidae	PHOC		
ea Turtles				
oggerhead	Caretta caretta	Cca		
eatherback	Dermochelys coriacea	Deo		
	Chelonia mydas			
green		Cmy		
Kemp's ridley	Lepidochelys kempii	Lke		
nawksbill	Eretmochelys imbricata	Eim		
unidentified sea turtle		TURT		
Other interesting sightings				
ocean sunfish	Mola mola	Mmo		
basking shark	Cetorhinus maximus	Cma		
		0.0000000000000000000000000000000000000		
whale shark manta ray	Rhincodon typus	Rty		
пятня ГЯУ	Manta birostris	Mbi		
cownose rays	Rhinoptera bonasus	Rbo		

C

Notes on Sighting Summary Sheets



The Sighting Summary Sheet

The Sighting Summary, adapted from the Sighting Data Sheet used in the field, integrates data gathered in the field with results from lab analyses to provide a full summary of each marine mammal sighting (note – this sheet only deals with marine mammal sightings). A Sighting Summary is to be completed for all sightings, including sightings made while off-effort during transits between survey legs, as well as sighting cues that never led to a sighting that was relocated.

The Sighting Summary sheet is broken into four sections; "Initial Sighting on Track", "Time and Position of Sighting", "Final Time and Position of Sighting", and "Behavior and Additional Comments". Each section and sub-heading will be detailed below.

Initial Sighting on Track

Time: The time the "break track" GPS way-point was taken.

WP#: GPS way-point number of the break track.

Lat/Long: The latitude and longitude associated with the break track way-point.

Track Line: The track line surveyed when the sighting was made.

On/Off Effort: Whether the sighting was made during an active survey track line (*i.e.* on effort) or during transit BETWEEN track lines (*i.e.* off effort). Sightings made during off effort transit to and from the range are NOT included in the sighting summaries.

Sighting Cue: Whether the initial sighting was a splash, a breach or body part.

Vertical Angle: Vertical "angle" between 1 and 4, the lower edge of view ("1") to the horizon ("4"). A subjective and relative measure of how far away from the track line the initial sighting occurred.

Horizontal Bearing in Degrees: The horizontal degrees from front to back (0 to 180) at which the sighting occurred.

Observer: Three lettered initial of the observer who made the sighting.

Observer Side: On which side of the plane in the direction of travel the sighting occurred.

Time and Position of Sighting

Time: The time the GPS way-point was taken while relocating animals and circling above.

WP#: GPS way-point number of the sighting.

Lat/Long: The latitude and longitude associated with the way point obtained while circling over animals.

Beaufort Sea State: The sea state observed during the sighting.

Species: Scientific binomial name of the marine mammal species involved in the sighting. When species identity could not be established unequivocally, the next higher taxonomic level to which identity could be established was used. If a cetacean was identified as a dolphin but images obtained during the encounter were not sufficient to establish species ID, the designation "unidentified delphinid" or "*T. truncatus/S. frontalis*" is used. If the animal could be ID'd as a cetacean only, then "unidentified cetacean" is used. If a large body was observed but it could not be established whether a cetacean, fish/shark or turtle was involved in the sighting, the designation "unidentified marine vertebrate" is used.

Criteria used to identify species: Which species specific diagnostic features were used in classifying a sighting to species (see information on diagnosis of species).

Best images used for species ID: The images obtained during the sighting that best displayed the features used to establish species.

Numbers (Low/ High/ Best): Low, high, and best estimate of number of animals involved in the sighting.

Calves observed? Whether any calves were observed during the encounter. A conservative measure is used, in that only animals roughly half the size of the associated larger animal (the presumed mother) are designated as calves.

Calculated Distance from Track Line: The distances between the break track waypoint (2.0) and the initial position of each sighting (2.4) is calculated using the online software Scripts Movable

Type (http://www.movable-type.co.uk/scripts/latlong.html). Since there is a bias in estimating the location of a group of mobile marine mammals from a fast moving airplane, the distances calculated between break track and sighting are rounded to 0.1 km.

Photographer: Three lettered initials of observer seated in the right camera seat.

Card #: Memory card on which the photos from the particular sighting was made.

Frame Numbers: Starting and ending frame number.

Spacer: Image used to separate sighting to clarify when one sighting ends and the next begins. Image typically of interior of plane or a 45 degree angle shot of the horizon. If taking a shot of the interior of the plane, put the camera focus setting on "manual", take the picture, then immediately set it back to "automatic".

Final Time and Position of Sighting


Time: WP#: Lat: Long: Calculated Distance traveled: → see section above.

Behavior and Additional Comments

Any behavioral notes obtained during the sighting (*e.g.* group formation, relative travel speed, feeding events or presumed copulation attempts, presence of other cetaceans or sharks in or around the animal(s) in the sighting, interaction with inanimate objects such marine debris). This section also includes notes on altitude of the survey plane during the encounter as well as any indications (or lack thereof) of the animal(s) reacting to the presence of the plane.



Sighting Summary Sheets



Wednesday, February 1, 2017 Sighting~#~~1

Initial sight	ing on Tra	ck					
Time: 10:2	WP#:	9	Lat:	30.159114	Long: _	-79.52	6355
Vertical Ang	gle:1	Horizo	ntal Bearing	g in Degrees:	90 Sight	ing Cue:	Body
On/Off Effo			rackline:		Beaufort Sea		
Observer:				le: Right			
Actual Time			ghting				
Time: 10:36	WP#:	10	Lat:	30.153988	Long:	-79.50	4374
Species:Balae	noptera acut	orostrata		Numbers (I	Low/High/Be	st): 1	/1/1
Features use	d in Specie	s ID: Lon	g fusiform sha	ape, smaller bod	ly size, white str	ipe on pec	toral fins
	1						3,4
Representati	ve images i	ised for S	Species ID:		NA		
Photographe	r: Erin	Frame	numbers:	NA	Spa	cer:	NA
Calculated d							
Final Time							
Time: NA			Lat:	NA	Longi	N/	Δ
				NA NA	Long: _	INA	
Calculated I				NA	_		
Behavior ar	d Addition	ial Com	ments				
Animal was not relocated after the initial observation. Animal appear to be a sub-adult based on its size							
			1, 2017 Sigh	nting # 2			
Initial sight	ing on Tra	ck					
Time: 12:08	WP#:	25	Lat:	30.556617	Long:	-79.43	0659
Vertical Ang	gle: 1	Horizo	ntal Bearing	g in Degrees:	90 Sight	ing Cue:	Body
On/Off Effo			rackline:		Beaufort Sea		
Observer:			Observer sid	le: Right			
Actual Time		(a) (a) (a) (a) (a)					
			0 0	20 550070	Longi	70.42	FF02
Time: 12:18			Lat:			(4)	
Species:Unid			11 1 2 1 1 1 1	The second secon	Low/High/Be		
	a in Specie	S ID: Sma	ali bodied doi	phins surfacing	for breaths, tall	movement	s up and
down. Downsoutsti	!	d f (Cassiss ID.		NIA		
Representati				NIA	NA C		NIA
Photographe			numbers:	NA	Spa	icer:	NA
Calculated d	istance froi	n Trackii	ine:	0.79 km			
Final Time	and Positio	on of Sig	hting				
Time: NA	WP#:	NA	Lat:	NA	Long: _	N	4
Calculated D	oistance Tra	iveled:	١	NΑ			
Behavior ar	d Addition	al Com	ments				
				hted after initial	observation T	iaht aroun	of animals
with no directi			oup not resign	inca arter initial	ODSCIVACION, I	girt group	or arminais
with no directi	on or davera	pparent,					

Wednesday, February 1, 2017 Sighting~#~~3

Initial sighting on Track								
Time: 14:49 WP#: 35 Lat: 30.366776 Long: -80.350509								
Vertical Angle: 2 Horizontal Bearing in Degrees: 90 Sighting Cue: Splash								
On/Off Effort: On Trackline: 7 Beaufort Sea State: 2								
Observer:Erin Observer side:Right								
Actual Time and Position of Sighting								
Time: 14:50 WP#: 36 Lat: 30.355466 Long: -80.349652								
Species: Stenella frontalis Numbers (Low/High/Best): 46 / 48 / 48								
Features used in Species ID: White tip to rostrum, heavy spotting pattern across body, alternating light and dark pattern.								
Representative images used for Species ID: 6879, 6889, 6897								
Photographer: Erin Frame numbers: 6867 - 6908 Spacer: 6909								
Calculated distance from Trackline: 1.26 km								
Final Time and Position of Sighting								
Time: 14:55 WP#: 37 Lat: 30.361492 Long: -80.355038								
Calculated Distance Traveled: 0.73 km								
Behavior and Additional Comments								
Three or more groups splashin at the surface, some running, then scattered into pairs.								
Wadaaday Fahmand 2047 Cialdina # 4								
Wednesday, February 1, 2017 Sighting # 4								
Initial sighting on Track Time: 15:33 WP#: 45 Lat: 30.432951 Long: -80.465147								
Vertical Angle: 2 Horizontal Bearing in Degrees: 90 Sighting Cue: Splash On/Off Effort: On Trackline: 8 Beaufort Sea State: 2								
Observer: Ryan Observer side: Left								
Actual Time and Position of Sighting								
Time: 15:34 WP#: 46 Lat: 30.428749 Long: -80.463202								
Species: Tursiops truncatus Numbers (Low/High/Best): 3/3/3								
Features used in Species ID: Robust body appearance, uniform gray body coloration.								
Representative images used for Species ID: 6914, 6927								
Photographer: Erin Frame numbers: 6910 - 6929 Spacer: 6930-31								
Calculated distance from Trackline: 0.50 km								
Final Time and Position of Sighting								
Time: 15:35 WP#: 47 Lat: 30.430205 Long: -80.459934								
Calculated Distance Traveled: 0.35 km								
Behavior and Additional Comments								
A pair and a lone individual traveling slowly.								

Wednesday, February 1, 2017 Sighting~#~~5

Initial sighting on Trac	ek			
Time: 15:55 WP#:	54	30.500375	Long:	-80.341349
Vertical Angle: 2		ring in Degrees:	90 Sighting	g Cue: Splash
On/Off Effort: On		e:9	Beaufort Sea S	tate: 2
Observer: Ryan	Observer	side: Left		
Actual Time and Posit	ion of Sighting			
Time: <u>15:59</u> WP#:	- AL VOLTACO			
Species: Tursiops truncatus		Numbers (I	Low/High/Best):	3/3/3
Features used in Species	s ID: Robust body,	uniform gray colora	ition.	
Dammagantativa imagaga	and for Charles	ID.	6934	
Representative images uphotographer:Erin				r: 6947
Calculated distance from			Space.	
Final Time and Position				
Time: 16:00 WP#:		30 4000606	Longe	-80.329260
Calculated Distance Tra			Long	00.525200
		1130 11.11	-	
Behavior and Addition A group of three animals clo		cubcurfaco traval		
A group of three animals cic	ise together, lots of	subsurface travel.		
Wednesday, F	ebruary 1, 2017 ${ m S}$	sighting # 6		
Initial sighting on Trac	ek			
Time: <u>16:30</u> WP#:			Long:	
Vertical Angle: 2				
On/Off Effort: On		2: 10	Beaufort Sea S	tate: 2
Observer: Ryan	Observer	side: Left	_	
Actual Time and Posit				
Time: 16:36 WP#:	64		_ ~ ~ _	
Species: Stenella frontalis	m	and communication and and	Low/High/Best):	20 / 25 / 22
Features used in Species	S ID: Heavily spott	ed animals, white tip	os to the rostrum.	
Representative images u	used for Creains	ID.	6049 6053 6009	2
Photographer: Erin	Frame number		6948, 6953, 6998 02 Space	
Calculated distance from	AND REPORTED FOR STREET STREET	1.51 km	Space	7005
	S 1895			
Final Time and Position Time: 16:36 WP#:		20.564260	Lange	00 221660
Time: <u>16:36</u> WP#: Calculated Distance Tra		30.564269 0.42 km	Long:	-80.221669
		U,4Z NIII		
Behavior and Addition	al Comments			
Two groups.				

Thursday, February 2, 2017 Sighting # 1

Initial sighting on Track
Time: 9:16 WP#: 3 Lat: 29.966350 Long: -80.427340
Vertical Angle: 1 Horizontal Bearing in Degrees: 100 Sighting Cue: Body
On/Off Effort: On Trackline: 1 Beaufort Sea State: 2
Observer:Erin Observer side:Left
Actual Time and Position of Sighting
Time: 9:21 WP#: 4 Lat: 29.974803 Long: -80.435557
Species: Tursiops truncatus Numbers (Low/High/Best): 9/12/10
Features used in Species ID: Uniform gray, robust
Representative images used for Species ID:
Photographer: Ryan Frame numbers: 7004 - 7016 Spacer: 7017
Calculated distance from Trackline: 1.23 km
Final Time and Position of Sighting
Time: 9;26 WP#: 5 Lat: 29.969710 Long: -80.434734
Calculated Distance Traveled: 0.57 km
Behavior and Additional Comments
Scattered in a wide area
Thursday, February 2, 2017 Sighting # 2
Initial sighting on Track
Time: 10:20 WP#: 18 Lat: 30.100760 Long: -80.534817 Vertical Angle: 1 Horizontal Bearing in Degrees: 90 Sighting Cue: Body
Vertical Angle: 1 Horizontal Bearing in Degrees: 90 Sighting Cue: Body On/Off Effort: On Trackline: 3 Beaufort Sea State: 2
Observer: Erin Observer side: Left
Actual Time and Position of Sighting
Time: 10:21 WP#: 19 Lat: 30.101763 Long: -80.540000
Species: Stenella frontalis Numbers (Low/High/Best): 13/18/16
Features used in Species ID: Alternating light and dark pattern down body, spotting, white tip on
rostrum
Representative images used for Species ID: 7035, 7054
Photographer: Ryan Frame numbers: 7018 - 7054 Spacer: 7055
Calculated distance from Trackline: 0.51 km
Final Time and Position of Sighting
Time: 10:24 WP#: 20 Lat: 30.103522 Long: -80.542578
Calculated Distance Traveled: 0.32 km
Behavior and Additional Comments
Tight group, dispersed when we flew over, slow travel

Thursday, February 2, 2017 Sighting~#~~3

Initial sighting on Track
Time: 11:35 WP#: 36 Lat: 30.233361 Long: -80.508865
Vertical Angle: 2 Horizontal Bearing in Degrees: 90 Sighting Cue: Body
On/Off Effort: On Trackline: 5 Beaufort Sea State: 2
Observer: Erin Observer side: Left
Actual Time and Position of Sighting
Time: 11:36 WP#: 37 Lat: 30.238162 Long: -80.509190
Species: Stenella frontalis Numbers (Low/High/Best): 60/90/75
Features used in Species ID: Alternating light and dark pattern down body, spotting, white tip on
Representative images used for Species ID: 7144
Photographer: Ryan Frame numbers: 7141 - 7181 Spacer: 7182
Calculated distance from Trackline: 0.53 km
Final Time and Position of Sighting
Time: 11:39 WP#: 38 Lat: 30.240731 Long: -80.502873
Calculated Distance Traveled: 0.67 km
Behavior and Additional Comments
Multiple groups, fast travel
Thursday Fahruani 2 2017 Ciallain a # A
Thursday, February 2, 2017 Sighting # 4
Initial sighting on Track Time: 11:57 WP#: 41 Lat: 30.233078 Long: -79.823415
Vertical Angle: 1 Horizontal Bearing in Degrees: 90 Sighting Cue: Body
On/Off Effort: On Trackline: 5 Beaufort Sea State: 3
Observer: Erin Observer side: Left
Actual Time and Position of Sighting
Time: 12:00 WP#: 42 Lat: 30.240533 Long: -79.824773
Species: Balaenoptera acutorostrata Numbers (Low/High/Best): 2/2/2
Features used in Species ID: Black body, white across pectorals
Representative images used for Species ID: 7302,7347,7393
Photographer: Ryan Frame numbers: 7183 - 7415 Spacer: 7416
Calculated distance from Trackline: 0.84 km
Final Time and Position of Sighting
Time: 12:15 WP#: 43 Lat: 30.253487 Long: -79.805127
Calculated Distance Traveled: 2.37 km
Behavior and Additional Comments
Mom/calf were swimming together with calf in echelon position most of the time. Mom would dive a
little deeper and calf would come to the surface to take a breath.

Initial sighting on Track
Time: 9:43 WP#: 6 Lat: 30.028020 Long: -79.629867
Vertical Angle: 1 Horizontal Bearing in Degrees: 90 Sighting Cue: Body
On/Off Effort: On Trackline: 2 off Beaufort Sea State: 2
Observer: Erin Observer side: Left
Actual Time and Position of Sighting
Time: 9:44 WP#: 7 Lat: 30.019788 Long: -79.628150
Species: Globicephala macrorhynchus Numbers (Low/High/Best): 4/4/4
Features used in Species ID: Dark body, blunt head, short pectorals
D 10 G 1 D 227 220
Representative images used for Species ID: 327,330
Photographer: Ryan Frame numbers: 320 - 336 Spacer: 337 Calculated distance from Trackline: 0.93 km
Final Time and Position of Sighting
Time: 9:49 WP#: 8 Lat: 30.023156 Long: -79.607030
Calculated Distance Traveled: 2.07 km
Behavior and Additional Comments
Slow subsurface travel north, spread out. Final position not accurate due to loss of satellite reception
Tuesday, May 9, 2017 Sighting # 2
Initial sighting on Track
Time: 9:59 WP#: 12 Lat: 30.099245 Long: -79.718496
Vertical Angle: 2 Horizontal Bearing in Degrees: 90 Sighting Cue: Body
On/Off Effort: On Trackline: 3 off Beaufort Sea State: 2
Observer: Ryan Observer side: Right
Actual Time and Position of Sighting
Time: 10:01 WP#: 13 Lat: 30.093847 Long: -79.714132
Species: Globicephala macrorhynchus Numbers (Low/High/Best): 1/1/1
Features used in Species ID: Dark body, blunt head, short pectorals
Representative images used for Species ID: 343
Photographer: Ryan Frame numbers: 338 - 346 Spacer: 347
Calculated distance from Trackline: 0.73 km
Final Time and Position of Sighting
Time: 10:02 WP#: 14 Lat: 30.094325 Long: -79.719218
Calculated Distance Traveled: 0.49 km
Behavior and Additional Comments
Slow travel on the surface and subsurface

π 3
Initial sighting on Track
Time: 10:34 WP#: 20 Lat: 30.229416 Long: -79.804532
Vertical Angle: 1 Horizontal Bearing in Degrees: 90 Sighting Cue: Body
On/Off Effort: Off Trackline: Beaufort Sea State: 2
Observer:Erin Observer side:Left
Actual Time and Position of Sighting
Time: 10:39 WP#: 21 Lat: 30.233258 Long: -79.799679
Species: Globicephala macrorhynchus Numbers (Low/High/Best): 3/3/3
Features used in Species ID: Dark body, blunt head, short pectorals
Representative images used for Species ID: 348
Photographer: Ryan Frame numbers: 348 - 358 Spacer: 359
Calculated distance from Trackline: 0.63 km
Final Time and Position of Sighting
Time: 10:40 WP#: 22 Lat: 30.233273 Long: -79.804778
Calculated Distance Traveled: 0.49 km
Behavior and Additional Comments
Denavior and Additional Comments
Tuesday, May 9, 2017 Sighting # 4
Initial sighting on Track
Time: 10:45 WP#: 24 Lat: 30.229083 Long: -79.605404
Vertical Angle: 1 Horizontal Bearing in Degrees: 90 Sighting Cue: Body
On/Off Effort: On Trackline: 5 off Beaufort Sea State: 2
Observer: Erin Observer side: Left
Actual Time and Position of Sighting
Time: 10:47 WP#: 25 Lat: 30.235394 Long: -79.604733
Species: Globicephala macrorhynchus Numbers (Low/High/Best): 10/15/12
Features used in Species ID: Dark body, blunt head, short pectorals
Representative images used for Species ID: 360, 367
Photographer: Ryan Frame numbers: 360 - 372 Spacer: 373
Calculated distance from Trackline: 0.70 km
Final Time and Position of Sighting
Time: 10:47 WP#: 26 Lat: 30.231830 Long: -79.605552
Calculated Distance Traveled: 0.40 km
Behavior and Additional Comments
Slow travel, spread out

Initial sighting on Track
Time: 11:07 WP#: 31 Lat: 30.293915 Long: -79.703225
Vertical Angle: 1 Horizontal Bearing in Degrees: 90 Sighting Cue: Body
On/Off Effort: On Trackline: 6 off Beaufort Sea State: 2
Observer: Ryan Observer side: Right
Actual Time and Position of Sighting
Time: 11:09 WP#: 32 Lat: 30.292144 Long: -79.694624
Species: Globicephala macrorhynchus Numbers (Low/High/Best): 3/3/3
Features used in Species ID: Dark body, blunt head, short pectorals
Representative images used for Species ID: 376
Photographer: Ryan Frame numbers: 374 - 380 Spacer: 381
Calculated distance from Trackline: 0.85 km
Final Time and Position of Sighting
Time: 11:10 WP#: 33 Lat: 30.296773 Long: -79.700256
Calculated Distance Traveled: 0.75 km
Behavior and Additional Comments
Spread out, traveling
Tuesday May 9 2017 Sighting # 6
Tuesday, May 9, 2017 Sighting # 6
Initial sighting on Track Time: 11:21 WP#: 37 Lat: 30.362338 Long: -79.588483
Time: 11:21 WP#: 37 Lat: 30.362338 Long: -79.588483 Vertical Angle: 2 Horizontal Bearing in Degrees: 90 Sighting Cue: Splash
On/Off Effort: On Trackline: 7 off Beaufort Sea State: 2
Observer: Erin Observer side: Left
Actual Time and Position of Sighting
Time: 11:25 WP#: 38 Lat: 30.373306 Long: -79.591869 Species: Globicephala macrorhynchus Numbers (Low/High/Best): 7/7/7
Features used in Species ID: Dark body, blunt head, short pectorals
Toutares used in Species ID. Danksbury, static feed at since peetidials
Representative images used for Species ID: 383, 386
Photographer: Ryan Frame numbers: 382 - 388 Spacer: 389
Calculated distance from Trackline: 1.26 km
Final Time and Position of Sighting
Time: 11:26 WP#: 39 Lat: 30.382733 Long: -79.590292
Calculated Distance Traveled: 1.06 km
Behavior and Additional Comments
2 groups, spread out
2 groups, spread out
2 groups, spread out

Initial sighting on Track
Time: 11:55 WP#: 45 Lat: 30.494435 Long: -79.598486
Vertical Angle: 3 Horizontal Bearing in Degrees: 90 Sighting Cue: Body
On/Off Effort: On Trackline: 9 off Beaufort Sea State: 2
Observer: Ryan Observer side: Right
Actual Time and Position of Sighting
Time: 11:56 WP#: 46 Lat: 30.485271 Long: -79.603381
Species: Tursiops truncatus Numbers (Low/High/Best): 18/25/20
Features used in Species ID: Uniform gray, robust, white peduncle
Representative images used for Species ID: 391,409
Photographer: Ryan Frame numbers: 390 - 420 Spacer: 421
Calculated distance from Trackline: 1.12 km
Final Time and Position of Sighting
Time: 11:58 WP#: 47 Lat: 30.485641 Long: -79.600863
Calculated Distance Traveled: 0.25 km
Behavior and Additional Comments
Slow travel south just below the surface
Slow traver south just below the surface
T N 0 0047 G' 14' // 0
ruesday, May 9, 2017 Signting # 8
Tuesday, May 9, 2017 Sighting # 8 Initial sighting on Track
Initial sighting on Track
Initial sighting on Track Time:12:18
Initial sighting on TrackTime:12:18WP#:51Lat:30.561560Long:-79.689358Vertical Angle:3Horizontal Bearing in Degrees:60Sighting Cue:Splash
Initial sighting on TrackTime:12:18WP#:51Lat:30.561560Long:-79.689358Vertical Angle:3Horizontal Bearing in Degrees:60Sighting Cue:SplashOn/Off Effort:OnTrackline:10 offBeaufort Sea State:2
Initial sighting on Track Time: 12:18 WP#: 51 Lat: 30.561560 Long: -79.689358 Vertical Angle: 3 Horizontal Bearing in Degrees: 60 Sighting Cue: Splash On/Off Effort: On Trackline: 10 off Beaufort Sea State: 2 Observer: Ryan Observer side: Right
Initial sighting on Track Time: 12:18 WP#: 51 Lat: 30.561560 Long: -79.689358 Vertical Angle: 3 Horizontal Bearing in Degrees: 60 Sighting Cue: Splash On/Off Effort: On Trackline: 10 off Beaufort Sea State: 2 Observer: Ryan Observer side: Right Actual Time and Position of Sighting
Initial sighting on Track Time: 12:18 WP#: 51 Lat: 30.561560 Long: -79.689358 Vertical Angle: 3 Horizontal Bearing in Degrees: 60 Sighting Cue: Splash On/Off Effort: On Trackline: 10 off Beaufort Sea State: 2 Observer: Ryan Observer side: Right Actual Time and Position of Sighting Time: 12:18 WP#: 52 Lat: 30.573200 Long: -79.696373
Initial sighting on Track Time: 12:18 WP#: 51 Lat: 30.561560 Long: -79.689358 Vertical Angle: 3 Horizontal Bearing in Degrees: 60 Sighting Cue: Splash On/Off Effort: On Trackline: 10 off Beaufort Sea State: 2 Observer: Ryan Observer side: Right Actual Time and Position of Sighting Time: 12:18 WP#: 52 Lat: 30.573200 Long: -79.696373 Species: Physeter macrocephalus Numbers (Low/High/Best): 1/1/1
Initial sighting on Track Time: 12:18 WP#: 51 Lat: 30.561560 Long: -79.689358 Vertical Angle: 3 Horizontal Bearing in Degrees: 60 Sighting Cue: Splash On/Off Effort: On Trackline: 10 off Beaufort Sea State: 2 Observer: Ryan Observer side: Right Actual Time and Position of Sighting Time: 12:18 WP#: 52 Lat: 30.573200 Long: -79.696373
Initial sighting on Track Time: 12:18 WP#: 51 Lat: 30.561560 Long: -79.689358 Vertical Angle: 3 Horizontal Bearing in Degrees: 60 Sighting Cue: Splash On/Off Effort: On Trackline: 10 off Beaufort Sea State: 2 Observer: Ryan Observer side: Right Actual Time and Position of Sighting Time: 12:18 WP#: 52 Lat: 30.573200 Long: -79.696373 Species: Physeter macrocephalus Features used in Species ID: Robust, blunt melon, forward blow
Initial sighting on Track Time: 12:18 WP#: 51 Lat: 30.561560 Long: -79.689358 Vertical Angle: 3 Horizontal Bearing in Degrees: 60 Sighting Cue: Splash On/Off Effort: On Trackline: 10 off Beaufort Sea State: 2 Observer: Ryan Observer side: Right Actual Time and Position of Sighting Time: 12:18 WP#: 52 Lat: 30.573200 Long: -79.696373 Species: Physeter macrocephalus Numbers (Low/High/Best): 1/1/1 Features used in Species ID: Robust, blunt melon, forward blow Representative images used for Species ID: 422, 424
Initial sighting on Track Time: 12:18 WP#: 51 Lat: 30.561560 Long: -79.689358 Vertical Angle: 3 Horizontal Bearing in Degrees: 60 Sighting Cue: Splash On/Off Effort: On Trackline: 10 off Beaufort Sea State: 2 Observer: Ryan Observer side: Right Actual Time and Position of Sighting Time: 12:18 WP#: 52 Lat: 30.573200 Long: -79.696373 Species: Physeter macrocephalus Numbers (Low/High/Best): 1/1/1 Features used in Species ID: Robust, blunt melon, forward blow Representative images used for Species ID: 422, 424 Photographer: Ryan Frame numbers: 422-428 Spacer: 429
Initial sighting on Track Time: 12:18 WP#: 51 Lat: 30.561560 Long: -79.689358 Vertical Angle: 3 Horizontal Bearing in Degrees: 60 Sighting Cue: Splash On/Off Effort: On Trackline: 10 off Beaufort Sea State: 2 Observer: Ryan Observer side: Right Actual Time and Position of Sighting Time: 12:18 WP#: 52 Lat: 30.573200 Long: -79.696373 Species: Physeter macrocephalus Features used in Species ID: Robust, blunt melon, forward blow Representative images used for Species ID: 422, 424 Photographer: Ryan Frame numbers: 422 - 428 Spacer: 429 Calculated distance from Trackline: 1.46 km
Initial sighting on Track Time: 12:18 WP#: 51 Lat: 30.561560 Long: -79.689358 Vertical Angle: 3 Horizontal Bearing in Degrees: 60 Sighting Cue: Splash On/Off Effort: On Trackline: 10 off Beaufort Sea State: 2 Observer: Ryan Observer side: Right Actual Time and Position of Sighting Time: 12:18 WP#: 52 Lat: 30.573200 Long: -79.696373 Species: Physeter macrocephalus Numbers (Low/High/Best): 1/1/1 Features used in Species ID: Robust, blunt melon, forward blow Representative images used for Species ID: 422, 424 Photographer: Ryan Frame numbers: 422 - 428 Spacer: 429 Calculated distance from Trackline: 1.46 km Final Time and Position of Sighting
Initial sighting on Track Time: 12:18 WP#: 51 Lat: 30.561560 Long: -79.689358 Vertical Angle: 3 Horizontal Bearing in Degrees: 60 Sighting Cue: Splash On/Off Effort: On Trackline: 10 off Beaufort Sea State: 2 Observer: Ryan Observer side: Right Actual Time and Position of Sighting Time: 12:18 WP#: 52 Lat: 30.573200 Long: -79.696373 Species: Physeter macrocephalus Features used in Species ID: Robust, blunt melon, forward blow Representative images used for Species ID: 422, 424 Photographer: Ryan Frame numbers: 422 - 428 Spacer: 429 Calculated distance from Trackline: 1.46 km
Initial sighting on Track Time: 12:18
Initial sighting on Track Time: 12:18 WP#: 51 Lat: 30.561560 Long: -79.689358 Vertical Angle: 3 Horizontal Bearing in Degrees: 60 Sighting Cue: Splash On/Off Effort: On Trackline: 10 off Beaufort Sea State: 2 Observer: Ryan Observer side: Right Actual Time and Position of Sighting Time: 12:18 WP#: 52 Lat: 30.573200 Long: -79.696373 Species: Physeter macrocephalus Numbers (Low/High/Best): 1/1/1 Features used in Species ID: Robust, blunt melon, forward blow Representative images used for Species ID: 422, 424 Photographer: Ryan Frame numbers: 422 - 428 Spacer: 429 Calculated distance from Trackline: 1.46 km Final Time and Position of Sighting Time: 12:22 WP#: 53 Lat: 30.575052 Long: -79.693868 Calculated Distance Traveled: 0.32 km Behavior and Additional Comments
Initial sighting on Track Time: 12:18 WP#: 51 Lat: 30.561560 Long: -79.689358 Vertical Angle: 3 Horizontal Bearing in Degrees: 60 Sighting Cue: Splash On/Off Effort: On Trackline: 10 off Beaufort Sea State: 2 Observer: Ryan Observer side: Right Actual Time and Position of Sighting Time: 12:18 WP#: 52 Lat: 30.573200 Long: -79.696373 Species: Physeter macrocephalus Numbers (Low/High/Best): 1/1/1 Features used in Species ID: Robust, blunt melon, forward blow Representative images used for Species ID: 422, 424 Photographer: Ryan Frame numbers: 422 - 428 Spacer: 429 Calculated distance from Trackline: 1.46 km Final Time and Position of Sighting Time: 12:22 WP#: 53 Lat: 30.575052 Long: -79.693868 Calculated Distance Traveled: 0.32 km
Initial sighting on Track Time: 12:18 WP#: 51 Lat: 30.561560 Long: -79.689358 Vertical Angle: 3 Horizontal Bearing in Degrees: 60 Sighting Cue: Splash On/Off Effort: On Trackline: 10 off Beaufort Sea State: 2 Observer: Ryan Observer side: Right Actual Time and Position of Sighting Time: 12:18 WP#: 52 Lat: 30.573200 Long: -79.696373 Species: Physeter macrocephalus Numbers (Low/High/Best): 1/1/1 Features used in Species ID: Robust, blunt melon, forward blow Representative images used for Species ID: 422, 424 Photographer: Ryan Frame numbers: 422 - 428 Spacer: 429 Calculated distance from Trackline: 1.46 km Final Time and Position of Sighting Time: 12:22 WP#: 53 Lat: 30.575052 Long: -79.693868 Calculated Distance Traveled: 0.32 km Behavior and Additional Comments

Initial sighting on Track
Time: 15:13 WP#: 65 Lat: 30.433354 Long: -80.441756
Vertical Angle: 2 Horizontal Bearing in Degrees: 100 Sighting Cue: Body
On/Off Effort: On Trackline: 8 Beaufort Sea State: 3
Observer: Erin Observer side: Left
Actual Time and Position of Sighting
Time: 15:14 WP#: 66 Lat: 30.429150 Long: -80.436419
Species: Stenella frontalis Numbers (Low/High/Best): 30 / 50 / 40
Features used in Species ID: Alternating light and dark pattern down body, spotting
Representative images used for Species ID: 445
Photographer: Ryan Frame numbers: 430 - 453 Spacer: 454 Calculated distance from Trackline: 0.70 km
Final Time and Position of Sighting
Time: 15:17 WP#: 67 Lat: 30.425470 Long: -80.431447
Calculated Distance Traveled: 0.63 km
Behavior and Additional Comments
2 groups milling or traveling slowly
Tuesday May 0, 2017 Cialetina # 10
Tuesday, May 9, 2017 Sighting # 10
Initial sighting on Track
Initial sighting on Track Time: 15:28 WP#: 70 Lat: 30.472982 Long: -80.705305
Initial sighting on TrackTime:15:28WP#:70Lat:30.472982Long:-80.705305Vertical Angle:1Horizontal Bearing in Degrees:90Sighting Cue:Body
Initial sighting on Track Time: 15:28 WP#: 70 Lat: 30.472982 Long: -80.705305 Vertical Angle: 1 Horizontal Bearing in Degrees: 90 Sighting Cue: Body On/Off Effort: Off Trackline: Beaufort Sea State: 3
Initial sighting on Track Time: 15:28 WP#: 70 Lat: 30.472982 Long: -80.705305 Vertical Angle: 1 Horizontal Bearing in Degrees: 90 Sighting Cue: Body On/Off Effort: Off Trackline: Beaufort Sea State: 3 Observer: Ryan Observer side: Right
Initial sighting on Track Time: 15:28 WP#: 70 Lat: 30.472982 Long: -80.705305 Vertical Angle: 1 Horizontal Bearing in Degrees: 90 Sighting Cue: Body On/Off Effort: Off Trackline: Beaufort Sea State: 3 Observer: Ryan Observer side: Right Actual Time and Position of Sighting
Initial sighting on Track Time: 15:28 WP#: 70 Lat: 30.472982 Long: -80.705305 Vertical Angle: 1 Horizontal Bearing in Degrees: 90 Sighting Cue: Body On/Off Effort: Off Trackline: Beaufort Sea State: 3 Observer: Ryan Observer side: Right Actual Time and Position of Sighting Time: 15:29 WP#: 71 Lat: 30.468059 Long: -80.699252
Initial sighting on Track Time: 15:28 WP#: 70 Lat: 30.472982 Long: -80.705305 Vertical Angle: 1 Horizontal Bearing in Degrees: 90 Sighting Cue: Body On/Off Effort: Off Trackline: Beaufort Sea State: 3 Observer: Ryan Observer side: Right Actual Time and Position of Sighting Time: 15:29 WP#: 71 Lat: 30.468059 Long: -80.699252 Species: Stenella frontalis Numbers (Low/High/Best): 12/20/15
Initial sighting on Track Time: 15:28 WP#: 70 Lat: 30.472982 Long: -80.705305 Vertical Angle: 1 Horizontal Bearing in Degrees: 90 Sighting Cue: Body On/Off Effort: Off Trackline: Beaufort Sea State: 3 Observer: Ryan Observer side: Right Actual Time and Position of Sighting Time: 15:29 WP#: 71 Lat: 30.468059 Long: -80.699252
Initial sighting on Track Time: 15:28 WP#: 70 Lat: 30.472982 Long: -80.705305 Vertical Angle: 1 Horizontal Bearing in Degrees: 90 Sighting Cue: Body On/Off Effort: Off Trackline: Beaufort Sea State: 3 Observer: Ryan Observer side: Right Actual Time and Position of Sighting Time: 15:29 WP#: 71 Lat: 30.468059 Long: -80.699252 Species: Stenella frontalis Numbers (Low/High/Best): 12 / 20 / 15 Features used in Species ID: Alternating light and dark pattern down body, spotting
Initial sighting on Track Time: 15:28 WP#: 70 Lat: 30.472982 Long: -80.705305 Vertical Angle: 1 Horizontal Bearing in Degrees: 90 Sighting Cue: Body On/Off Effort: Off Trackline: Beaufort Sea State: 3 Observer: Ryan Observer side: Right Actual Time and Position of Sighting Time: 15:29 WP#: 71 Lat: 30.468059 Long: -80.699252 Species: Stenella frontalis Numbers (Low/High/Best): 12 / 20 / 15 Features used in Species ID: Alternating light and dark pattern down body, spotting
Initial sighting on Track Time: 15:28 WP#: 70 Lat: 30.472982 Long: -80.705305 Vertical Angle: 1 Horizontal Bearing in Degrees: 90 Sighting Cue: Body On/Off Effort: Off Trackline: Beaufort Sea State: 3 Observer: Ryan Observer side: Right Actual Time and Position of Sighting Time: 15:29 WP#: 71 Lat: 30.468059 Long: -80.699252 Species: Stenella frontalis Numbers (Low/High/Best): 12 / 20 / 15 Features used in Species ID: Alternating light and dark pattern down body, spotting
Initial sighting on Track Time: 15:28 WP#: 70 Lat: 30.472982 Long: -80.705305 Vertical Angle: 1 Horizontal Bearing in Degrees: 90 Sighting Cue: Body On/Off Effort: Off Trackline: Beaufort Sea State: 3 Observer: Ryan Observer side: Right Actual Time and Position of Sighting Time: 15:29 WP#: 71 Lat: 30.468059 Long: -80.699252 Species: Stenella frontalis Numbers (Low/High/Best): 12 / 20 / 15 Features used in Species ID: Alternating light and dark pattern down body, spotting Representative images used for Species ID: 465 Photographer: Ryan Frame numbers: 455 - 467 Spacer: 468 Calculated distance from Trackline: 0.80 km
Initial sighting on Track Time: 15:28 WP#: 70 Lat: 30.472982 Long: -80.705305 Vertical Angle: 1 Horizontal Bearing in Degrees: 90 Sighting Cue: Body On/Off Effort: Off Trackline: Beaufort Sea State: 3 Observer: Ryan Observer side: Right Actual Time and Position of Sighting Time: 15:29 WP#: 71 Lat: 30.468059 Long: -80.699252 Species: Stenella frontalis Numbers (Low/High/Best): 12/20/15 Features used in Species ID: Alternating light and dark pattern down body, spotting Representative images used for Species ID: 465 Photographer: Ryan Frame numbers: 455-467 Spacer: 468 Calculated distance from Trackline: 0.80 km Final Time and Position of Sighting
Initial sighting on Track Time: 15:28 WP#: 70 Lat: 30.472982 Long: -80.705305 Vertical Angle: 1 Horizontal Bearing in Degrees: 90 Sighting Cue: Body On/Off Effort: Off Trackline: Beaufort Sea State: 3 Observer: Ryan Observer side: Right Actual Time and Position of Sighting Time: 15:29 WP#: 71 Lat: 30.468059 Long: -80.699252 Species: Stenella frontalis Numbers (Low/High/Best): 12 / 20 / 15 Features used in Species ID: Alternating light and dark pattern down body, spotting Representative images used for Species ID: 465 Photographer: Ryan Frame numbers: 455 - 467 Spacer: 468 Calculated distance from Trackline: 0.80 km Final Time and Position of Sighting Time: 15:31 WP#: 72 Lat: 30.472859 Long: -80.700854
Initial sighting on Track Time: 15:28 WP#: 70 Lat: 30.472982 Long: -80.705305 Vertical Angle: 1 Horizontal Bearing in Degrees: 90 Sighting Cue: Body On/Off Effort: Off Trackline: Beaufort Sea State: 3 Observer: Ryan Observer side: Right Actual Time and Position of Sighting Time: 15:29 WP#: 71 Lat: 30.468059 Long: -80.699252 Species: Stenella frontalis Numbers (Low/High/Best): 12 / 20 / 15 Features used in Species ID: Alternating light and dark pattern down body, spotting Representative images used for Species ID: 465 Photographer: Ryan Frame numbers: 455 - 467 Spacer: 468 Calculated distance from Trackline: 0.80 km Final Time and Position of Sighting Time: 15:31 WP#: 72 Lat: 30.472859 Long: -80.700854 Calculated Distance Traveled: 0.60 km
Initial sighting on Track Time: 15:28 WP#: 70 Lat: 30.472982 Long: -80.705305 Vertical Angle: 1 Horizontal Bearing in Degrees: 90 Sighting Cue: Body On/Off Effort: Off Trackline: Beaufort Sea State: 3 Observer: Ryan Observer side: Right Actual Time and Position of Sighting Time: 15:29 WP#: 71 Lat: 30.468059 Long: -80.699252 Species: Stenella frontalis Numbers (Low/High/Best): 12 / 20 / 15 Features used in Species ID: Alternating light and dark pattern down body, spotting Representative images used for Species ID: 465 Photographer: Ryan Frame numbers: 455 - 467 Spacer: 468 Calculated distance from Trackline: 0.80 km Final Time and Position of Sighting Time: 15:31 WP#: 72 Lat: 30.472859 Long: -80.700854 Calculated Distance Traveled: 0.60 km Behavior and Additional Comments
Initial sighting on Track Time: 15:28 WP#: 70 Lat: 30.472982 Long: -80.705305 Vertical Angle: 1 Horizontal Bearing in Degrees: 90 Sighting Cue: Body On/Off Effort: Off Trackline: Beaufort Sea State: 3 Observer: Ryan Observer side: Right Actual Time and Position of Sighting Time: 15:29 WP#: 71 Lat: 30.468059 Long: -80.699252 Species: Stenella frontalis Numbers (Low/High/Best): 12 / 20 / 15 Features used in Species ID: Alternating light and dark pattern down body, spotting Representative images used for Species ID: 465 Photographer: Ryan Frame numbers: 455 - 467 Spacer: 468 Calculated distance from Trackline: 0.80 km Final Time and Position of Sighting Time: 15:31 WP#: 72 Lat: 30.472859 Long: -80.700854 Calculated Distance Traveled: 0.60 km
Initial sighting on Track Time: 15:28 WP#: 70 Lat: 30.472982 Long: -80.705305 Vertical Angle: 1 Horizontal Bearing in Degrees: 90 Sighting Cue: Body On/Off Effort: Off Trackline: Beaufort Sea State: 3 Observer: Ryan Observer side: Right Actual Time and Position of Sighting Time: 15:29 WP#: 71 Lat: 30.468059 Long: -80.699252 Species: Stenella frontalis Numbers (Low/High/Best): 12 / 20 / 15 Features used in Species ID: Alternating light and dark pattern down body, spotting Representative images used for Species ID: 465 Photographer: Ryan Frame numbers: 455 - 467 Spacer: 468 Calculated distance from Trackline: 0.80 km Final Time and Position of Sighting Time: 15:31 WP#: 72 Lat: 30.472859 Long: -80.700854 Calculated Distance Traveled: 0.60 km Behavior and Additional Comments

Initial sightin	ig on Track	
-----------------	-------------	--

Time: 16:14 Long: -80.394908 WP#: 78 Lat: 30.564725 Vertical Angle: Horizontal Bearing in Degrees: 90 Sighting Cue: 2 On/Off Effort: On Trackline: 10 Beaufort Sea State: Observer: Observer side: Ryan Right

Actual Time and Position of Sighting

 Time:
 16:17
 WP#:
 79
 Lat:
 30.569312
 Long:
 -80.385470

 Species:
 Tursiops truncatus
 Numbers (Low/High/Best):
 8 / 8 / 8

Features used in Species ID: Uniform gray, robust

Representative images used for Species ID: 473, 482, 486

Photographer: Ryan Frame numbers: 469 - 491 Spacer: 492

Calculated distance from Trackline: 1.04 km

Final Time and Position of Sighting

Time: 16:23 WP#: 80 Lat: 30.574146 Long: -80.397734

Calculated Distance Traveled: 1.29 km

Behavior and Additional Comments

2 groups traveling and messing with a loggerhead turtle

Wednesday, May 10, 2017 $Sighting \, \# \ 1$

Initial sighting on Track
Time: 9:12 WP#: 2 Lat: 29.965646 Long: -79.880441
Vertical Angle: 1 Horizontal Bearing in Degrees: 90 Sighting Cue: Body
On/Off Effort: On Trackline: 1 Beaufort Sea State: 3
Observer: Erin Observer side: Right
Actual Time and Position of Sighting
Time: 9:13 WP#: 3 Lat: 29.959322 Long: -79.873262
Species: Tursiops truncatus Numbers (Low/High/Best): 12/12/12
Features used in Species ID: Uniform gray, robust, white peduncles
Downsontation in a constant for Curving ID.
Representative images used for Species ID: 8847 Photographer: Frame numbers: 8844 - 8852 Spacer: 8853
Calculated distance from Trackline: 0.99 km
Final Time and Position of Sighting Time: 9:23 WP#: 4 Lat: 29.959598 Long: -79.893125
Calculated Distance Traveled: 1.91 km
Behavior and Additional Comments Traveling bard to photograph more animals as sixeled
Traveling, hard to photograph, more animals as circled
Wednesday, May 10, 2017 Sighting # 2
Initial sighting on Tuesly
Initial sighting on Track
Time: 9:27 WP#: 8 Lat: 30.003094 Long: -79.790790
Time: 9:27 WP#: 8 Lat: 30.003094 Long: -79.790790 Vertical Angle: 2 Horizontal Bearing in Degrees: 90 Sighting Cue: Body
Time: 9:27 WP#: 8 Lat: 30.003094 Long: -79.790790 Vertical Angle: 2 Horizontal Bearing in Degrees: 90 Sighting Cue: Body On/Off Effort: Off Trackline: Beaufort Sea State: 4
Time: 9:27 WP#: 8 Lat: 30.003094 Long: -79.790790 Vertical Angle: 2 Horizontal Bearing in Degrees: 90 Sighting Cue: Body
Time: 9:27 WP#: 8 Lat: 30.003094 Long: -79.790790 Vertical Angle: 2 Horizontal Bearing in Degrees: 90 Sighting Cue: Body On/Off Effort: Off Trackline: Beaufort Sea State: 4
Time: 9:27 WP#: 8 Lat: 30.003094 Long: -79.790790 Vertical Angle: 2 Horizontal Bearing in Degrees: 90 Sighting Cue: Body On/Off Effort: Off Trackline: Beaufort Sea State: 4 Observer: Ryan Observer side: Left Actual Time and Position of Sighting Time: 9:30 WP#: 9 Lat: 30.000904 Long: -79.799624
Time: 9:27 WP#: 8 Lat: 30.003094 Long: -79.790790 Vertical Angle: 2 Horizontal Bearing in Degrees: 90 Sighting Cue: Body On/Off Effort: Off Trackline: Beaufort Sea State: 4 Observer: Ryan Observer side: Left Actual Time and Position of Sighting Time: 9:30 WP#: 9 Lat: 30.000904 Long: -79.799624 Species: Tursiops truncatus Numbers (Low/High/Best): 18/20/18
Time: 9:27 WP#: 8 Lat: 30.003094 Long: -79.790790 Vertical Angle: 2 Horizontal Bearing in Degrees: 90 Sighting Cue: Body On/Off Effort: Off Trackline: Beaufort Sea State: 4 Observer: Ryan Observer side: Left Actual Time and Position of Sighting Time: 9:30 WP#: 9 Lat: 30.000904 Long: -79.799624
Time: 9:27 WP#: 8 Lat: 30.003094 Long: -79.790790 Vertical Angle: 2 Horizontal Bearing in Degrees: 90 Sighting Cue: Body On/Off Effort: Off Trackline: Beaufort Sea State: 4 Observer: Ryan Observer side: Left Actual Time and Position of Sighting Time: 9:30 WP#: 9 Lat: 30.000904 Long: -79.799624 Species: Tursiops truncatus Numbers (Low/High/Best): 18 / 20 / 18 Features used in Species ID: Uniform gray, robust, white peduncles
Time: 9:27 WP#: 8 Lat: 30.003094 Long: -79.790790 Vertical Angle: 2 Horizontal Bearing in Degrees: 90 Sighting Cue: Body On/Off Effort: Off Trackline: Beaufort Sea State: 4 Observer: Ryan Observer side: Left Actual Time and Position of Sighting Time: 9:30 WP#: 9 Lat: 30.000904 Long: -79.799624 Species: Tursiops truncatus Features used in Species ID: Uniform gray, robust, white peduncles Representative images used for Species ID: 8865, 8870
Time: 9:27 WP#: 8 Lat: 30.003094 Long: -79.790790 Vertical Angle: 2 Horizontal Bearing in Degrees: 90 Sighting Cue: Body On/Off Effort: Off Trackline: Beaufort Sea State: 4 Observer: Ryan Observer side: Left Actual Time and Position of Sighting Time: 9:30 WP#: 9 Lat: 30.000904 Long: -79.799624 Species: Tursiops truncatus Numbers (Low/High/Best): 18 / 20 / 18 Features used in Species ID: Uniform gray, robust, white peduncles Representative images used for Species ID: 8865, 8870 Photographer: Erin Frame numbers: 8854 - 8876 Spacer: 8877
Time: 9:27 WP#: 8 Lat: 30.003094 Long: -79.790790 Vertical Angle: 2 Horizontal Bearing in Degrees: 90 Sighting Cue: Body On/Off Effort: Off Trackline: Beaufort Sea State: 4 Observer: Ryan Observer side: Left Actual Time and Position of Sighting Time: 9:30 WP#: 9 Lat: 30.000904 Long: -79.799624 Species: Tursiops truncatus Numbers (Low/High/Best): 18 / 20 / 18 Features used in Species ID: Uniform gray, robust, white peduncles Representative images used for Species ID: 8865, 8870 Photographer: Erin Frame numbers: 8854 - 8876 Spacer: 8877 Calculated distance from Trackline: 0.88 km
Time: 9:27 WP#: 8 Lat: 30.003094 Long: -79.790790 Vertical Angle: 2 Horizontal Bearing in Degrees: 90 Sighting Cue: Body On/Off Effort: Off Trackline: Beaufort Sea State: 4 Observer: Ryan Observer side: Left Actual Time and Position of Sighting Time: 9:30 WP#: 9 Lat: 30.000904 Long: -79.799624 Species: Tursiops truncatus Numbers (Low/High/Best): 18 / 20 / 18 Features used in Species ID: Uniform gray, robust, white peduncles Representative images used for Species ID: 8865, 8870 Photographer: Erin Frame numbers: 8854 - 8876 Spacer: 8877 Calculated distance from Trackline: 0.88 km Final Time and Position of Sighting
Time: 9:27 WP#: 8 Lat: 30.003094 Long: -79.790790 Vertical Angle: 2 Horizontal Bearing in Degrees: 90 Sighting Cue: Body On/Off Effort: Off Trackline: Beaufort Sea State: 4 Observer: Ryan Observer side: Left Actual Time and Position of Sighting Time: 9:30 WP#: 9 Lat: 30.000904 Long: -79.799624 Species: Tursiops truncatus Features used in Species ID: Uniform gray, robust, white peduncles Representative images used for Species ID: 8865, 8870 Photographer: Erin Frame numbers: 8854 - 8876 Spacer: 8877 Calculated distance from Trackline: 0.88 km Final Time and Position of Sighting Time: 9:32 WP#: 10 Lat: 30.001049 Long: -79.789788
Time: 9:27 WP#: 8 Lat: 30.003094 Long: -79.790790 Vertical Angle: 2 Horizontal Bearing in Degrees: 90 Sighting Cue: Body On/Off Effort: Off Trackline: Beaufort Sea State: 4 Observer: Ryan Observer side: Left Actual Time and Position of Sighting Time: 9:30 WP#: 9 Lat: 30.000904 Long: -79.799624 Species: Tursiops truncatus Numbers (Low/High/Best): 18 / 20 / 18 Features used in Species ID: Uniform gray, robust, white peduncles Representative images used for Species ID: 8865, 8870 Photographer: Erin Frame numbers: 8854 - 8876 Spacer: 8877 Calculated distance from Trackline: 0.88 km Final Time and Position of Sighting Time: 9:32 WP#: 10 Lat: 30.001049 Long: -79.789788 Calculated Distance Traveled: 0.95 km
Time: 9:27 WP#: 8 Lat: 30.003094 Long: -79.790790 Vertical Angle: 2 Horizontal Bearing in Degrees: 90 Sighting Cue: Body On/Off Effort: Off Trackline: Beaufort Sea State: 4 Observer: Ryan Observer side: Left Actual Time and Position of Sighting Time: 9:30 WP#: 9 Lat: 30.000904 Long: -79.799624 Species: Tursiops truncatus Numbers (Low/High/Best): 18 / 20 / 18 Features used in Species ID: Uniform gray, robust, white peduncles Representative images used for Species ID: 8865, 8870 Photographer: Erin Frame numbers: 8854 - 8876 Spacer: 8877 Calculated distance from Trackline: 0.88 km Final Time and Position of Sighting Time: 9:32 WP#: 10 Lat: 30.001049 Long: -79.789788 Calculated Distance Traveled: 0.95 km Behavior and Additional Comments
Time: 9:27 WP#: 8 Lat: 30.003094 Long: -79.790790 Vertical Angle: 2 Horizontal Bearing in Degrees: 90 Sighting Cue: Body On/Off Effort: Off Trackline: Beaufort Sea State: 4 Observer: Ryan Observer side: Left Actual Time and Position of Sighting Time: 9:30 WP#: 9 Lat: 30.000904 Long: -79.799624 Species: Tursiops truncatus Numbers (Low/High/Best): 18 / 20 / 18 Features used in Species ID: Uniform gray, robust, white peduncles Representative images used for Species ID: 8865, 8870 Photographer: Erin Frame numbers: 8854 - 8876 Spacer: 8877 Calculated distance from Trackline: 0.88 km Final Time and Position of Sighting Time: 9:32 WP#: 10 Lat: 30.001049 Long: -79.789788 Calculated Distance Traveled: 0.95 km
Time: 9:27 WP#: 8 Lat: 30.003094 Long: -79.790790 Vertical Angle: 2 Horizontal Bearing in Degrees: 90 Sighting Cue: Body On/Off Effort: Off Trackline: Beaufort Sea State: 4 Observer: Ryan Observer side: Left Actual Time and Position of Sighting Time: 9:30 WP#: 9 Lat: 30.000904 Long: -79.799624 Species: Tursiops truncatus Numbers (Low/High/Best): 18 / 20 / 18 Features used in Species ID: Uniform gray, robust, white peduncles Representative images used for Species ID: 8865, 8870 Photographer: Erin Frame numbers: 8854 - 8876 Spacer: 8877 Calculated distance from Trackline: 0.88 km Final Time and Position of Sighting Time: 9:32 WP#: 10 Lat: 30.001049 Long: -79.789788 Calculated Distance Traveled: 0.95 km Behavior and Additional Comments

Wednesday, May 10, 2017 Sighting # 3

Initial sighting	on Trac	ek						
Time: 9:56	WP#:	14	Lat:	30.026363		Long: _	-80.530	780
Vertical Angle:	1	Horizo	ntal Bear	ing in Degrees:	90	Sight	ting Cue:	Bod

On/Off Effort: On Trackline: 2 Beaufort Sea State: Observer: Erin Observer side: Right

Actual Time and Position of Sighting

Time: 10:00 WP#: 15 Lat: 30.028675 Long: -80.533765

Species: Stenella frontalis Numbers (Low/High/Best): 15 / 16 / 15

Features used in Species ID: Alternating light and dark down body, spotting

Representative images used for Species ID: 8890, 8898

Photographer: Erin Frame numbers: 8878 - 8907 Spacer: 8908

Calculated distance from Trackline: 0.39 km

Final Time and Position of Sighting

Time: 10:00 WP#: 15 Lat: 30.028675 Long: -80.533765

Calculated Distance Traveled: N/A

Behavior and Additional Comments

2 groups, traveling, no accurate final time and position

Body

Tuesday, July 11, 2017 $Sighting \ \# \ 1$

Time: 10:31 WP#: 5 Lat: 30.034116 Long: -79.671675
Vertical Angle: 1 Horizontal Bearing in Degrees: 90 Sighting Cue: Body
On/Off Effort: On Trackline: 2 off Beaufort Sea State: 2
Observer: Ryan Observer side: Right
Actual Time and Position of Sighting
Time: 10:33 WP#: 6 Lat: 30.034146 Long: -79.666446
Species: Unidentified Kogia Numbers (Low/High/Best): 2/2/2
Features used in Species ID: No rostrum, point to melon
Representative images used for Species ID: 3491, 3508, 3531, 3547, 3551, 3557, 3594, 3598
Photographer: Ryan Frame numbers: 3455 - 3648 Spacer: 3649 Calculated distance from Trackline: 0.50 km
Final Time and Position of Sighting
Time: 10:39 WP#: 7 Lat: 30.038992 Long: -79.663325
Calculated Distance Traveled: 0.62 km
Behavior and Additional Comments
Logging at the surface then subsurface travel, multiple surfacings
Torondore help 44, 2047 Cir. Letino # 2
Tuesday, July 11, 2017 Sighting # 2
Initial sighting on Track
Initial sighting on Track Time: 10:55 WP#: 11 Lat: 30.098707 Long: -79.487820
Initial sighting on Track Time: 10:55 WP#: 11 Lat: 30.098707 Long: -79.487820 Vertical Angle: 2 Horizontal Bearing in Degrees: 100 Sighting Cue: Splash
Initial sighting on TrackTime:10:55WP#:11Lat:30.098707Long:-79.487820Vertical Angle:2Horizontal Bearing in Degrees:100Sighting Cue:SplashOn/Off Effort:OnTrackline:3 offBeaufort Sea State:2
Initial sighting on TrackTime:10:55WP#:11Lat:30.098707Long:-79.487820Vertical Angle:2Horizontal Bearing in Degrees:100Sighting Cue:SplashOn/Off Effort:OnTrackline:3 offBeaufort Sea State:2Observer:RyanObserver side:Right
Initial sighting on Track Time: 10:55 WP#: 11 Lat: 30.098707 Long: -79.487820 Vertical Angle: 2 Horizontal Bearing in Degrees: 100 Sighting Cue: Splash On/Off Effort: On Trackline: 3 off Beaufort Sea State: 2 Observer: Ryan Observer side: Right Actual Time and Position of Sighting
Initial sighting on Track Time: 10:55 WP#: 11 Lat: 30.098707 Long: -79.487820 Vertical Angle: 2 Horizontal Bearing in Degrees: 100 Sighting Cue: Splash On/Off Effort: On Trackline: 3 off Beaufort Sea State: 2 Observer: Ryan Observer side: Right Actual Time and Position of Sighting Time: 10:56 WP#: 12 Lat: 30.090687 Long: -79.495777
Initial sighting on Track Time: 10:55 WP#: 11 Lat: 30.098707 Long: -79.487820 Vertical Angle: 2 Horizontal Bearing in Degrees: 100 Sighting Cue: Splash On/Off Effort: On Trackline: 3 off Beaufort Sea State: 2 Observer: Ryan Observer side: Right Actual Time and Position of Sighting Time: 10:56 WP#: 12 Lat: 30.090687 Long: -79.495777 Species: Stenella attenuata Numbers (Low/High/Best): 2/2/2
Initial sighting on Track Time: 10:55 WP#: 11 Lat: 30.098707 Long: -79.487820 Vertical Angle: 2 Horizontal Bearing in Degrees: 100 Sighting Cue: Splash On/Off Effort: On Trackline: 3 off Beaufort Sea State: 2 Observer: Ryan Observer side: Right Actual Time and Position of Sighting Time: 10:56 WP#: 12 Lat: 30.090687 Long: -79.495777
Initial sighting on Track Time: 10:55 WP#: 11 Lat: 30.098707 Long: -79.487820 Vertical Angle: 2 Horizontal Bearing in Degrees: 100 Sighting Cue: Splash On/Off Effort: On Trackline: 3 off Beaufort Sea State: 2 Observer: Ryan Observer side: Right Actual Time and Position of Sighting Time: 10:56 WP#: 12 Lat: 30.090687 Long: -79.495777 Species: Stenella attenuata Numbers (Low/High/Best): 2/2/2 Features used in Species ID: Thin, long rostrum with white tip, white around eye
Initial sighting on Track Time: 10:55 WP#: 11 Lat: 30.098707 Long: -79.487820 Vertical Angle: 2 Horizontal Bearing in Degrees: 100 Sighting Cue: Splash On/Off Effort: On Trackline: 3 off Beaufort Sea State: 2 Observer: Ryan Observer side: Right Actual Time and Position of Sighting Time: 10:56 WP#: 12 Lat: 30.090687 Long: -79.495777 Species: Stenella attenuata Numbers (Low/High/Best): 2/2/2 Features used in Species ID: Thin, long rostrum with white tip, white around eye Representative images used for Species ID: 3669, 3671, 3674, 3677, 3678, 3679, 3697
Initial sighting on Track Time: 10:55 WP#: 11 Lat: 30.098707 Long: -79.487820 Vertical Angle: 2 Horizontal Bearing in Degrees: 100 Sighting Cue: Splash On/Off Effort: On Trackline: 3 off Beaufort Sea State: 2 Observer: Ryan Observer side: Right Actual Time and Position of Sighting Time: 10:56 WP#: 12 Lat: 30.090687 Long: -79.495777 Species: Stenella attenuata Numbers (Low/High/Best): 2/2/2 Features used in Species ID: Thin, long rostrum with white tip, white around eye Representative images used for Species ID: 3669, 3671, 3674, 3677, 3678, 3679, 3697
Initial sighting on Track Time: 10:55 WP#: 11 Lat: 30.098707 Long: -79.487820 Vertical Angle: 2 Horizontal Bearing in Degrees: 100 Sighting Cue: Splash On/Off Effort: On Trackline: 3 off Beaufort Sea State: 2 Observer: Ryan Observer side: Right Actual Time and Position of Sighting Time: 10:56 WP#: 12 Lat: 30.090687 Long: -79.495777 Species: Stenella attenuata Numbers (Low/High/Best): 2/2/2 Features used in Species ID: Thin, long rostrum with white tip, white around eye Representative images used for Species ID: 3669, 3671, 3674, 3677, 3678, 3679, 3697 Photographer: Ryan Frame numbers: 3650 - 3703 Spacer: 3705 Calculated distance from Trackline: 1.18 km
Initial sighting on Track Time: 10:55 WP#: 11 Lat: 30.098707 Long: -79.487820 Vertical Angle: 2 Horizontal Bearing in Degrees: 100 Sighting Cue: Splash On/Off Effort: On Trackline: 3 off Beaufort Sea State: 2 Observer: Ryan Observer side: Right Actual Time and Position of Sighting Time: 10:56 WP#: 12 Lat: 30.090687 Long: -79.495777 Species: Stenella attenuata Numbers (Low/High/Best): 2/2/2 Features used in Species ID: Thin, long rostrum with white tip, white around eye Representative images used for Species ID: 3669, 3671, 3674, 3677, 3678, 3679, 3697 Photographer: Ryan Frame numbers: 3650 - 3703 Spacer: 3705 Calculated distance from Trackline: 1.18 km Final Time and Position of Sighting
Initial sighting on Track Time: 10:55 WP#: 11 Lat: 30.098707 Long: -79.487820 Vertical Angle: 2 Horizontal Bearing in Degrees: 100 Sighting Cue: Splash On/Off Effort: On Trackline: 3 off Beaufort Sea State: 2 Observer: Ryan Observer side: Right Actual Time and Position of Sighting Time: 10:56 WP#: 12 Lat: 30.090687 Long: -79.495777 Species: Stenella attenuata Numbers (Low/High/Best): 2/2/2 Features used in Species ID: Thin, long rostrum with white tip, white around eye Representative images used for Species ID: 3669, 3671, 3674, 3677, 3678, 3679, 3697 Photographer: Ryan Frame numbers: 3650 - 3703 Spacer: 3705 Calculated distance from Trackline: 1.18 km Final Time and Position of Sighting Time: 11:01 WP#: 13 Lat: 30.089423 Long: -79.492375
Initial sighting on Track Time: 10:55 WP#: 11 Lat: 30.098707 Long: -79.487820 Vertical Angle: 2 Horizontal Bearing in Degrees: 100 Sighting Cue: Splash On/Off Effort: On Trackline: 3 off Beaufort Sea State: 2 Observer: Ryan Observer side: Right Actual Time and Position of Sighting Time: 10:56 WP#: 12 Lat: 30.090687 Long: -79.495777 Species: Stenella attenuata Numbers (Low/High/Best): 2/2/2 Features used in Species ID: Thin, long rostrum with white tip, white around eye Representative images used for Species ID: 3669, 3671, 3674, 3677, 3678, 3679, 3697 Photographer: Ryan Frame numbers: 3650 - 3703 Spacer: 3705 Calculated distance from Trackline: 1.18 km Final Time and Position of Sighting Time: 11:01 WP#: 13 Lat: 30.089423 Long: -79.492375 Calculated Distance Traveled: 0.36 km
Initial sighting on Track Time: 10:55 WP#: 11 Lat: 30.098707 Long: -79.487820 Vertical Angle: 2 Horizontal Bearing in Degrees: 100 Sighting Cue: Splash On/Off Effort: On Trackline: 3 off Beaufort Sea State: 2 Observer: Ryan Observer side: Right Actual Time and Position of Sighting Time: 10:56 WP#: 12 Lat: 30.090687 Long: -79.495777 Species: Stenella attenuata Numbers (Low/High/Best): 2/2/2 Features used in Species ID: Thin, long rostrum with white tip, white around eye Representative images used for Species ID: 3669, 3671, 3674, 3677, 3678, 3679, 3697 Photographer: Ryan Frame numbers: 3650 - 3703 Spacer: 3705 Calculated distance from Trackline: 1.18 km Final Time and Position of Sighting Time: 11:01 WP#: 13 Lat: 30.089423 Long: -79.492375 Calculated Distance Traveled: 0.36 km Behavior and Additional Comments
Initial sighting on Track Time: 10:55 WP#: 11 Lat: 30.098707 Long: -79.487820 Vertical Angle: 2 Horizontal Bearing in Degrees: 100 Sighting Cue: Splash On/Off Effort: On Trackline: 3 off Beaufort Sea State: 2 Observer: Ryan Observer side: Right Actual Time and Position of Sighting Time: 10:56 WP#: 12 Lat: 30.090687 Long: -79.495777 Species: Stenella attenuata Numbers (Low/High/Best): 2/2/2 Features used in Species ID: Thin, long rostrum with white tip, white around eye Representative images used for Species ID: 3669, 3671, 3674, 3677, 3678, 3679, 3697 Photographer: Ryan Frame numbers: 3650 - 3703 Spacer: 3705 Calculated distance from Trackline: 1.18 km Final Time and Position of Sighting Time: 11:01 WP#: 13 Lat: 30.089423 Long: -79.492375 Calculated Distance Traveled: 0.36 km
Initial sighting on Track Time: 10:55 WP#: 11 Lat: 30.098707 Long: -79.487820 Vertical Angle: 2 Horizontal Bearing in Degrees: 100 Sighting Cue: Splash On/Off Effort: On Trackline: 3 off Beaufort Sea State: 2 Observer: Ryan Observer side: Right Actual Time and Position of Sighting Time: 10:56 WP#: 12 Lat: 30.090687 Long: -79.495777 Species: Stenella attenuata Numbers (Low/High/Best): 2/2/2 Features used in Species ID: Thin, long rostrum with white tip, white around eye Representative images used for Species ID: 3669, 3671, 3674, 3677, 3678, 3679, 3697 Photographer: Ryan Frame numbers: 3650 - 3703 Spacer: 3705 Calculated distance from Trackline: 1.18 km Final Time and Position of Sighting Time: 11:01 WP#: 13 Lat: 30.089423 Long: -79.492375 Calculated Distance Traveled: 0.36 km Behavior and Additional Comments

Initial sighting on Track
Time: 11:04 WP#: 15 Lat: 30.098908 Long: -79.414262
Vertical Angle: 2 Horizontal Bearing in Degrees: 90 Sighting Cue: Body
On/Off Effort: On Trackline: 3 off Beaufort Sea State: 2
Observer: Erin Observer side: Left
Actual Time and Position of Sighting
Time: 11:05 WP#: 16 Lat: 30.101075 Long: -79.413508
Species: Globicephala macrorhynchus Numbers (Low/High/Best): 15 / 20 / 17
Features used in Species ID: Dark body, blunt melon, short pectorals
Representative images used for Species ID: 3718
Photographer: Ryan Frame numbers: 3706 - 3737 Spacer: 3738 Calculated distance from Trackline: 0.25 km
Final Time and Position of Sighting
Time: 11:06 WP#: 17 Lat: 30.101384 Long: -79.412452
Calculated Distance Traveled: 0.11 km
Behavior and Additional Comments
Slow travel
Tuesday, July 11, 2017 Sighting # 4
Initial sighting on Track
Time: 12:02 WP#: 28 Lat: 30.362778 Long: -79.605114 Vertical Angle: 2 Horizontal Bearing in Degrees: 90 Sighting Cue: Body
On/Off Effort: On Trackline: 7 off Beaufort Sea State: 2
Observer: Ryan Observer side: Right
Actual Time and Position of Sighting
Time: 12:03 WP#: 29 Lat: 30.357826 Long: -79.607529
Species: Tursiops truncatus Numbers (Low/High/Best): 6/6/6
Features used in Species ID: Robust, uniform gray, white peduncles
Toutains used in Species 13. Hosas, annount gray, white pedanteres
Representative images used for Species ID: 3759, 3788, 3803
Photographer: Ryan Frame numbers: 3739 - 3804 Spacer: 3805
Calculated distance from Trackline: 0.60 km
Final Time and Position of Sighting
Time: 12:05 WP#: 30 Lat: 30.361558 Long: -79.611826
Calculated Distance Traveled: 0.59 km
Behavior and Additional Comments
Denavior and Additional Comments
Logging just below the surface, white peduncles

Initial sighting on Track
Time: 15:05 WP#: 44 Lat: 30.363256 Long: -79.983776
Vertical Angle: 2 Horizontal Bearing in Degrees: 90 Sighting Cue: Splash
On/Off Effort: On Trackline: 7 Beaufort Sea State: 1
Observer: Erin Observer side: Left
Actual Time and Position of Sighting
Time: 15:08 WP#: 45 Lat: 30.375002 Long: -79.981605
Species: Tursiops truncatus Numbers (Low/High/Best): 12/20/16
Features used in Species ID: Robust, uniform gray, white peduncles
Representative images used for Species ID: 3833
Photographer: Ryan Frame numbers: 3806 - 3852 Spacer: 3853 Calculated distance from Trackline: 1.32 km
Final Time and Position of Sighting
Time: 15:09 WP#: 46 Lat: 30.370876 Long: -79.986732
Calculated Distance Traveled: 0.67 km
Behavior and Additional Comments
2 groups milling and circling
Tuesday, July 11, 2017 Sighting # 6
Initial sighting on Track
Initial sighting on Track Time: 15:20 WP#: 50 Lat: 30.436004 Long: -79.894861
Initial sighting on TrackTime:15:20WP#:50Lat:30.436004Long:-79.894861Vertical Angle:2Horizontal Bearing in Degrees:90Sighting Cue:Splash
Initial sighting on TrackTime:15:20WP#:50Lat:30.436004Long:-79.894861Vertical Angle:2Horizontal Bearing in Degrees:90Sighting Cue:SplashOn/Off Effort:OnTrackline:8Beaufort Sea State:2
Initial sighting on TrackTime:15:20WP#:50Lat:30.436004Long:-79.894861Vertical Angle:2Horizontal Bearing in Degrees:90Sighting Cue:SplashOn/Off Effort:OnTrackline:8Beaufort Sea State:2Observer:RyanObserver side:Right
Initial sighting on Track Time: 15:20 WP#: 50 Lat: 30.436004 Long: -79.894861 Vertical Angle: 2 Horizontal Bearing in Degrees: 90 Sighting Cue: Splash On/Off Effort: On Trackline: 8 Beaufort Sea State: 2 Observer: Ryan Observer side: Right Actual Time and Position of Sighting
Initial sighting on Track Time: 15:20 WP#: 50 Lat: 30.436004 Long: -79.894861 Vertical Angle: 2 Horizontal Bearing in Degrees: 90 Sighting Cue: Splash On/Off Effort: On Trackline: 8 Beaufort Sea State: 2 Observer: Ryan Observer side: Right Actual Time and Position of Sighting Time: 15:21 WP#: 51 Lat: 30.444171 Long: -79.895421
Initial sighting on Track Time:15:20
Initial sighting on Track Time: 15:20 WP#: 50 Lat: 30.436004 Long: -79.894861 Vertical Angle: 2 Horizontal Bearing in Degrees: 90 Sighting Cue: Splash On/Off Effort: On Trackline: 8 Beaufort Sea State: 2 Observer: Ryan Observer side: Right Actual Time and Position of Sighting Time: 15:21 WP#: 51 Lat: 30.444171 Long: -79.895421
Initial sighting on Track Time: 15:20 WP#: 50 Lat: 30.436004 Long: -79.894861 Vertical Angle: 2 Horizontal Bearing in Degrees: 90 Sighting Cue: Splash On/Off Effort: On Trackline: 8 Beaufort Sea State: 2 Observer: Ryan Observer side: Right Actual Time and Position of Sighting Time: 15:21 WP#: 51 Lat: 30.444171 Long: -79.895421 Species: Tursiops truncatus Features used in Species ID: Uniform gray, robust, white peduncles
Initial sighting on Track Time: 15:20 WP#: 50 Lat: 30.436004 Long: -79.894861 Vertical Angle: 2 Horizontal Bearing in Degrees: 90 Sighting Cue: Splash On/Off Effort: On Trackline: 8 Beaufort Sea State: 2 Observer: Ryan Observer side: Right Actual Time and Position of Sighting Time: 15:21 WP#: 51 Lat: 30.444171 Long: -79.895421 Species: Tursiops truncatus Features used in Species ID: Uniform gray, robust, white peduncles
Initial sighting on Track Time: 15:20 WP#: 50 Lat: 30.436004 Long: -79.894861 Vertical Angle: 2 Horizontal Bearing in Degrees: 90 Sighting Cue: Splash On/Off Effort: On Trackline: 8 Beaufort Sea State: 2 Observer: Ryan Observer side: Right Actual Time and Position of Sighting Time: 15:21 WP#: 51 Lat: 30.444171 Long: -79.895421 Species: Tursiops truncatus Numbers (Low/High/Best): 10 / 20 / 13 Features used in Species ID: Uniform gray, robust, white peduncles
Initial sighting on Track Time: 15:20 WP#: 50 Lat: 30.436004 Long: -79.894861 Vertical Angle: 2 Horizontal Bearing in Degrees: 90 Sighting Cue: Splash On/Off Effort: On Trackline: 8 Beaufort Sea State: 2 Observer: Ryan Observer side: Right Actual Time and Position of Sighting Time: 15:21 WP#: 51 Lat: 30.444171 Long: -79.895421 Species: Tursiops truncatus Features used in Species ID: Uniform gray, robust, white peduncles Representative images used for Species ID: 3870, 3876 Photographer: Ryan Frame numbers: 3854-3898 Spacer: 3899 Calculated distance from Trackline: 0.91 km
Initial sighting on Track Time: 15:20 WP#: 50 Lat: 30.436004 Long: -79.894861 Vertical Angle: 2 Horizontal Bearing in Degrees: 90 Sighting Cue: Splash On/Off Effort: On Trackline: 8 Beaufort Sea State: 2 Observer: Ryan Observer side: Right Actual Time and Position of Sighting Time: 15:21 WP#: 51 Lat: 30.444171 Long: -79.895421 Species: Tursiops truncatus Numbers (Low/High/Best): 10 / 20 / 13 Features used in Species ID: Uniform gray, robust, white peduncles Representative images used for Species ID: 3870, 3876 Photographer: Ryan Frame numbers: 3854 - 3898 Spacer: 3899 Calculated distance from Trackline: 0.91 km Final Time and Position of Sighting
Initial sighting on Track Time: 15:20 WP#: 50 Lat: 30.436004 Long: -79.894861 Vertical Angle: 2 Horizontal Bearing in Degrees: 90 Sighting Cue: Splash On/Off Effort: On Trackline: 8 Beaufort Sea State: 2 Observer: Ryan Observer side: Right Actual Time and Position of Sighting Time: 15:21 WP#: 51 Lat: 30.444171 Long: -79.895421 Species: Tursiops truncatus Features used in Species ID: Uniform gray, robust, white peduncles Representative images used for Species ID: 3870, 3876 Photographer: Ryan Frame numbers: 3854-3898 Spacer: 3899 Calculated distance from Trackline: 0.91 km
Initial sighting on Track Time: 15:20 WP#: 50 Lat: 30.436004 Long: -79.894861 Vertical Angle: 2 Horizontal Bearing in Degrees: 90 Sighting Cue: Splash On/Off Effort: On Trackline: 8 Beaufort Sea State: 2 Observer: Ryan Observer side: Right Actual Time and Position of Sighting Time: 15:21 WP#: 51 Lat: 30.444171 Long: -79.895421 Species: Tursiops truncatus Features used in Species ID: Uniform gray, robust, white peduncles Representative images used for Species ID: 3870, 3876 Photographer: Ryan Frame numbers: 3854 - 3898 Spacer: 3899 Calculated distance from Trackline: 0.91 km Final Time and Position of Sighting Time: 15:23 WP#: 52 Lat: 30.439612 Long: -79.896083 Calculated Distance Traveled: 0.51 km
Time: 15:20 WP#: 50 Lat: 30.436004 Long: -79.894861 Vertical Angle: 2 Horizontal Bearing in Degrees: 90 Sighting Cue: Splash On/Off Effort: On Trackline: 8 Beaufort Sea State: 2 Observer: Ryan Observer side: Right Actual Time and Position of Sighting Time: 15:21 WP#: 51 Lat: 30.444171 Long: -79.895421 Species: Tursiops truncatus Numbers (Low/High/Best): 10 / 20 / 13 Features used in Species ID: Uniform gray, robust, white peduncles Representative images used for Species ID: 3870, 3876 Photographer: Ryan Frame numbers: 3854 - 3898 Spacer: 3899 Calculated distance from Trackline: 0.91 km Final Time and Position of Sighting Time: 15:23 WP#: 52 Lat: 30.439612 Long: -79.896083 Calculated Distance Traveled: 0.51 km Behavior and Additional Comments
Initial sighting on Track Time: 15:20 WP#: 50 Lat: 30.436004 Long: -79.894861 Vertical Angle: 2 Horizontal Bearing in Degrees: 90 Sighting Cue: Splash On/Off Effort: On Trackline: 8 Beaufort Sea State: 2 Observer: Ryan Observer side: Right Actual Time and Position of Sighting Time: 15:21 WP#: 51 Lat: 30.444171 Long: -79.895421 Species: Tursiops truncatus Features used in Species ID: Uniform gray, robust, white peduncles Representative images used for Species ID: 3870, 3876 Photographer: Ryan Frame numbers: 3854 - 3898 Spacer: 3899 Calculated distance from Trackline: 0.91 km Final Time and Position of Sighting Time: 15:23 WP#: 52 Lat: 30.439612 Long: -79.896083 Calculated Distance Traveled: 0.51 km
Time: 15:20 WP#: 50 Lat: 30.436004 Long: -79.894861 Vertical Angle: 2 Horizontal Bearing in Degrees: 90 Sighting Cue: Splash On/Off Effort: On Trackline: 8 Beaufort Sea State: 2 Observer: Ryan Observer side: Right Actual Time and Position of Sighting Time: 15:21 WP#: 51 Lat: 30.444171 Long: -79.895421 Species: Tursiops truncatus Numbers (Low/High/Best): 10 / 20 / 13 Features used in Species ID: Uniform gray, robust, white peduncles Representative images used for Species ID: 3870, 3876 Photographer: Ryan Frame numbers: 3854 - 3898 Spacer: 3899 Calculated distance from Trackline: 0.91 km Final Time and Position of Sighting Time: 15:23 WP#: 52 Lat: 30.439612 Long: -79.896083 Calculated Distance Traveled: 0.51 km Behavior and Additional Comments

Initial sighting on Track
Time: 15:27 WP#: 54 Lat: 30.435864 Long: -79.988301
Vertical Angle: 1 Horizontal Bearing in Degrees: 90 Sighting Cue: Body
On/Off Effort: On Trackline: 8 Beaufort Sea State: 1
Observer: Erin Observer side: Left
Actual Time and Position of Sighting
Time: 15:58 WP#: 55 Lat: 30.430740 Long: -79.989338
Species: Tursiops truncatus Numbers (Low/High/Best): 15/30/20
Features used in Species ID: Uniform gray, robust, white peduncles
Representative images used for Species ID: 3900, 3902, 3907
Photographer: Ryan Frame numbers: 3900 - 3934 Spacer: 3935 Calculated distance from Trackline: 0.58 km
Final Time and Position of Sighting
Time: 15:30 WP#: 56 Lat: 30.429704 Long: -79.983967
Calculated Distance Traveled: 0.53 km
Behavior and Additional Comments
Spread out, traveling different directions
Tuesday, July 14, 2017 Cialytina # Q
Tuesday, July 11, 2017 Sighting # 8
Initial sighting on Track
Time: 15:52 WP#: 62 Lat: 30.437367 Long: -80.633695 Vertical Angle: 1 Horizontal Bearing in Degrees: 60 Sighting Cue: Splash
On/Off Effort: On Trackling: 8 Regulart Sea State: 2
On/Off Effort: On Trackline: 8 Beaufort Sea State: 2 Observer: Ryan Observer side: Right
Observer: Ryan Observer side: Right
Observer: Ryan Observer side: Right Actual Time and Position of Sighting
Observer: Ryan Observer side: Right Actual Time and Position of Sighting Time: 15:54 WP#: 63 Lat: 30.438865 Long: -80.625874
Observer: Ryan Observer side: Right Actual Time and Position of Sighting Time: 15:54 WP#: 63 Lat: 30.438865 Long: -80.625874 Species: Tursiops truncatus Numbers (Low/High/Best): 10 / 18 / 12
Observer: Ryan Observer side: Right Actual Time and Position of Sighting Time: 15:54 WP#: 63 Lat: 30.438865 Long: -80.625874
Observer: Ryan Observer side: Right Actual Time and Position of Sighting Time: 15:54 WP#: 63 Lat: 30.438865 Long: -80.625874 Species: Tursiops truncatus Numbers (Low/High/Best): 10 / 18 / 12 Features used in Species ID: Uniform gray, robust
Observer: Ryan Observer side: Right Actual Time and Position of Sighting Time: 15:54 WP#: 63 Lat: 30.438865 Long: -80.625874 Species: Tursiops truncatus Numbers (Low/High/Best): 10 / 18 / 12 Features used in Species ID: Uniform gray, robust Representative images used for Species ID: 3943, 3947
Observer: Ryan Observer side: Right Actual Time and Position of Sighting Time: 15:54 WP#: 63 Lat: 30.438865 Long: -80.625874 Species: Tursiops truncatus Numbers (Low/High/Best): 10 / 18 / 12 Features used in Species ID: Uniform gray, robust Representative images used for Species ID: 3943, 3947
Observer: Ryan Observer side: Right Actual Time and Position of Sighting Time: 15:54 WP#: 63 Lat: 30.438865 Long: -80.625874 Species: Tursiops truncatus Numbers (Low/High/Best): 10 / 18 / 12 Features used in Species ID: Uniform gray, robust Representative images used for Species ID: 3943, 3947 Photographer: Ryan Frame numbers: 3936 - 3949 Spacer: 3950 Calculated distance from Trackline: 0.77 km
Observer: Ryan Observer side: Right Actual Time and Position of Sighting Time: 15:54 WP#: 63 Lat: 30.438865 Long: -80.625874 Species: Tursiops truncatus Numbers (Low/High/Best): 10 / 18 / 12 Features used in Species ID: Uniform gray, robust Representative images used for Species ID: 3943, 3947 Photographer: Ryan Frame numbers: 3936 - 3949 Spacer: 3950 Calculated distance from Trackline: 0.77 km Final Time and Position of Sighting
Observer: Ryan Observer side: Right Actual Time and Position of Sighting Time: 15:54 WP#: 63 Lat: 30.438865 Long: -80.625874 Species: Tursiops truncatus Numbers (Low/High/Best): 10 / 18 / 12 Features used in Species ID: Uniform gray, robust Representative images used for Species ID: 3943, 3947 Photographer: Ryan Frame numbers: 3936 - 3949 Spacer: 3950 Calculated distance from Trackline: 0.77 km
Observer: Ryan Observer side: Right Actual Time and Position of Sighting Time: 15:54 WP#: 63 Lat: 30.438865 Long: -80.625874 Species: Tursiops truncatus Numbers (Low/High/Best): 10 / 18 / 12 Features used in Species ID: Uniform gray, robust Representative images used for Species ID: 3943, 3947 Photographer: Ryan Frame numbers: 3936 - 3949 Spacer: 3950 Calculated distance from Trackline: 0.77 km Final Time and Position of Sighting Time: 15:57 WP#: 64 Lat: 30.437843 Long: -80.630966 Calculated Distance Traveled: 0.50 km
Observer: Ryan Observer side: Right Actual Time and Position of Sighting Time: 15:54 WP#: 63 Lat: 30.438865 Long: -80.625874 Species: Tursiops truncatus Numbers (Low/High/Best): 10 / 18 / 12 Features used in Species ID: Uniform gray, robust Representative images used for Species ID: 3943, 3947 Photographer: Ryan Frame numbers: 3936 - 3949 Spacer: 3950 Calculated distance from Trackline: 0.77 km Final Time and Position of Sighting Time: 15:57 WP#: 64 Lat: 30.437843 Long: -80.630966 Calculated Distance Traveled: 0.50 km Behavior and Additional Comments
Observer: Ryan Observer side: Right Actual Time and Position of Sighting Time: 15:54 WP#: 63 Lat: 30.438865 Long: -80.625874 Species: Tursiops truncatus Numbers (Low/High/Best): 10 / 18 / 12 Features used in Species ID: Uniform gray, robust Representative images used for Species ID: 3943, 3947 Photographer: Ryan Frame numbers: 3936 - 3949 Spacer: 3950 Calculated distance from Trackline: 0.77 km Final Time and Position of Sighting Time: 15:57 WP#: 64 Lat: 30.437843 Long: -80.630966 Calculated Distance Traveled: 0.50 km
Observer: Ryan Observer side: Right Actual Time and Position of Sighting Time: 15:54 WP#: 63 Lat: 30.438865 Long: -80.625874 Species: Tursiops truncatus Numbers (Low/High/Best): 10 / 18 / 12 Features used in Species ID: Uniform gray, robust Representative images used for Species ID: 3943, 3947 Photographer: Ryan Frame numbers: 3936 - 3949 Spacer: 3950 Calculated distance from Trackline: 0.77 km Final Time and Position of Sighting Time: 15:57 WP#: 64 Lat: 30.437843 Long: -80.630966 Calculated Distance Traveled: 0.50 km Behavior and Additional Comments

Initial sighting on Track
Time: 16:03 WP#: 68 Lat: 30.496537 Long: -80.633376
Vertical Angle: 1 Horizontal Bearing in Degrees: 90 Sighting Cue: Body
On/Off Effort: On Trackline: 9 Beaufort Sea State: 1
Observer: Erin Observer side: Left
Actual Time and Position of Sighting
Time: 16:06 WP#: 69 Lat: 30.502896 Long: -80.635671
Species: Tursiops truncatus Numbers (Low/High/Best): 3/3/3
Features used in Species ID: Uniform gray, robust
Representative images used for Species ID: 3951, 3956
Photographer: Ryan Frame numbers: 3951 - 3958 Spacer: 3959 Calculated distance from Trackline: 0.74 km
Final Time and Position of Sighting
Time: 16:06 WP#: 70 Lat: 30.503025 Long: -80.631594
Calculated Distance Traveled: 0.39 km
Behavior and Additional Comments
Traveling subsurface
Tuesday, July 11, 2017 Cialyting # 10
Tuesday, July 11, 2017 Sighting # 10 Initial sighting on Track
Initial signting on Track
Time: 16:16 WP#: 74 Lat: 30.497034 Long: -80.286609
Time: 16:16 WP#: 74 Lat: 30.497034 Long: -80.286609 Vertical Angle: 2 Horizontal Bearing in Degrees: 90 Sighting Cue: Splash
Time: 16:16 WP#: 74 Lat: 30.497034 Long: -80.286609 Vertical Angle: 2 Horizontal Bearing in Degrees: 90 Sighting Cue: Splash On/Off Effort: On Trackline: 9 Beaufort Sea State: 2
Time: 16:16 WP#: 74 Lat: 30.497034 Long: -80.286609 Vertical Angle: 2 Horizontal Bearing in Degrees: 90 Sighting Cue: Splash On/Off Effort: On Trackline: 9 Beaufort Sea State: 2 Observer: Ryan Observer side: Right
Time: 16:16 WP#: 74 Lat: 30.497034 Long: -80.286609 Vertical Angle: 2 Horizontal Bearing in Degrees: 90 Sighting Cue: Splash On/Off Effort: On Trackline: 9 Beaufort Sea State: 2 Observer: Ryan Observer side: Right Actual Time and Position of Sighting
Time: 16:16 WP#: 74 Lat: 30.497034 Long: -80.286609 Vertical Angle: 2 Horizontal Bearing in Degrees: 90 Sighting Cue: Splash On/Off Effort: On Trackline: 9 Beaufort Sea State: 2 Observer: Ryan Observer side: Right Actual Time and Position of Sighting Time: 16:17 WP#: 75 Lat: 30.493976 Long: -80.292565
Time: 16:16 WP#: 74 Lat: 30.497034 Long: -80.286609 Vertical Angle: 2 Horizontal Bearing in Degrees: 90 Sighting Cue: Splash On/Off Effort: On Trackline: 9 Beaufort Sea State: 2 Observer: Ryan Observer side: Right Actual Time and Position of Sighting Time: 16:17 WP#: 75 Lat: 30.493976 Long: -80.292565 Species: Stenella frontalis Numbers (Low/High/Best): 10/18/12
Time: 16:16 WP#: 74 Lat: 30.497034 Long: -80.286609 Vertical Angle: 2 Horizontal Bearing in Degrees: 90 Sighting Cue: Splash On/Off Effort: On Trackline: 9 Beaufort Sea State: 2 Observer: Ryan Observer side: Right Actual Time and Position of Sighting Time: 16:17 WP#: 75 Lat: 30.493976 Long: -80.292565
Time: 16:16 WP#: 74 Lat: 30.497034 Long: -80.286609 Vertical Angle: 2 Horizontal Bearing in Degrees: 90 Sighting Cue: Splash On/Off Effort: On Trackline: 9 Beaufort Sea State: 2 Observer: Ryan Observer side: Right Actual Time and Position of Sighting Time: 16:17 WP#: 75 Lat: 30.493976 Long: -80.292565 Species: Stenella frontalis Numbers (Low/High/Best): 10 / 18 / 12 Features used in Species ID: Alternating light and dark down body, spotting
Time: 16:16 WP#: 74 Lat: 30.497034 Long: -80.286609 Vertical Angle: 2 Horizontal Bearing in Degrees: 90 Sighting Cue: Splash On/Off Effort: On Trackline: 9 Beaufort Sea State: 2 Observer: Ryan Observer side: Right Actual Time and Position of Sighting Time: 16:17 WP#: 75 Lat: 30.493976 Long: -80.292565 Species: Stenella frontalis Numbers (Low/High/Best): 10 / 18 / 12 Features used in Species ID: Alternating light and dark down body, spotting Representative images used for Species ID: 3964, 3994, 3996
Time: 16:16 WP#: 74 Lat: 30.497034 Long: -80.286609 Vertical Angle: 2 Horizontal Bearing in Degrees: 90 Sighting Cue: Splash On/Off Effort: On Trackline: 9 Beaufort Sea State: 2 Observer: Ryan Observer side: Right Actual Time and Position of Sighting Time: 16:17 WP#: 75 Lat: 30.493976 Long: -80.292565 Species: Stenella frontalis Numbers (Low/High/Best): 10 / 18 / 12 Features used in Species ID: Alternating light and dark down body, spotting Representative images used for Species ID: 3964, 3994, 3996
Time: 16:16 WP#: 74 Lat: 30.497034 Long: -80.286609 Vertical Angle: 2 Horizontal Bearing in Degrees: 90 Sighting Cue: Splash On/Off Effort: On Trackline: 9 Beaufort Sea State: 2 Observer: Ryan Observer side: Right Actual Time and Position of Sighting Time: 16:17 WP#: 75 Lat: 30.493976 Long: -80.292565 Species: Stenella frontalis Numbers (Low/High/Best): 10 / 18 / 12 Features used in Species ID: Alternating light and dark down body, spotting Representative images used for Species ID: 3964, 3994, 3996 Photographer: Ryan Frame numbers: 3960 - 3997 Spacer: 3998 Calculated distance from Trackline: 0.66 km
Time: 16:16 WP#: 74 Lat: 30.497034 Long: -80.286609 Vertical Angle: 2 Horizontal Bearing in Degrees: 90 Sighting Cue: Splash On/Off Effort: On Trackline: 9 Beaufort Sea State: 2 Observer: Ryan Observer side: Right Actual Time and Position of Sighting Time: 16:17 WP#: 75 Lat: 30.493976 Long: -80.292565 Species: Stenella frontalis Numbers (Low/High/Best): 10 / 18 / 12 Features used in Species ID: Alternating light and dark down body, spotting Representative images used for Species ID: 3964, 3994, 3996 Photographer: Ryan Frame numbers: 3960 - 3997 Spacer: 3998 Calculated distance from Trackline: 0.66 km Final Time and Position of Sighting
Time: 16:16 WP#: 74 Lat: 30.497034 Long: -80.286609 Vertical Angle: 2 Horizontal Bearing in Degrees: 90 Sighting Cue: Splash On/Off Effort: On Trackline: 9 Beaufort Sea State: 2 Observer: Ryan Observer side: Right Actual Time and Position of Sighting Time: 16:17 WP#: 75 Lat: 30.493976 Long: -80.292565 Species: Stenella frontalis Numbers (Low/High/Best): 10 / 18 / 12 Features used in Species ID: Alternating light and dark down body, spotting Representative images used for Species ID: 3964, 3994, 3996 Photographer: Ryan Frame numbers: 3960 - 3997 Spacer: 3998 Calculated distance from Trackline: 0.66 km Final Time and Position of Sighting Time: 16:19 WP#: 76 Lat: 30.497273 Long: -80.287538
Time: 16:16 WP#: 74 Lat: 30.497034 Long: -80.286609 Vertical Angle: 2 Horizontal Bearing in Degrees: 90 Sighting Cue: Splash On/Off Effort: On Trackline: 9 Beaufort Sea State: 2 Observer: Ryan Observer side: Right Actual Time and Position of Sighting Time: 16:17 WP#: 75 Lat: 30.493976 Long: -80.292565 Species: Stenella frontalis Numbers (Low/High/Best): 10 / 18 / 12 Features used in Species ID: Alternating light and dark down body, spotting Representative images used for Species ID: 3964, 3994, 3996 Photographer: Ryan Frame numbers: 3960 - 3997 Spacer: 3998 Calculated distance from Trackline: 0.66 km Final Time and Position of Sighting Time: 16:19 WP#: 76 Lat: 30.497273 Long: -80.287538 Calculated Distance Traveled: 0.61 km
Time: 16:16 WP#: 74 Lat: 30.497034 Long: -80.286609 Vertical Angle: 2 Horizontal Bearing in Degrees: 90 Sighting Cue: Splash On/Off Effort: On Trackline: 9 Beaufort Sea State: 2 Observer: Ryan Observer side: Right Actual Time and Position of Sighting Time: 16:17 WP#: 75 Lat: 30.493976 Long: -80.292565 Species: Stenella frontalis Numbers (Low/High/Best): 10 / 18 / 12 Features used in Species ID: Alternating light and dark down body, spotting Representative images used for Species ID: 3964, 3994, 3996 Photographer: Ryan Frame numbers: 3960 - 3997 Spacer: 3998 Calculated distance from Trackline: 0.66 km Final Time and Position of Sighting Time: 16:19 WP#: 76 Lat: 30.497273 Long: -80.287538 Calculated Distance Traveled: 0.61 km Behavior and Additional Comments
Time: 16:16 WP#: 74 Lat: 30.497034 Long: -80.286609 Vertical Angle: 2 Horizontal Bearing in Degrees: 90 Sighting Cue: Splash On/Off Effort: On Trackline: 9 Beaufort Sea State: 2 Observer: Ryan Observer side: Right Actual Time and Position of Sighting Time: 16:17 WP#: 75 Lat: 30.493976 Long: -80.292565 Species: Stenella frontalis Numbers (Low/High/Best): 10 / 18 / 12 Features used in Species ID: Alternating light and dark down body, spotting Representative images used for Species ID: 3964, 3994, 3996 Photographer: Ryan Frame numbers: 3960 - 3997 Spacer: 3998 Calculated distance from Trackline: 0.66 km Final Time and Position of Sighting Time: 16:19 WP#: 76 Lat: 30.497273 Long: -80.287538 Calculated Distance Traveled: 0.61 km
Time: 16:16 WP#: 74 Lat: 30.497034 Long: -80.286609 Vertical Angle: 2 Horizontal Bearing in Degrees: 90 Sighting Cue: Splash On/Off Effort: On Trackline: 9 Beaufort Sea State: 2 Observer: Ryan Observer side: Right Actual Time and Position of Sighting Time: 16:17 WP#: 75 Lat: 30.493976 Long: -80.292565 Species: Stenella frontalis Numbers (Low/High/Best): 10 / 18 / 12 Features used in Species ID: Alternating light and dark down body, spotting Representative images used for Species ID: 3964, 3994, 3996 Photographer: Ryan Frame numbers: 3960 - 3997 Spacer: 3998 Calculated distance from Trackline: 0.66 km Final Time and Position of Sighting Time: 16:19 WP#: 76 Lat: 30.497273 Long: -80.287538 Calculated Distance Traveled: 0.61 km Behavior and Additional Comments

Wednesday, July 12, 2017 $Sighting \, \# \ 1$

Initial sighting on Track
Time: 9:08 WP#: 3 Lat: 29.963215 Long: -80.486917
Vertical Angle: 1 Horizontal Bearing in Degrees: 100 Sighting Cue: Body
On/Off Effort: On Trackline: 1 Beaufort Sea State: 2
Observer: Erin Observer side: Right
Actual Time and Position of Sighting
Time: 9:12 WP#: 4 Lat: 29.963865 Long: -80.492895
Species: Tursiops truncatus Numbers (Low/High/Best): 4/4/4
Features used in Species ID: Robust body appearance, gray coloration
D 4001 4014 4016
Representative images used for Species ID: 4001, 4014, 4016 Photographer: Erin Frame numbers: 3999 - 4019 Spacer: 4020
Photographer:Erin _ Frame numbers:3999 - 4019 _ Spacer:4020 _ Calculated distance from Trackline:0.58 km
Final Time and Position of Sighting
Time: 9:16 WP#: 5 Lat: 29.963247 Long: -80.4964
Calculated Distance Traveled: 0.34 km
Behavior and Additional Comments
Single pair initially observed followed by a second pair, heading west.
Wednesday, July 12, 2017 Sighting # 2
Initial sighting on Track
Time: 9:25 WP#: 10 Lat: 29.963518 Long: -80.171184
Vertical Angle: 2 Horizontal Bearing in Degrees: 90 Sighting Cue: Body
On/Off Effort: On Trackline: 1 Beaufort Sea State: 3
Observer: Ryan Observer side: Left
Actual Time and Position of Sighting
Time: 9:28 WP#: 11 Lat: 29.964265 Long: -80.173488
Species: Grampus griseus Numbers (Low/High/Best): 18/20/19
Features used in Species ID: Melon comes to rounded point with cleft in center, tall falcate dorsal
fin, scarring across animals body.
Representative images used for Species ID:
Photographer: Erin Frame numbers: 4021 - 4053 Spacer: 4054
Calculated distance from Trackline: 0.23 km
Final Time and Position of Sighting
Time: 9:33 WP#: 12 Lat: 29.974219 Long: -80.17301
Calculated Distance Traveled: 1.10 km
Behavior and Additional Comments
Single line of animals traveling slowly subsurface, group then broke into two smaller groups.

Wednesday, July 12, 2017 Sighting~#~~3

Initial sighting on Track
Time: 10:14 WP#: 23 Lat: 30.097976 Long: -80.631198
Vertical Angle: 1 Horizontal Bearing in Degrees: 90 Sighting Cue: Body
On/Off Effort: On Trackline: 3 Beaufort Sea State: 2
Observer: Erin Observer side: Right
Actual Time and Position of Sighting
Time: 10:16 WP#: 24 Lat: 30.100636 Long: -80.631347
Species: Tursiops truncatus Numbers (Low/High/Best): 5/5/5
Features used in Species ID: Uniform gray, robust
Representative images used for Species ID: 4057
Representative images used for Species ID: 4057 Photographer: Erin Frame numbers: 4055 - 4067 Spacer: 4068
Calculated distance from Trackline: 0.30 km
Final Time and Position of Sighting Time: 10:18 WP#: 25 Lat: 30.096737 Long: -80.633346
Calculated Distance Traveled: 0.47 km
Behavior and Additional Comments
At the surface then dove, avoidance
Wednesday, July 12, 2017 Sighting # 4
Initial sighting on Track
Time: 10:26 WP#: 30 Lat: 30.098426 Long: -80.349906
Vertical Angle: 1 Horizontal Bearing in Degrees: 90 Sighting Cue: Body
On/Off Effort: On Trackline: 3 Beaufort Sea State: 1
Observer:Erin Observer side:Right
Actual Time and Position of Sighting
Time: 10:26 WP#: 31 Lat: 30.097384 Long: -80.352616
Species: Tursiops truncatus Numbers (Low/High/Best): 16/18/17
Features used in Species ID: Uniform gray, robust
Depresentative images used for Species ID: 4071 4072 4004
Representative images used for Species ID: 4071, 4073, 4094 Photographer: Erin Frame numbers: 4069 - 4099 Spacer: 4100
Calculated distance from Trackline: 0.29 km
Final Time and Position of Sighting
Time: 10:28 WP#: 32 Lat: 30.092688 Long: -80.352348
Calculated Distance Traveled: 0.52 km
Behavior and Additional Comments
Body length spacing, slow travel at the surface
, , , , , , , , , , , , , , , , , , , ,

Wednesday, July 12, 2017 Sighting~#~~5

Wednesday, July 12, 2017 Signting # 3
Initial sighting on Track
Time: 11:10 WP#: 40 Lat: 30.166839 Long: -80.68641
Vertical Angle: 2 Horizontal Bearing in Degrees: 90 Sighting Cue: Splash
On/Off Effort: On Trackline: 4 Beaufort Sea State: 1
Observer: Ryan Observer side: Right
Actual Time and Position of Sighting
Time: 11:13 WP#: 41 Lat: 30.172754 Long: -80.692506
Species: Stenella frontalis Numbers (Low/High/Best): 3/4/4
Species: Stenella frontalis Numbers (Low/High/Best): 3/4/4 Features used in Species ID: Spotting across animals body.
Representative images used for Species ID: 4102
Photographer: Erin Frame numbers: 4101 - 4104 Spacer: 4105
Calculated distance from Trackline: 0.89 km
Final Time and Position of Sighting
Time: 11:15 WP#: 42 Lat: 30.171235 Long: -80.691525
Calculated Distance Traveled: 0.19 km
Behavior and Additional Comments
Small animals, reluctant to surface making photographing difficult.
, 31 3 1 3
Wednesday, July 12, 2017 Sighting # 6
Initial sighting on Track
Time: 11:25 WP#: 48 Lat: 30.230263 Long: -80.490955
Vertical Angle: 2 Horizontal Bearing in Degrees: 90 Sighting Cue: Splash
On/Off Effort: On Trackline: 5 Beaufort Sea State: 1
Observer: Erin Observer side: Right
Actual Time and Position of Sighting
Time: 11:26 WP#: 49 Lat: 30.219728 Long: -80.493599
Species: Steno bredanensis Numbers (Low/High/Best): 30 / 40 / 36
Features used in Species ID: No crease from melon to rostrum, triangular dorsal fin, broad
pectoral fins, white coloration to lower jaw.
Representative images used for Species ID: 4116, 4117, 4122, 4144, 4145
Photographer: Erin Frame numbers: 4106 - 4154 Spacer: 4155
Calculated distance from Trackline: 1.2 km
Final Time and Position of Sighting
Time: 11:31 WP#: 50 Lat: 30.222749 Long: -80.496156
Time: 11:31 WP#: 50 Lat: 30.222749 Long: -80.496156 Calculated Distance Traveled: 0.42 km
Calculated Distance Traveled: 0.42 km
Calculated Distance Traveled: 0.42 km Behavior and Additional Comments
Calculated Distance Traveled: 0.42 km Behavior and Additional Comments Five groups of animals with 5-8 individuals in each, side to side and belly swimming, animals feeding
Calculated Distance Traveled: 0.42 km Behavior and Additional Comments
Calculated Distance Traveled: 0.42 km Behavior and Additional Comments Five groups of animals with 5-8 individuals in each, side to side and belly swimming, animals feeding

Wednesday, July 12, 2017 Sighting # 7

Initial	sighting	on	Track
THE CLOSE	DIGITUIL	VII	114411

Time: 12:04 WP#: 56 Lat: 30.303238 Long: -80.215861 Vertical Angle: Horizontal Bearing in Degrees: 90 Sighting Cue: 1 On/Off Effort: On Trackline: 6 Beaufort Sea State:

Observer: Observer side: Left Ryan

Actual Time and Position of Sighting

Time: 12:05 WP#: 57 Lat: 30.30005 Long: -80.210934 Species: Stenella frontalis Numbers (Low/High/Best): 30/35/33

Features used in Species ID: Alternating light and dark coloration down animals body.

Representative images used for Species ID: 4156

Photographer: Erin Frame numbers: 4156 - 4158 4159 Spacer:

Calculated distance from Trackline: 0.59 km

Final Time and Position of Sighting

Time: 12:11 WP#: 58 Lat: 30.300065 Long: -80.216706

Calculated Distance Traveled: 0.55 km

Behavior and Additional Comments

Bad glare, disperse groups in pairs or singles a couple of body lengths apart. Slow travel

Wednesday, November 8, 2017 Sighting # 1 Initial sighting on Track

initiai signting (on Traci	•						
Time: 9:41	WP#: _	5	Lat:	30.567773		Long:	-80.314488	
Vertical Angle:	2	Horizonta	al Bearing	in Degrees:		_	Cue: Body U	W
On/Off Effort: _			ckline:	3000		fort Sea Sta	The second second	
Observer: Tif	fany	Obs	server side	e: Left				
Actual Time an	d Positic	n of Sigh	iting					
Time: 9:46			0	30.567587		Long:	-80.324503	
Species: Tursiops to				Numbers (I				
Features used in	Species	ID: Robust	t gray body	with light color	red ped	duncle		
Representative in	mages us	ed for Spe	ecies ID:	ϵ	5259, 62	260, 6261, 629	94	
Photographer:	Ryan	Frame n	umbers: _	6238 - 630	03	_ Spacer:	6303	
Calculated distar	nce from	Trackline	e:	0.96 km				
Final Time and	Position	of Sighti	ing					
Time: 9:50	WP#:		Lat:	30.564381		Long:	-80.323850	
Calculated Dista			0.5					
Behavior and A					_			
One animal observe				r Single animal	Lioinad	Lup with a lar	gor group tha	+
appeared to be fee	20 00				7/01			DEDOVI
feeding event.	unig on a i	arge bait b	an. There w	ere sharks and	sporte	a doipiiiis as	sociated with	LITE
recaing event.								
4								
Wednes	sday Nov	ember 8 2	017 Sigh	ting # 2				
Initial sighting			on Digit	ting // Z				
Time: 9:41			Lat:	30 567773		Long:	-80 314488	
Vertical Angle:				AND SECULAR SECULAR			Cue: Body U	\/\
On/Off Effort:			ckline:			fort Sea Sta		**
Observer: Tif				e: Left	Dead	Tort Dea Du		
55				Z. Leit				
Actual Time an			_					
Time: 9:46	WP#: _	6	Lat:	30.567587		Long:		
Species:Stenella fr		ID. c. II	1 11 1			ligh/Best):	25 / 35 / 30	
Features used in	Species	ID: Small:	sleek body	with obvious sp	pots.			
Representative in	mages us	ed for Spe	ecies ID:		6:	253, 6294		
Photographer:		Frame n	_	6238 - 630		Spacer:	6303	П
Calculated distar				0.96 km		1		
Final Time and								
	WP#:			20.564201		Conce	00 222050	
Time: <u>9:50</u> Calculated Dista	_		Lat:	30.564381		Long:	-80.323850	
		555 55 55 55 55 555 55-75	0.36	KIII	_			
Behavior and A								
Animals were assoc	iated with	a mixed sp	pecies feedi	ng event that in	nclude	d Tursiops an	d large sharks.	

Wednesday, November 8, 2017 Sighting~#~~3

vvcanosaay,	Toveliber o, zorr Bigi	$\lim_{\pi} \pi$		
Initial sighting on Ti	ack			
Time: 9:59 WP	#:9 Lat:	30.567795	Long:	-79.997473
Vertical Angle: 3	Horizontal Bearing	g in Degrees:		
On/Off Effort: On	Trackline: _	10 E	Beaufort Sea Sta	ite:2
Observer: Tiffany	Observer sid	le: Left		
Actual Time and Pos	ition of Sighting			
	#: 10 Lat:	30.578202	Long:	-79.990816
Species: Tursiops truncat	us ———	Numbers (Lo	w/High/Best):	
Features used in Spec		y with light colored	d peduncle	
Representative image			6308, 6316, 6324	
Photographer: Ryan			Spacer:	6337
Calculated distance fr	om Trackline:	1.32 km		
Final Time and Posi	ion of Sighting			
Time: 10:06 WP	#:11	30.578009	Long:	-79.999504
Calculated Distance 7	raveled: 0.8	3 km		
Behavior and Additi	onal Comments			
Two groups spread out; f	ast travel			
	November 8, 2017 Sigl	nting # 4		
Initial sighting on Ti				
Time: 11:13 WP			Long:	
Vertical Angle: 4			90 Sighting	
On/Off Effort: On			Beaufort Sea Sta	ite:2
Observer: Tiffany	Observer sid	le: Left		
Actual Time and Pos	ition of Sighting			
Time: 11:18 WP	#: <u>26</u> Lat:			-80.531969
Species: Stenella frontali			w/High/Best):	3/6/5
Features used in Spec	es ID: Small sleek body	with obvious spo	ts.	
	10 0 : 10			
Representative image	_		6344, 6355, 6363	
Photographer: Ryan	Frame numbers:	6338 - 6368	Spacer:	6368
Calculated distance fr	om Trackline:	0.43 km		
Final Time and Posi	ion of Sighting			
	#:27 Lat:	30.440648	Long:	-80.530510
Calculated Distance T	raveled: 1.1	3 km		
Behavior and Additi	onal Comments			
Small group of animals tr	aveling fast through Sarg	assum and individ	uals splitting off fr	om group.

Wednesday, November 8, 2017 Sighting~#~~5

Initial sighting on T	'rack					
Time: 12:28 W	P#:38	Lat:	30.365191	Long:	-80.261	1354
Vertical Angle:1					g Cue: _	Body
On/Off Effort: On			7	Beaufort Sea S	State:	2
Observer: Ryan	Obs	server side	: Right	_		
Actual Time and Po	sition of Sigh	ting				
Time: 12:33 W	P#:39	Lat:	30.364778	Long:	-80.253	486
Species: Stenella fronta			Numbers (I	Low/High/Best)	: 10/	12/11
Features used in Spe-	cies ID: Sleek g	ray body wi	ith spots			
-	1.0	·		6204 6202		
Representative image	es used for Spe	ecies ID: _	6260 620	6381, 6382	6	5391
Photographer: Ryar Calculated distance f			0.76 km	Space Space	r:	1391
			0.70 Km	_		
Final Time and Pos		_			00.05	1001
Time: 12:33 W				Long:	-80.254	1921
Calculated Distance			KM	1		
Behavior and Addit		ents				
One small group travelir	ng fast.					
Wednesday	November 8, 2	017 Sight	ino # 6			
Initial sighting on T		on bigin	ing // O			
Time: 15:16 W		Lat:	29 967512	Long	-80 570)971
Vertical Angle: 4						
On/Off Effort: On		(1) YOU SEE		Beaufort Sea S		
Observer: Tiffany			: Left			
Actual Time and Po	— sition of Sigh	ting		_		
Time: 15:18 W			29.966990	Long:	-80 588	3102
Species: Stenella fronta				Low/High/Best)		
Features used in Spe		sleek body v	See Continuous Continu			20713
, <u>u</u>		•				
Representative image	es used for Spe	ecies ID:	6	398, 6441, 6447, 6	5456	
Photographer: Ryar	Frame ni	umbers: _	6392 - 646	Space Space	r:6	5466
Calculated distance f	rom Trackline	:	1.65 km			
Final Time and Pos	ition of Sighti	ng				
Time: 15:23 W	P#: 50	Lat:	29.973422	Long:	-80.583	3797
Calculated Distance	Traveled:	0.83	km			
Behavior and Addit	ional Comme	ents				
One group traveling slow						
	,	J				

Wednesday, November 8, 2017 Sighting~#~~7

Initial sighting on Tra	ck			
Time: 16:18 WP#:	62 Lat:	30.031866	Long:	-79.984604
Vertical Angle: 2		ring in Degrees:	60 Sighting	g Cue: Body
On/Off Effort: On		e:2	Beaufort Sea S	tate: 2
Observer: Ryan	Observe	r side: Right	<u> </u>	
Actual Time and Posit				
Time: 16:26 WP#:	A STATE OF THE PERSON AND ADDRESS OF THE PERSON ADDRESS OF THE PERSON AND ADDRESS OF THE PERSON AND ADDRESS OF THE PERSON AND ADDRESS OF THE PERSON ADDRESS OF THE PERSON AND ADDRESS OF THE PERSON ADDRESS OF THE PERSO			
Species: Unidentified Delph		Numbers (1	Low/High/Best)	: 6/5/6
Features used in Species	s ID: <u>NA</u>			
Dommos amtativa ima a a a	and for Chaoling	ID.	NA	
Representative images to Photographer: Ryan			Space	r: NA
Calculated distance from			Space	1,
Final Time and Position				
Time: 16:26 WP#:		30 040856	Long	-79.975628
Calculated Distance Tra			Long	, , , , , , , , , , , , , , , , , , , ,
Behavior and Addition			-	
Located animals swimming		en unable to relocat	e for photos and s	necies ID
Located ariiiriais swiiriiriirig	Jub Juliuce, but th	err ariable to relocat	e for priotos ana s	pecies ib.
	3073			
	ovember 8, 2017 S	Sighting # 8		
Initial sighting on Tra				
Time: 16:41 WP#:				
Vertical Angle: 2				
On/Off Effort: On		e:	Beautort Sea S	tate: 2
Observer: Tiffany		r side: Left	_	
Actual Time and Posit				
Time: 16:43 WP#:	67 Lat:_		_	-80.473445
Species:Stenella frontalis Features used in Species	s ID. Small slook h		Low/High/Best)	5/6/7
reatures used in species	S ID. Siliali sieek L	ody with obvious sp	5015.	
Representative images i	used for Species	ID:	6491, 6507, 6519	9
Photographer: Ryan	Frame numbe			
Calculated distance from	n Trackline:	0.78 km		
Final Time and Position	on of Sighting			
Time: 16:45 WP#:		30.031182	Long:	-80.477300
Calculated Distance Tra		0.38 km		
Behavior and Addition	50 D. (54-98)		_	
One group traveling slowly.				
one group davening slowly.				