Protected Species Monitoring in the Proposed Undersea Warfare Training Range (USWTR) Onslow Bay, NC

Final Report, Year 2 (July 2008 – June 2009)

November 16, 2009





Executive Summary

This document comprises the second annual progress report to the Department of the Navy for the reporting period of July 2008 through June 2009 (Year Two). It includes data from the monitoring program for protected marine species at the proposed site of an Undersea Warfare Training Range (USWTR) in Onslow Bay, North Carolina. Aerial surveys, vessel-based surveys, and passive acoustics were techniques used to monitor the proposed USWTR site. Density estimates for marine mammals and sea turtles were determined from data collected during the aerial and vessel-based surveys. Two years of continuous monitoring have provided important baseline data on the density, abundance and distribution of marine mammals, sea turtles and seabirds, as well as information on movements and habitat use of these species in the proposed USWTR site.

Study Area

The proposed USWTR in Onslow Bay is 25 nm (46 km) long and 20 nm (37 km) wide. The survey area consists of a box that extends 20 nm in each direction past the proposed USWTR. Ten transect lines 40 nm (74 km) in length and spaced approximately 5 nm (9.3 km) apart crossed the survey area. Transect lines were oriented parallel to the short axis of the USWTR boundaries and perpendicular to the primary bathymetric and prevailing oceanographic features influencing the region. This design yielded a total of 400 nm (~740 km) of track line surveyed by both aerial and shipboard platforms.

Aerial Surveys

Personnel from the University of North Carolina at Wilmington conducted aerial surveys in the proposed USWTR site in Onslow Bay. Monthly aerial surveys of track lines were flown between June 2008 and June 2009. The goal was to survey the entire USWTR site (10 track-lines) twice per month. This goal was accomplished for seven of the twelve months. For the remaining months a single set of lines were flown except November, in which 16 lines were flown, and September, in which no lines were flown. A total of 64 cetacean sightings of 1,422 individuals, and 237 sea turtle sightings, representing 266 individuals, were observed while on effort in the study area. No right whales (*Eubalaena* *glacialis*) were observed within the site. Three cetacean species were observed in the survey site while on effort including bottlenose dolphins (*Tursiops truncatus*; 36 sightings of 634 individuals), spotted dolphins (*Stenella frontalis*; 22 sightings of 717 individuals), and short-finned pilot whales (*Globicephala macrorhynchus*; 2 sightings of 30 individuals). In addition, there were four sightings of 41 individual dolphins where species identity could not be established with 100% certainty (*i.e.* "unidentified delphinids"). There was also a single "off effort" sighting of 20 Risso's dolphins (*Grampus griseus*) that was made during the transit between the offshore ends of track-lines 3 and 4. This sighting demonstrates the presence of this species near the proposed USWTR range but is not included in any of the analyses presented here.

As a comparison, during last year's aerial surveys 66 cetacean sightings, representing 853 individuals, were made (Table 1)(Pabst *et al.* 2008). The sightings by species were: bottlenose dolphins (33 sightings of 461 individuals), spotted dolphins (11 sightings of 177 individuals), short-finned pilot whales (3 sightings of 53 individuals), rough-toothed dolphins (*Steno bredanensis*; 3 sightings of 40 individuals), and Risso's dolphins (3 sightings of 20 individuals). In addition, a total of two sightings of five individuals were categorized as *T. truncatus / S. frontalis* and 11 sightings of 97 individuals were recorded as unidentified delphinids.

Vessel-Based Surveys

Researchers from Duke University conducted vessel-based surveys and passive acoustic monitoring in the proposed USWTR site in Onslow Bay. Twenty-two track lines were surveyed in approximately 102 hours and 1,609 km of survey effort. Most effort (73%) occurred in Beaufort Sea States 2 and 3. A total of 33 groups of cetaceans were sighted during vessel surveys (29 while on effort, four while off effort) and two species were observed: bottlenose dolphins (14 sightings), Atlantic spotted dolphins (17 sightings). Two sightings of unidentified delphinids were also recorded. Similar to Year One, in Year Two bottlenose dolphins were observed in both shallow and deep waters across the continental shelf break, whereas spotted dolphins were observed only in shallow waters on the continental shelf. No mixed-species groups were observed in Year Two. Fortynine loggerhead sea turtles (*Caretta caretta*) were also observed during Year Two surveys. Approximately 1000 digital images were taken for species identification and individual recognition during Year Two. No individuals of any species have been resighted in the USWTR.

Passive Acoustic Monitoring

During 17 surveys, a four-element hydrophone array was towed behind the vessel. Twenty groups of cetaceans (bottlenose dolphins and spotted dolphins) were detected with the hydrophone array and also were identified by visual observers. Recordings from the hydrophone array will be used to help identify species vocalizations recorded on a bottom-mounted acoustic recording device (High Frequency Acoustic Recording Package; HARP).

The HARP was deployed on three separate occasions since the start of Year One. The instrument was deployed, recovered and redeployed near the center of the USWTR site, close to the 200 m shelf break. In all three deployments, the instrument was programmed to record at a sample rate of 200 kHz for five-minute periods, separated by an inactive interval of five minutes. A total of 1,555 marine mammal vocal events have been identified since June 2007. Since commencing the HARP monitoring, sperm whales (*Physeter macrocephalus*) and a probable beaked whale have been detected using the HARP, but were not detected by aerial or vessel-based observers. Analysis of these recordings is ongoing.

Seabirds

Nearly 800 seabirds were observed in approximately 70 hours of survey effort between May 2008 and June 2009, yielding a sighting per unit effort (the number of seabirds recorded per hour of effort) between 0.72 and 61.64 per hour. Twenty-three species of seabird were recorded, with the greatest diversity observed during July and August 2008. Cory's (*Calonectris diomedea*) Shearwaters were the species sighted most frequently in both Year One and Year Two.

Density Estimation

Scientists from the University of St. Andrews conducted analysis of the data from the combined aerial and shipboard surveys of the USWTR from June 2007 through August 2009, combined with that of the earlier aerial surveys of the UNCW for Onslow Bay 1998/1999, allowed estimation of density surfaces for bottlenose dolphins *Tursiops truncatus*, spotted dolphins, *Stenella frontalis*, pilot and beaked whales combined, and loggerhead turtles (*Caretta caretta*) as well as providing some evidence of the environmental correlates of the animals distributions.

Detection functions were estimated from the multi-platform, multi-year USWTR survey data with additional data from UNCW right whale surveys, the 1998/1999 UNCW aerial surveys of Wallop Island, and shipboard surveys off Cape Hatteras. Abundance for the USWTR region and an outer margin of 20 nm around it was estimated using the estimated detection probabilities and separately estimating (a) animal presence/absence using a logistic general additive model and (b) estimating density given presence. Detection functions were not fitted to all of the detected species owing to a paucity of data (shipboard whale sightings).

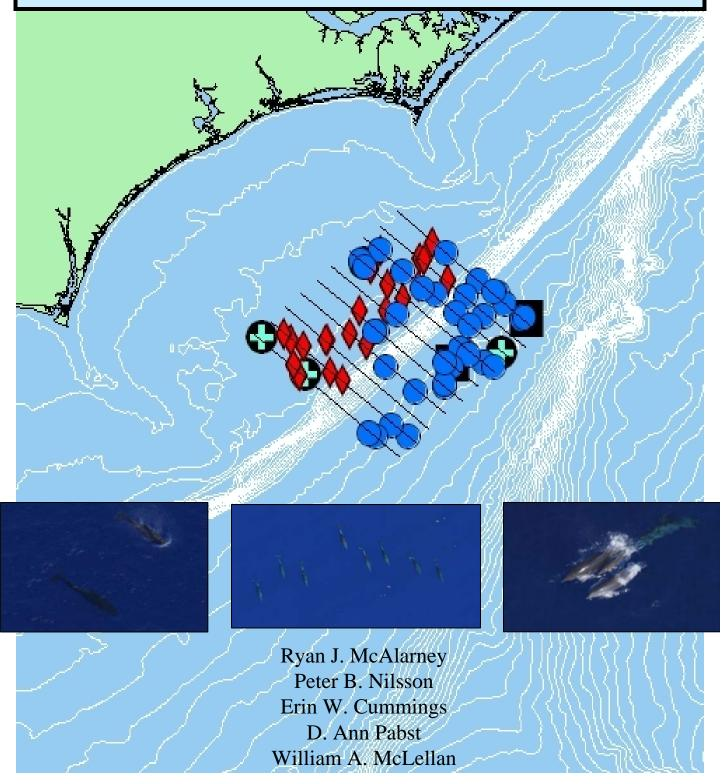
Depending on the best fitted spatial models used, estimates were obtained as an average over the entire time period, for each year or for each month. At the highest resolution, estimates were obtained for the USWTR core region and the outer region for September 1998 through to July 1999 and June 2007 through to August 2009. Estimated bottlenose dolphin numbers varied between 20 (95% CI: 10 - 90, August 2008) and c. 100 (30 - 180, Jan 2008) for the inner region and from 60 (30 - 240, August 2008) to 290 (80 - 540, May 1999) for the outer region. Estimated spotted dolphin numbers varied from 0 (0 - 0) in 1998/1999 to 400 (110 - 1200) in January 2009 in the inner region and from 0 (0 - 0) in 1998/1999 to c. 920 (260 - 2700, in January 2009) in the outer region. Spotted dolphins only appeared in the shallower parts of the region of interest from 2007.

Pilot and beaked whale numbers were very low (< 10, 2 - 14) throughout the survey period. Estimated loggerhead turtle numbers varied from 2 (2 – 6) in July 1999 to 270

(50 - 800) in March 2009 in the inner region and from 5 (1 - 13) in July 1999 to 530 (90 – 1600) in March 2009 in the outer region. All the above estimates assumed perfect detection on the trackline. Small sample sizes result in very little power to detect trend in abundance but there was no evidence of a systematic decline in any species in the last ten years and substantial evidence for an increase in spotted dolphin numbers.

There was evidence that the abundance of bottlenose dolphins fluctuated with season (perhaps in response to temperature), as did the presence of loggerhead turtles who were likely to be associated with water between $18 - 20^{\circ}$ C. Spotted dolphins and loggerhead sea turtles were associated with shallower water less than 100 m deep.

AERIAL SURVEYS OF THE PROPOSED UNDER SEA WARFARE TRAINING RANGE (USWTR) IN ONSLOW BAY, NORTH CAROLINA, JULY 2008 TO JUNE 2009



Department of Biology and Marine Biology • University of North Carolina Wilmington 601 South College Road • Wilmington, NC 28403

Acknowledgements

For collaborative efforts we thank our colleagues at Duke University Marine Lab (Kim Urian, Andy Read, Dave Johnston, Anna-Marie Laura) and St. Andrews University (Charles Paxton and David Borchers). For excellent flying and a high level of professionalism, we thank Ed Coffman, owner and operator of Orion Aviation, and his highly skilled pilots: Bob Sticle, Dave Huddle, Larry Latshaw, Ron Shreck, Wayne McKendry, and Stephanie Funston. Furthermore, a great thank you to the "office ladies" at the Department of Biology and Marine Biology at the University of North Carolina Wilmington: Carol, Debbie, Lori, Tracy, and Eleanor, without whom we would all be lost. We thank Joel Bell for his support of this work. Surveys are conducted under NOAA Scientific Permit No. 948-1692-00, held by UNCW.

Executive Summary – Aerial Surveys

This document is an annual progress report to the U.S. Department of the Navy on aerial surveys conducted at the proposed Under Sea Warfare Training Range (USWTR) in Onslow Bay, North Carolina between July 2008 and June 2009. The aerial surveys were carried out by the University of North Carolina Wilmington. The goal was to survey the entire USWTR site (10 track-lines) twice per month. This goal was accomplished for seven of the twelve months. For the remaining months a single set of lines were flown except November, in which 16 lines were flown, and September, in which no lines were flown. A total of 64 cetacean sightings, of 1,422 individuals, and 237 sea turtle sightings, representing 266 individuals, were observed while on effort in the study area (Table 1, Figure 1). No right whales (Eubalaena glacialis) were observed within the site. Three cetacean species were observed in the survey site while on effort including bottlenose dolphins (Tursiops truncatus; 36 sightings of 634 individuals), spotted dolphins (Stenella frontalis; 22 sightings of 717 individuals), and short-finned pilot whales (Globicephala macrorhynchus; 2 sightings of 30 individuals). In addition, there were four sightings of 41 individual dolphins where species identity could not be established with 100% certainty (i.e. "unidentified delphinids"). There was also a single "off effort" sighting of 20 Risso's dolphins (Grampus griseus) that was made during the transit between the offshore ends of track-lines 3 and 4. This sighting demonstrates the presence of this species near the proposed USWTR range but is not included in any of the calculations presented here.

As a comparison, during last year's aerial surveys 66 cetacean sightings, representing 853 individuals, were made (Table 1)(Pabst *et al.* 2008). The sightings by species were: bottlenose dolphins (33 sightings of 461 individuals), spotted dolphins (11 sightings of 177 individuals), short-finned pilot whales (3 sightings of 53 individuals), rough-toothed dolphins (*Steno bredanensis*; 3 sightings of 40 individuals), and Risso's dolphins (3 sightings of 20 individuals). In addition, a total of two sightings of five individuals were categorized as *T. truncatus / S. frontalis* and 11 sightings of 97 individuals were labeled unidentified delphinids.

During the 2008-2009 season, the number of cetacean sightings varied by month, with the highest number of sightings occurring in March, April, May and June (Table 1).

Monthly sighting data from the 2007-2008 season showed a similar increase in sightings during the spring months.

A total of 266 sea turtles were observed during the study period. Of these, 226 were identified as loggerhead sea turtles (*Caretta caretta*), 39 were recorded as "unidentified sea turtles", and one was identified as a leatherback sea turtle (*Dermochelys coriacea*). Leatherback sea turtles had not been seen in the range during the 2007-2008 survey, but had been observed in December and July during aerial surveys conducted in 1997-1998.

As previously demonstrated in other aerial survey studies, sightings drop off dramatically as the Beaufort Sea State (BSS) increases. In the present study, as the BSS increased from one to three, cetacean sightings decreased from 14.10 to 1.93 per 1000 km surveyed, whereas sea turtle sightings decreased from 46.64 to 7.73 per 1000 km surveyed respectively.

In addition to cetaceans and sea turtles, other pelagic marine vertebrates, including manta rays, ocean sunfish and sharks, were sighted. The majority of vessels encountered in the proposed USWTR range were recreational fishing vessels, which were predominately observed shoreward of the 100 fathom depth contour.

l												ł
			2008	œ					2009			
'	July A	August 8	September	October	November	December	January	February	March	April N	May J	une Total
	2	-		4	e			5	e	9	6	6 36
4	2	6		48	79			80	11	78 1	186	101 634
		-						е	æ	ŝ	-	e
		22			30			160	257	198	25	25 7
2												2
30		1000										
									-		2	4
									е		27	11
4		2	•	4	4	•	•	5	12	4	12	10
12		31	0	48	109	0	0	240	271	276 2	238	37 1

Table 1. Total number of sightings and individuals for each species by month from June 2007 - June 2009 for the Onsiow Bay, NC USWTR survey site. *No surveys were flown in January and September of 2008.

	1		-		Þ												
	Tota	33	461	÷	177	e	3	e	46	3	20	2	6	÷	97	99	853
	June	80	84	4	58			2	14	2	15	7	2	-	-	9	174
	May	9	67	-	;	~	21			-	2					م	104
	April	6	43					-	26							۵	69
2008	March	ы	33	-	36							-	ო	-	ŝ	9	11
	February			4	68									5	20	9	88
	January															•	0
	December	-	-													-	-
	November	6	113											4	56	13	169
27		-	40													-	40
2001	September October			-	4									-	9	2	10
	August 3													-	<i>с</i> о	-	3
	VIN													-	9	-	9
	June	-	80			-	32									~	112
		Sightings	# of individuals	Sightings	# of individuals	Sightings	# of individuals	Sightings	# of individuals	Sightings	# of individuals	Sightings	# of individuals	Sightings	# of individuals	Total sightings	Total individuals
		Turniona franches	I matches transations	Chandle function	Sterrend indrasts	Clobicashala macandumohura	Oronophilara manufathilita	Clano bradanania	Oral IO IN GUALIBIISIS	Commune advanta	oraripus griseus	Turcional Standla frontalia	citation bitanale vertexent	I Inidanifad dalahinid	Oliner debuilt		

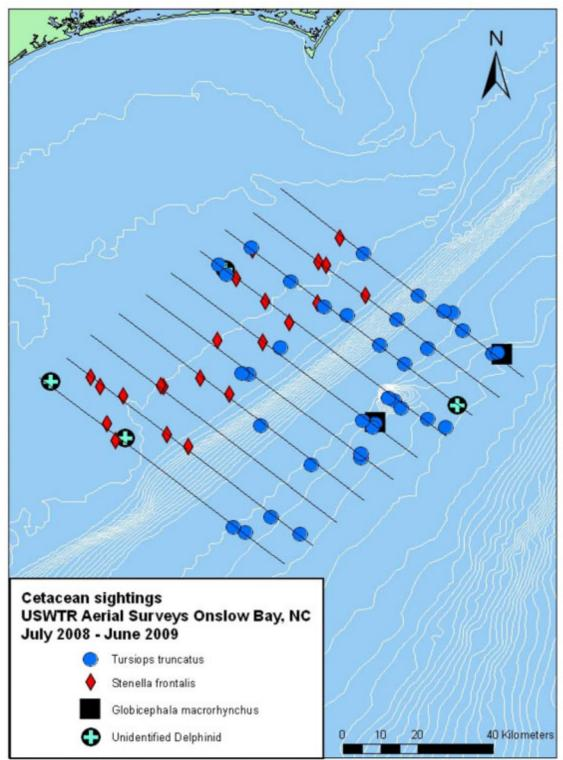


Figure 1. All cetacean sightings made during the 2008 – 2009 UNCW aerial surveys of the proposed USWTR site in Onslow Bay, NC.

Methodology

Survey design and logistics

The University of North Carolina Wilmington (UNCW) provided experienced aerial observers and contracted Orion Aviation, Siler City, NC, to provide planes and certified pilots. Surveys were conducted using NOAA – SER Minimum Aircraft and Crew Provisions Guidelines, which require that aircraft are CFR Part 135 certified and that pilots have demonstrated experience working below 1000 ft in support of biological observational studies. Surveys were flown in a Cessna 337 Skymaster, at 305 m altitude and 185 km/hr speed, with a pilot, co-pilot and two observers. Each observer wore a Nomex ® fire retardant suit, a Switlik ® inflatable life jacket, a personal Emergency Positioning Beacon (EPIRB), as well as additional safety equipment. An inflatable life-raft, plane EPIRB, and satellite phone were also onboard at all times.

The survey consisted of ten 74 km long track-lines spaced 6.5 km apart, which covered the proposed USWTR site and an 18 km boundary around the site in Onslow Bay (Fig. 2 and Table 2). The corners of the core USWTR site are: N34. 07°/W-76.56° (NW), N33.83°/W-76.27° (NE), N33.54°/W-76.63° (SW), and N33.77°/W-76.95° (SE). Survey dates were chosen based upon weather and sea conditions, and access to restricted military areas within the site. Because the primary objective of the surveys was to locate and identify to species cetaceans and sea turtles, the sea state and consequent sighting conditions during surveys were key factors that dictated when to initiate and, if necessary, to abort, surveys. Low sea states (*i.e.* winds preferably 5 - 10 knots, but no more than 15 knots and seas maximum 4 feet) were selected to optimize sighting conditions. Sighting rates of small cetaceans drop off to near zero in a Beaufort Sea State (BSS) of four or higher, as demonstrated by several previous aerial survey studies (Gómez de Segura et al. 2006, DeMaster et al. 2001). Once an appropriate weather window was identified, observers from UNCW and Orion Aviation pilots would coordinate to meet at an FBO at the Wilmington, NC airport, from which all the surveys originated.

	Western	Way Point	Eastern	Way Point
Transect Line	Latitude	Longitude	Latitude	Longitude
1	33.8119	-77.1926	33.3596	-76.6017
2	33.8620	-77.1249	33.4074	-76.5370
3	33.9146	-77.0666	33.4575	-76.4724
4	33.9671	-77.0020	33.5149	-76.4047
5	34.0148	-76.9342	33.5626	-76.3399
6	34.0673	-76.8726	33.6152	-76.2783
7	34.1198	-76.8017	33.6653	-76.2104
8	34.1723	-76.7431	33.7154	-76.1456
9	34.2119	-76.6721	33.7679	-76.0870
10	34.2724	-76.6104	33.8157	-76.0252

Table 2. Coordinates for track-line end points of the Onslow Bay, NC survey site

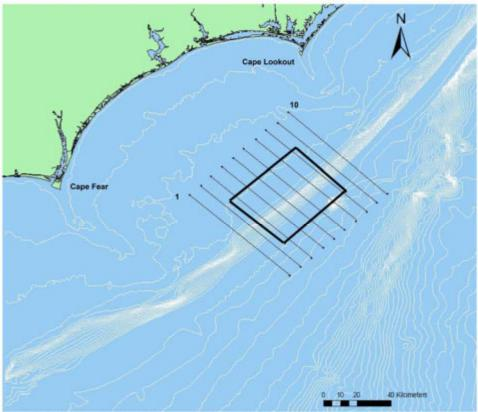


Figure 2. Survey track lines 1-10 that cover and extend beyond the boundaries of the proposed USWTR site in Onslow Bay, NC

Data collection

Each side of the plane was monitored by one observer with his or her own GPS unit, data sheet (see Appendix A), and binoculars, and each side was considered an independent strip transect. The start and end of transect lines, changes in environmental variables (*i.e.* cloud cover, BSS, visibility, and glare), and sightings of marine mammals, sea turtles and vessels in the survey area were recorded by each observer throughout the survey (see Appendix B for sighting codes). When a sighting cue was observed, horizontal and vertical angles between the plane and the sighting cue were recorded. Observers would then record a break track point and go off effort from the survey line to investigate the sighting. The plane would close on the sighting location and circle above the animal(s) to obtain photographic evidence of species. Initial and final locations of the sighting were recorded so that the distance of the initial sighting from the track line, and any general movements of animal(s), could be calculated. During a marine mammal encounter, the observer on the left side of the plane was the designated data recorder and the right observer took digital photographs to confirm species identification. The camera used was a Canon 40D with a 100-400 mm image stabilizer lens. The minimum and maximum numbers of animals in each sighting were estimated by both observers in the field and recorded. After photographic and sighting data were collected, the plane returned to the initial sighting location on the track line taking another waypoint marking the return to on effort surveys. All data collected during a sighting were recorded on the Sighting Data Sheet (Appendix C).

The plane did not break track for sightings of sea turtles, other marine vertebrates (*e.g.* sharks and rays) or vessels, however, these types of sightings were all recorded and logged.

Data analysis

Upon completion of a daily survey, GPS way points were downloaded to a desktop computer utilizing the GPS Utility software program (GPS Utility Limited, UK) and subsequently transferred into Microsoft ® Excel spread sheets. Observational data (*e.g.* start and stop track line, sightings, and weather conditions) were entered manually into the spread sheet for each GPS way point. All digital images collected during a

survey were also downloaded and separated into individual folders for each sighting that day. The use of digital photography allowed for enlargement of images once in the lab, which enhanced the ability to identify animals to species. For each sighting, a group of best images was selected based on visible diagnostic features. These images were used in conjunction with the preliminary species identification (ID) made in the field, based upon appearance, group size and behavior, to determine species identity. During the first year of surveys observers from Duke and UNCW met on two occasions to review sighting images and establish a clear set of diagnostic features to positively identify each cetacean species. These features were used by both teams during their photo analysis for the second year. Unless the dolphin species identity could be unequivocally established, the designation "unidentified delphinids" was used. Unidentifiable species were often the result of high BSS conditions where a clear set of images could not be obtained. Images obtained during a sighting were similarly employed to calculate group numbers, and a best estimate of group size was established based on field observations and images.

Geographical Information System (GIS) maps of sightings of cetaceans, sea turtles, other marine vertebrates, and vessels within the survey area were created. Positional data were imported from Excel spread sheets into Arc GIS version 9.2 (ESRI[®], Redlands, CA), and used to plot sightings.

The distances between the break track waypoint (2.0) and the initial position of each sighting (2.4) was calculated using the online software Scripts Movable Type (http://www.movable-type.co.uk/scripts/latlong.html), which uses the Haversine formula to calculate distances between two geographical reference points. Since there is a bias in estimating the location of a group of mobile marine mammals from a fast moving airplane, the distances calculated between break track and sighting were recorded to 0.1 km. All data obtained during a marine mammal sighting (*e.g.* observational notes, group size, GPS coordinates and image numbers) were summarized in the Sighting Summary Sheet (See Appendices D and E for example and explanation). When all surveys for a month were completed, tables with sightings and effort (see Tables 3 and 4 for examples) were sent to Duke University Marine Lab (DUML) for inclusion in the monthly progress report compiled and sent by DUML to Geo-Marine Inc. (Plano, TX) and Parsons (Norfolk, VA).

Off effort sightings (*i.e.* "10.0" and sightings made on effort transits to and from the range) were not included in spread sheets used for data analysis.

Date	Time	On/Off Effort	Latitude	Longitude	Track Number	Species	Group Size
1-Jun-09	10:05	On	33.821909	-76.687991	5	Tursiops truncatus	3
1-Jun-09	10:36	On	33.773081	-76.476520	6	Caretta caretta	1
1-Jun-09	10:55	Off	34.052427	-76.730425	7	Mola mola	1
1-Jun-09	10:57	Off	34.064991	-76.736280	7	Stenella frontalis	3
1-Jun-09	11:05	On	34.053559	-76.718352	7	Stenella frontalis	6
1-Jun-09	11:42	On	33.964068	-76.450177	8	Tursiops truncatus	2
1-Jun-09	11:52	On	34.086870	-76.629366	8	Caretta caretta	1
1-Jun-09	11:55	On	34.155358	-76.718417	8	Unidentified Sea Turtle	1
1-Jun-09	12:05	On	34.056448	-76.466167	9	Unidentified Sea Turtle	1
1-Jun-09	12:27	On	33.927627	-76.170854	8	Tursiops truncatus	28
1-Jun-09	12:42	On	34.118759	-76.411411	10	Caretta caretta	1
1-Jun-09	12:44	On	34.171457	-76.471264	10	Caretta caretta	1
1-Jun-09	12:48	On	34.228561	-76.544918	10	Dermochelys coriacea	1
1-Jun-09	14:56	On	33.882602	-76.887040	4	Manta birostris	1
1-Jun-09	15:33	On	33.817667	-76.942687	3	Osteichthyes	1
1-Jun-09	15:47	On	33.767246	-76.990013	2	Stenella frontalis	13
1-Jun-09	16:42	On	33.437666	-76.695101	1	Tursiops truncatus	35
1-Jun-09	17:15	On	33.665030	-76.986169	1	Unidentified Delphinid	11
2-Jun-09	9:43	On	33.824363	-76.702676	5	Tursiops truncatus	8
2-Jun-09	10:26	On	33.685348	-76.629302	4	Chondrichthyes	1
2-Jun-09	10:55	On	33.902160	-77.050108	3	Caretta caretta	1
2-Jun-09	11:03	On	33.790918	-77.046095	2	Stenella frontalis	5
2-Jun-09	11:36	On	33.473489	-76.633977	2	Tursiops truncatus	25
2-Jun-09	14:24	On	33.844391	-76.188814	9	Unidentified Sea Turtle	1
2-Jun-09	14:32	On	34.030103	-76.429515	9	Unidentified Sea Turtle	1
2-Jun-09	14:55	On	33.920512	-76.407837	8	Manta birostris	1

Table 3. Sighting summary table of USWTR aerial surveys in Onslow Bay for June 2009.

Table 4. Example of June effort data submitted to Duke University Marine Lab

Date	Line	Sea State	Kilometers flown
1-Jun-09	5	1 to 2	74.4
1-Jun-09	6	1 to 2	73.1
1-Jun-09	7	1 to 2	73.8
1-Jun-09	8	1 to 2	72.5
1-Jun-09	9	1 to 2	72.5
1-Jun-09	10	2	70.3
1-Jun-09	4	1 to 2	74.7
1-Jun-09	3	1 to 2	75.0
1-Jun-09	2	1 to 2	72.0
1-Jun-09	1	1 to 2	68.8
2-Jun-09	6	1 to 2	74.6
2-Jun-09	5	1 to 2	70.8
2-Jun-09	4	1	74.7
2-Jun-09	3	1	74.7
2-Jun-09	2	1	70.1
2-Jun-09	1	1	74.1
2-Jun-09	10	1 to 3	75.1
2-Jun-09	9	1 to 3	73.2
2-Jun-09	8	1 to 3	76.3
2-Jun-09	7	1 to 3	78.3

Data storage

All data obtained during a flight (GPS coordinates and digital pictures) and transcribed notes (*e.g.* observations and sightings) are stored electronically in three separate places: on a networked computer hard drive (which is backed up twice a week), an external hard drive, and on separate CDRs or DVDs. Additionally, the original data sheets used in the plane [*i.e.* daily plane log (Appendix F), observer notes and sightings sheets] are stored in binders, as are electronically entered versions of the same and printed forms of all electronic files. All data are stored at UNCW. In addition, all survey data, once edited, are regularly posted online to OBIS SEAMAP (http://seamap.env.duke.edu/).

Results

Two full sets of survey track lines were flown for all months from July 2008 to June 2009 except for December 2008, February 2009 and April 2009 (10 track-lines or one full set each month), November 2008 (16 track-lines), and September 2009 (no surveys flown) for a total of 14,035.6 km (Table 5). Survey conditions ranged from a Beaufort Sea State (BSS) 1 to 4, with the majority of the surveys flown in a BSS 2 or 3 [BSS 1: 1,843.8 km (13.1%), BSS 2: 4,026.4 km (28.7%), BSS 3: 6,211.4 km (44.3 %), BSS 4: 1,953.9 km (13.9%)(Fig. 3a and 3b)]. For each survey month an average BSS value was calculated as a way of comparing conditions across months. This was done by taking the distance flown at each sea state multiplied by the BSS number (i.e. BSS 1 distances would be multiplied by 1) these values were then summed and divided by the total distance flown that month (Figure 3c). Survey effort was terminated at BSS greater than 4. Cetacean sighting rates dropped off dramatically as BSS increased beyond a BSS 2, with 26 sightings made in a BSS 1 (14.10 sightings/1000 km flown), 25 in a BSS 2 (6.21 sightings/1000 km flown), 12 in a BSS 3 (1.93 sightings/1000 km flown) and one sighting in a BSS 4 (0.51 sightings/1000 km flown) (Fig. 4a - c).

16

Date	Track lines flown AM	Track lines flown PM	Total km flwon per day
16-Jul-2008	10 to 5	1 to 4	703.6
17-Jul-2008	10 to 5	1, 4, 3, 2	664.0
1-Aug-2008	none	10 to 7	297.1
2-Aug-2008	6 to 1	none	436.8
3-Aug-2008	4 to 3	none	149.2
4-Aug-2008	1 to 2, 5 to 10	none	595.0
15-Oct-2008	6 to 1	7 to 10	736.0
16-Oct-2008	10 to 5	4 to 1	742.9
23-Nov-2008	10 to 7	1 to 6*	495.3
24-Nov-2008	1 to 6	none	440.6
30-Dec-2008	10 to 7	6 to 1	679.0
22-Jan-2009	1 to 6	7 to 10	744.9
7-Feb-2009	5 to 10	4 to 1	729.4
17-Feb-2009	5 to 8	4 to 1, 9-10	741.0
4-Mar-2009	5 to 10	4 to 1	735.0
5-Mar-2009	10 to 5	4 to 1	737.5
24-Apr-2009	10 to 5	none	442.8
25-Apr-2009	none	4 to 1	299.8
12-May-2009	6 to 1	none	443.9
28-May-2009	1 to 4	5 to 8	575.8
30-May-2009	none	10 to 5	442.8
31-May-2009	10 to 7 and 4 & 3	1 to 2 and 9 to 10	733.9
1-Jun-2009	5 to 10	4 to 1	727.1
2-Jun-2009	6 to 1	7 to 10	741.8
			14035.6

Table 5. Track lines and km flown during aerial surveys of the proposed USWTR site in Onslow Bay, NC, between July 2008 and June 2009. Track line numbers are listed in the order in which they were flown. *Only the inshore half of lines 1 thru 6 were flown due to range closure. A total of 196 tracklines were flown.

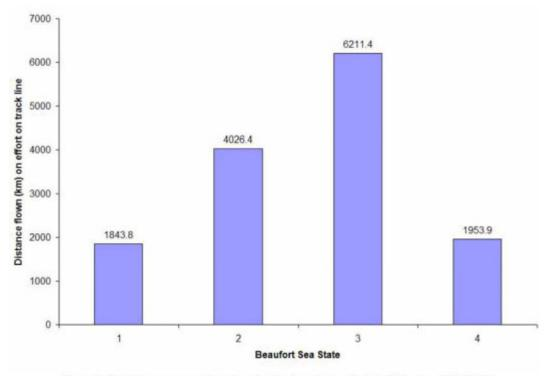


Figure 3a. Total distance surveyed per Beaufort Sea State during the July 2008 – June 2009 UNCW USWTR aerial surveys in Onslow Bay, North Carolina.

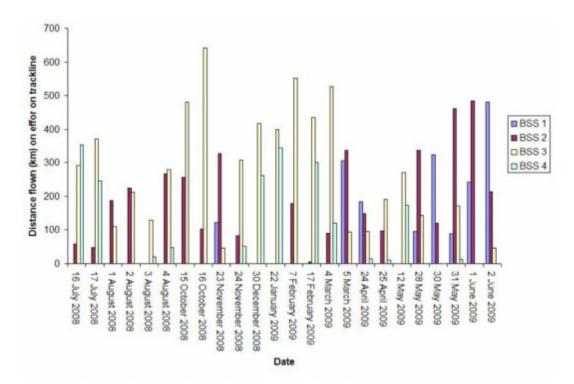


Figure 3b. Effort by Beaufort Sea State for each survey day during the July 2008 – June 2009 UNCW USWTR aerial surveys in Onslow Bay, North Carolina.

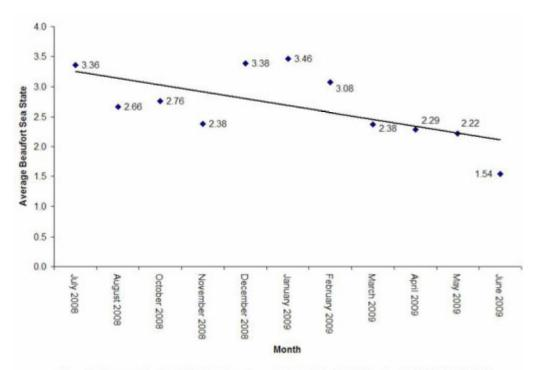


Figure 3c. Average Beaufort Sea State for each month during the July 2008 – June 2009 UNCW USWTR aerial surveys in Onslow Bay, North Carolina. Values were calculated using the formula AvgBSS = [(Distance @ BSS 1 * 1)+(Distance @ BSS 2 * 2)+.../Total distance flown that day]

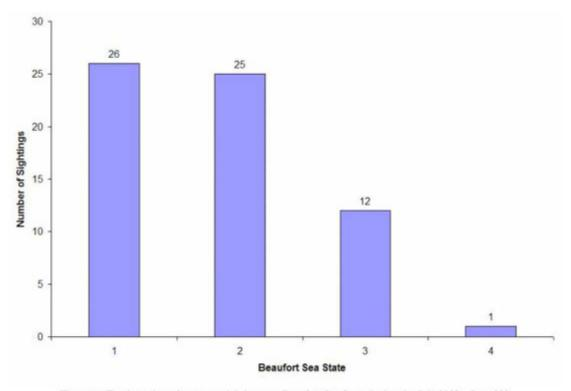


Figure 4a. Total number of cetacean sightings per Beaufort Sea State during the July 2008 – June 209 aerial surveys in Onslow Bay, North Carolina.

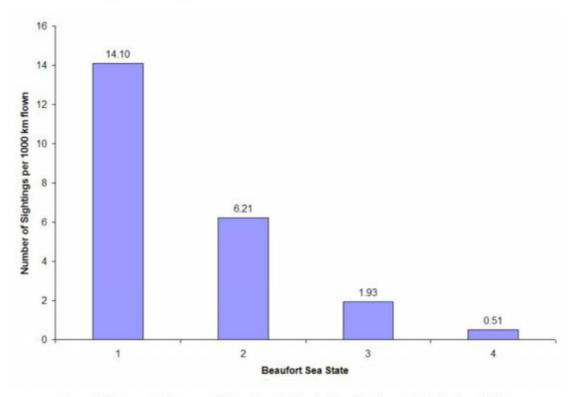


Figure 4b. Cetacean sightings per 1000 km flown by Beaufort Sea State from July 2008 – June 2009 in the proposed USWTR site in Onslow Bay, North Carolina.

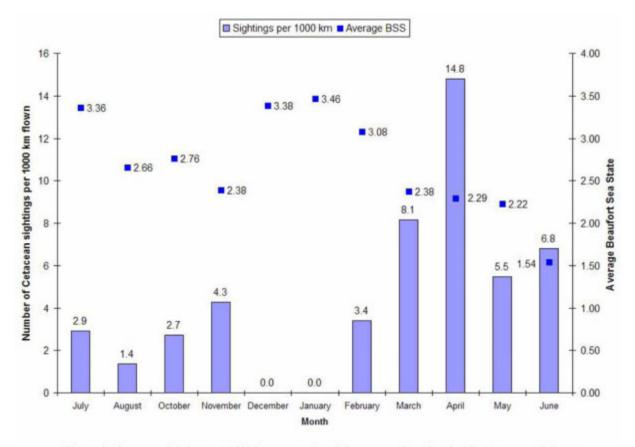


Figure 4c. Cetacean sightings per 1000 km surveyed and the average Beaufort Sea State per month from July 2008 – June 2009 in the proposed USWTR site in Onslow Bay, North Carolina.

The mean sighting distance for all cetacean sightings was 0.8 km (SD=0.4) and most sightings were made within 1.2 km of the plane (Fig.5a). The mean sighting distance tended to decrease as BSS increased (Fig. 5b). Average sighting distances were calculated after removing outliers. An outlier was defined as a value in excess of three standard deviations from the mean. Two sighting distances were removed from these calculations as outliers (*i.e.* sighting distances calculated at 2.11, and 2.3 km from the trackline). A single delphinid sighting was removed from our calculations as an actual location of the animal was not taken preventing a sighting distance from being calculated.

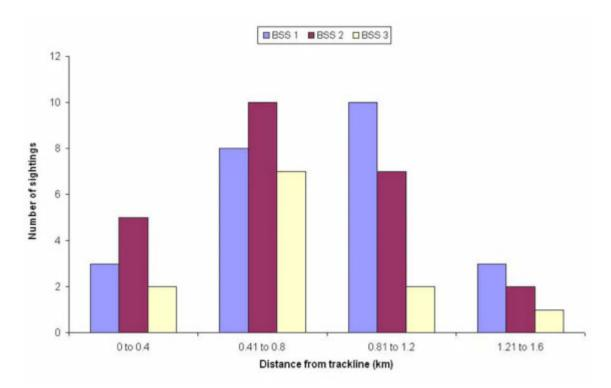


Figure 5a. Sighting distances by Beaufort Sea State for cetacean sighting from July 2008 – June 2009 in the proposed USWTR site in Onslow Bay, North Carolina. A total of 60 sightings are graphed (2 outliers were removed and 1 delphinid sighting was omitted because an actual position was not taken).

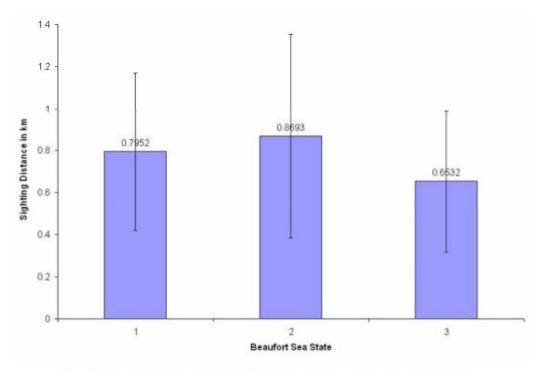


Figure 5b. Mean sighting distance by Beaufort Sea State for all cetacean sightings from July 2008 – June 2009 in the proposed USWTR site in Onslow Bay, North Carolina. Error bars denote standard deviation for each category.

Marine Mammal Sightings

No pinnipeds, baleen whales, or any odontocete species listed as endangered under the Endangered Species Act were observed in the Onslow Bay survey site during the surveys. On December 30, 2008 a north Atlantic right whale (*Eubalaena glacialis*) mother calf pair was encountered while returning from the USWTR range approximately 10 nm off the north end of Wrightsville Beach, NC. Photo-documentation was collected and provided to the New England Aquarium. A positive identification was returned for the mother as "Calvin" (Eg #2223) and her new calf. This off effort sighting was the only sighting of "Calvin" in the mid- and southeast Atlantic in the 2008-2009 season.

Species are listed below in order of decreasing number of sightings (*i.e.* most commonly sighted species first). Total number of individuals is based upon the best estimate of group size. Sighting data for the 2007-2008 surveys are also included for comparison purposes (Pabst *et al.* 2008). Summaries for each individual sighting are in Appendix D. All sightings for each month are summarized in Appendix G.

Bottlenose dolphins (Tursiops truncatus) (Table 6, Fig. 6)

The bottlenose dolphin was the most commonly observed cetacean species during the present study, based upon number of sightings. This species was observed 36 times for a total of 634 individuals. Group size ranged between 1-60 individuals (mean=17.6). Bottlenose dolphins were seen in July, August, (no survey in September), October, November, February, March, April, May, and June. Calves were seen in November, May and June. Based on the distance from shore (*e.g.* greater than 69 km), these bottlenose dolphins were most likely the offshore ecotype (Torres *et al.* 2003). Overall, smaller groups were encountered inshore, and larger groups were seen at and beyond the continental shelf break. This group size pattern was also observed during last year's surveys. During the 2007/2008 aerial survey of the same area, bottlenose dolphins were encountered 33 times for a total of 461 individuals. During the 1998/1999 aerial survey of the same area, bottlenose dolphins were encountered 17 times for a total of 151 individuals (McLellan *et al.* 1999). The current best estimate of offshore bottlenose dolphins in the Western Atlantic Ocean, between central Florida and Canada, is 81,588 (CV = 0.17) (NOAA Stock Assessment Report; Waring *et al.* 2007).

Date	Time	Way Point	Latitude	Longitude-1	Heading	Track Number	Angle out	Degree Forward	Best#
17-Jul-08	11:02	27	33.764159	-76.349701	NW	7	1	90°	30
17-Jul-08	11:45	41	33.698622	-76.380418	SE	6	3	120°	12
4-Aug-08	12:38	45	34.01133	-76.27702	NW	10	3	90°	9
15-Oct-08	9:41	7	33.616653	-76.415914	NW	5	3	60°	25
15-Oct-08	14:02	40	34.088073	-76.760254	SE	7	2	90°	3
15-Oct-08	14:46	51	33.892292	-76.370334	NW	8	3	70°	19
16-Oct-08	15:11	41	33.432662	-76.562262	SE	2	3	90°	1
23-Nov-08	10:31	24	33.8732	-76.085829	SE	10	2	90°	45
23-Nov-08	10:53	31	33.953335	-76.328943	NW	9	1	90°	13
23-Nov-08	11:32	43	33.846505	-76.310977	SE	8	1	90°	21
7-Feb-09	9:49	13	33.708546	-76.412508	NW	6	2	90°	50
7-Feb-09	11:30	40	33.974045	-76.215818	NW	10	2	90°	30
5-Mar-09	9:22	6	34.113989	-76.410242	SE	10	3	90°	4
5-Mar-09	10:37	33	34.046132	-76.585129	SE	8	3	120°	2
5-Mar-09	11:23	47	33.691181	-76.211484	NW	7	1	90°	5
24-Apr-09	10:11	19	33.969252	-76.195643	SE	10	3	120°	10
24-Apr-09	10:23	27	33.871845	-76.097792	SE	10	1	90°	10
24-Apr-09	10:45	34	33.883920	-76.255597	NW	9	2	90°	15
24-Apr-09	11:23	57	34.129500	-76.679869	SE	8	1	45°	2
24-Apr-09	12:02	75	33.739365	-76.318960	NW	7	2	90°	32
24-Apr-09	12:39	92	34.063458	-76.741129	NW	7	2	90°	9
28-May-09	9:38	10	33.448227	-76.724387	SE	1	3	110°	60
28-May-09	13:40	42	33.627112	-76.416079	SE	5	2	45°	40
28-May-09	14:00	48	33.690512	-76.386340	NW	6	2	45°	35
28-May-09	14:43	58	33.756924	-76.335357	SE	7	3	90°	10
30-May-09	14:29	39	33.711527	-76.255299	NW	7	2	90°	4
30-May-09	15:36	54	33.885123	-76.611188	SE	6	1	50°	3
31-May-09	9:47	23	33.984991	-76.505104	SE	8	3	100°	10
31-May-09	11:08	42	33.694609	-76.657794	SE	4	3	100°	9
31-May-09		46	33.601105	-76.536491	SE	4	3	100°	15
	10:05	7	33.821909	-76.687991	SE	5	1	90°	3
	11:42	35	33.964068	-76.450177	NW	8	3	90°	2
1-Jun-09	12:27	49	33.927627	-76.170854	NW	8	3	90°	28
1-Jun-09	16:42	84	33.437666	-76.695101	NW	1	2	90°	35
2-Jun-09	9:43	9	33.824363	-76.702676	NW	5	3	60°	8
2-Jun-09	11:36	31	33.473489	-76.633977	SE	2	1	90°	25

Table 6. All Tursiops truncatus sightings in the proposed USWTR site in Onslow Bay, NC for surveys conducted from July 2008 to June 2009.

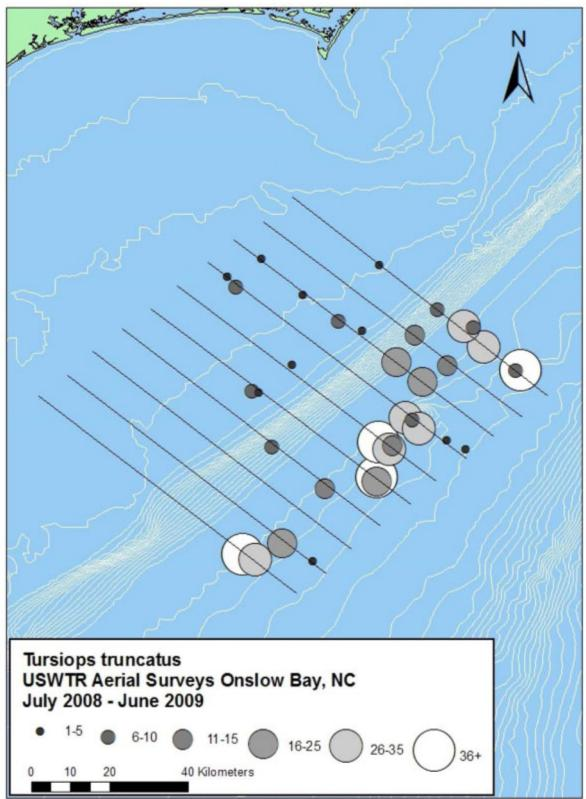


Figure 6. Bottlenose dolphin (*Tursiops truncatus*) sightings indicating group size.

Atlantic spotted dolphins (Stenella frontalis) (Table 7, Fig. 7)

The spotted dolphin was the second most commonly encountered species in the survey area, and represented the species for which the most individuals were observed. Groups of spotted dolphins were sighted 22 times for a total of 717 individuals. This species was encountered in August, (no survey was completed in September), November, February, March, April, May, and June. Group size ranged between five and 100 (mean group size = 32.4). Spotted dolphins were exclusively encountered on the shallower, inshore side of the continental shelf break. There are two distinct forms or ecotypes of the Atlantic spotted dolphin in the western north Atlantic: a heavily spotted, larger form that typically occurs on the continental shelf and is most often encountered around the 200 m isobar or in shallower water, and a less spotted and smaller form which occurs further offshore and around islands (Perrin et al. 1987, 1994). It is likely, based upon the sighting pattern observed, that the spotted dolphins observed during the present study belong to the continental shelf variety. During the 2007/2008 aerial survey of the same area, spotted dolphins were encountered 11 times for a total of 177 individuals. Spotted dolphins were not recorded during the 1998/1999 aerial surveys of the same area (McLellan et al. 1999). The abundance estimate for S. frontalis (both inshore and offshore ecotypes) in the western north Atlantic is 50,978 (CV=0.42); the status of the stock(s) is/are unknown (Waring et al. 2007).

Date	Time	Way Point	Latitude	Longitude-1	Heading	Track Number	Angle out	Degree Forward	Best #
2-Aug-08	10:56	26	33.789778	-76.893012	NW	3	2	90°	22
23-Nov-08	15:52	90	33.657244	-77.008915	NW	1	3	120°	30
7-Feb-09	14:20	55	33.791982	-76.899026	NW	3	2	90°	40
7-Feb-09	14:49	63	33.642891	-76.833414	SE	2	1	90°	90
17-Feb-09	14:42	38	34.086324	-76.500645	SE	9	2	90°	30
4-Mar-09	14:16	37	33.770836	-76.734183	SE	4	3	110°	15
4-Mar-09	15:10	53	33.672379	-76.886136	SE	2	1	90°	100
5-Mar-09	10:09	20	34.093806	-76.519452	NW	9	3	90°	20
5-Mar-09	10:26	29	34.12227	-76.678416	SE	8	3	90°	25
5-Mar-09	10:44	38	33.992231	-76.520647	SE	8	3	90°	8
5-Mar-09	11:59	67	33.897213	-76.653975	SE	6	1	120°	24
5-Mar-09	12:38	80	33.901567	-76.764022	NW	5	1	120°	35
5-Mar-09	16:29	117	33.699009	-77.030164	NW	1	3	90°	30
24-Apr-09	9:48	10	34.151427	-76.468262	SE	10	3	90°	55
24-Apr-09	10:58	40	34.012365	-76.406003	NW	9	2	45°	80
24-Apr-09	12:32	87	33.996132	-76.648635	NW	7	2	90°	37
24-Apr-09	12:22	83	33.944397	-76.589046	NW	7	2	120°	10
25-Apr-09	10:12	19	33.813468	-77.070257	NW	2	3	90°	16
28-May-09	11:00	30	33.811291	-76.804148	NW	4	2	110°	25
1-Jun-09	11:05	22	34.053559	-76.718352	SE	7	2	110°	7
1-Jun-09	15:47	77	33.767246	-76.990013	SE	2	3	60°	13
2-Jun-09	11:03	27	33.790918	-77.046095	SE	2	3	110°	5

Table 7. All Stenella frontalis sightings in the proposed USWTR site in Onslow Bay, NC for surveys conducted from July 2008 to June 2009.

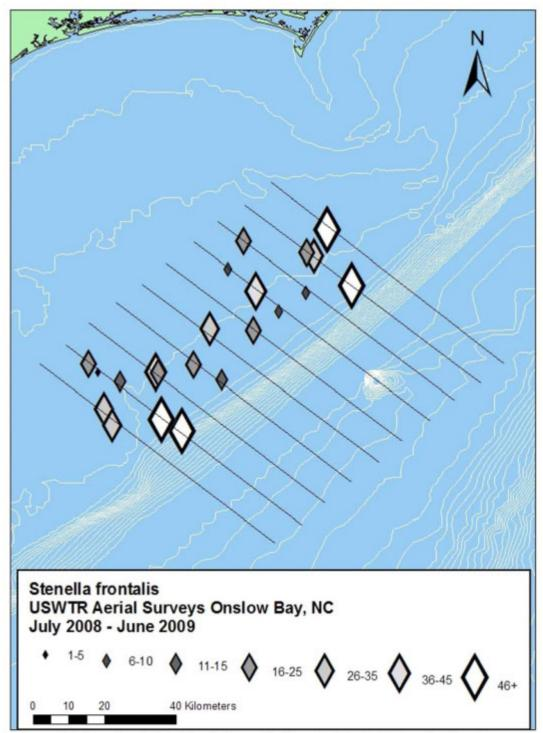


Figure 7. Spotted dolphin (Stenella frontalis) sightings indicating group size.

Short-finned pilot whales (Globicephala macrorhynchus) (Table 8, Fig. 8)

Short-finned pilot whales were encountered twice, both times in July 2008, for a total of 30 individuals. Both sightings of this species were offshore of the continental shelf break. During the 2007/2008 aerial survey of the same area, short-finned pilot whales were encountered three times for a total of 53 individuals Pilot whales of unidentified species were encountered once during the 1998/1999 aerial surveys, in May 1999 (McLellan *et al.* 1999).

Owing to the difficulty of differentiating short-finned and long-finned pilot whales (*Globicephala melas*) at sea, NMFS reports stock numbers and status as *Globicephala* spp. (Waring *et al.* 2007). The abundance estimate of *Globicephala* spp. (14,411, CV 0.43) is based upon shipboard surveys along the outer continental shelf of the US Atlantic between Florida and Maryland (Waring *et al.* 2007). The status of short-finned pilot whales in the U.S. Atlantic is currently unknown (Waring *et al.* 2007).

Date	Time	Way Point	Latitude	Longitude-1	Heading	Track Number	Angle out	Degree Forward	Best #
17-Jul-08	9:47	10	33.868501	-76.075161	SE	10	3	60°	18
17-Jul-08	11:54	43	33.703817	-76.380409	SE	6	3	90°	12

Table 8. All *Globicephala macrorhynchus* sightings in the proposed USWTR site in Onslow Bay, NC for surveys conducted from July 2008 to June 2009.

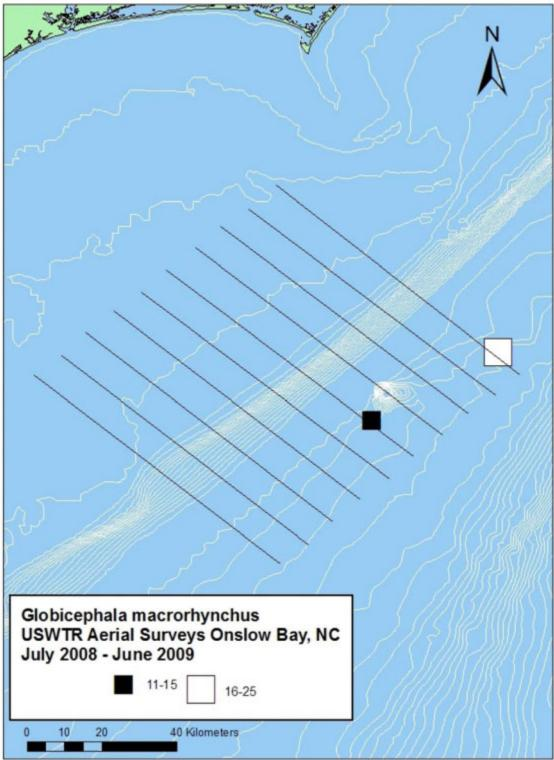


Figure 8. Short-finned pilot whales (Globicephala macrorhynchus) sightings indicating group size.

<u>Risso's dolphins</u> (Grampus griseus) (Table 9, Fig. 9 adjust)

While there were no "on effort" sightings of this species inside the USWTR, a single sighting was made during the "off effort" transit between the offshore ends of lines 3 and 4 on the 16 July 2008. A total of 20 individuals were observed including two adult animals with calves. This species was encountered three times during the 2007 – 2008 surveys; once in May 2008 and twice in June 2008, for a total of 20 individuals. A single calf (less than half the length of the associated larger animal) was observed during one of the encounters in June 2008. Risso's dolphins were also seen during the 1998 - 1999 aerial surveys in May and July (McLellan *et al.* 1999). All encounters occurred in offshore waters where Risso's dolphins have been found to reside along the mid-Atlantic continental shelf edge year round, with some movement north during spring, summer and fall, and into the mid-Atlantic Bight during winter (Waring *et al.* 2007). The best available estimate for Risso's dolphins based upon results from two US Atlantic surveys conducted in 2004 is 20,479 (CV=0.59) (Waring *et al.* 2007). The status of this species in the western Atlantic is unknown (Waring *et al.* 2007).

	Date	Time	Way Point	Latitude	Longitude-1	Heading	Track Number	Angle out	Degree Forward	Best #	Comments
E	16-Jul-08	15:36	60	33.450539	-76.458058					20	Off effort sighting

Table 9. Risso's dolphin (Grampus griseus) sighting in the proposed USWTR site in Onslow Bay, NC for surveys conducted from July 2008 to June 2009.

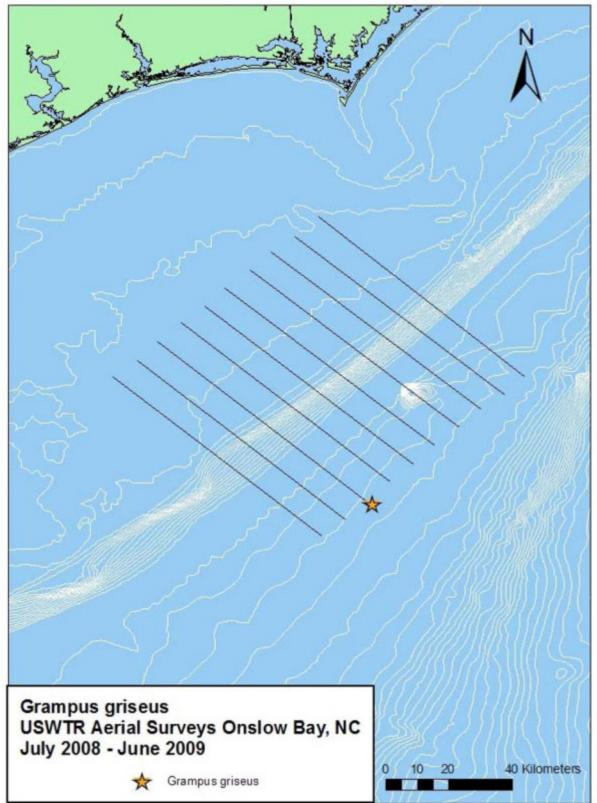


Figure 9. Risso's dolphin (Grampus griseus) "off effort" sighting.

Unidentified delphinids (Table 10, Fig. 10)

When no images were obtained or when images obtained during encounters were not of sufficient quality to make an unequivocal species identification, the designation "unidentified delphinids" was used. A total of 41 unidentified delphinids in four sightings were recorded. Group size of unidentified delphinids ranged between one and 26 (mean=10.3). During the 2007/2008 aerial survey 11 sightings for a total of 97 individuals were labeled as unidentified delphinids.

Date	Time	Way Point	Latitude	Longitude-1	Heading	Track Number	Angle out	Degree Forward	Best #
4-Mar-09	10:45	24	33.744182	-76.185632	NW	8	3	90°	3
12-May-09	11:40	35	33.803048	-77.166464	NW	1	3	90°	26
30-May-09	15:10	47	34.075319	-76.745905	NW	7	2	60°	1
1-Jun-09	17:15	88	33.66503	-76.986169	NW	1	1	90°	11

Table 10. All unidentified delphinids sightings in the proposed USWTR site in Onslow Bay, NC for surveys conducted from July 2008 to June 2009.

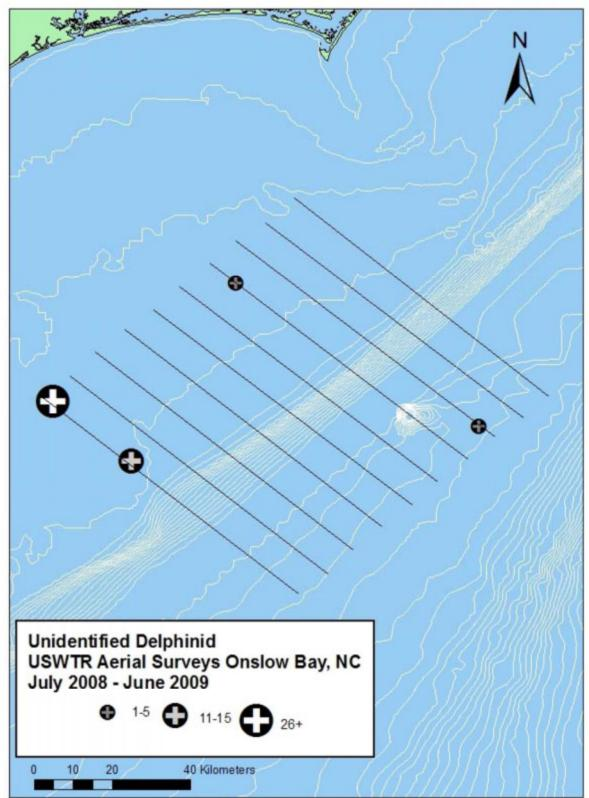


Figure 10. Unidentified delphinid sightings indicating group size.

Sea Turtles (Tables 11 to 13, Figs. 11 and 12a-c)

The most common sea turtle off the North Carolina coast is the loggerhead sea turtle (Caretta caretta), a species that nests along the NC coast and is listed as threatened under the US Endangered Species Act (National Marine Fisheries Service and U.S. Fish and Wildlife Service 2008). Other sea turtle species present in the mid-Atlantic are the green (Chelonia mydas), leatherback (Dermochelys coriacea), hawksbill (Eretmochelys imbricata), and Kemps Ridley (Lepidochelys kempii) (National Marine Fisheries Service and U.S. Fish and Wildlife Service 1991, 1992a, 1992b, 1993). A total of 266 sea turtles were seen in the survey area between July 2008 and June 2009. Of these, 226 were identified as loggerhead sea turtles and the 39 were recorded as "unidentified sea turtles". There was also a single leatherback sea turtle sighting in June, a species that had not been seen during the 2007/2008 season but had been seen in the 1998/1999 surveys (McLellan et al. 1999). Sea turtles were seen during all months surveyed except in July 2008, although abundance fluctuated throughout the year. The lowest densities were observed between July and January (0.0 to 2.7 sea turtles /1000 km) and the highest densities occurred between March and April (72.0 to 82.1 sea turtles /1000 km). The majority of sea turtles were observed shoreward of the continental shelf break. As expected, sea turtle sightings were strongly correlated with Beaufort Sea State.

						_			
Date	Time	Way Point	Latitude	Longitude-1	Heading	Track Number	Angle out	Degree Forward	Best #
1-Aug-08	16:04	24	34.038958	-76.695657	NW	7	3	90°	1
2-Aug-08	10:22	21	33.742594	-76.707212	SE	4	3	90°	1
2-Aug-08	11:11	29	33.912247	-77.066962	NW	3	2	90°	1
2-Aug-08	11:57	40	33.644080	-76.964473	NW	1	90	2°	1
15-Oct-08	9:13	4	33.989294	-76.767933	SE	6	2	90°	1
15-Oct-08	14:13	35	34.085084	-76.751627	SE	7	2	90°	1
15-Oct-08	14:18	43	33.984714	-76.621745	SE	7	2	130°	2
15-Oct-08	15:11	45	34.160593	-76.602592	SE	9	2	90°	1
16-Oct-08	10:11	11	34.162878	-76.731009	SE	8	2	90°	1
16-Oct-08	11:00	18	34.121808	-76.804246	NW	7	1	90°	1
16-Oct-08	11:05	19	34.025437	-76.812227	SE	6	2	90°	1
23-Nov-08	10:18	21	34.109247	-76.399888	SE	10	1	90°	1
23-Nov-08	10:20	22	34.083306	-76.367013	SE	10	2	90°	1
23-Nov-08	11:07	25	34.124958	-76.557463	NW	9	1	45°	1
23-Nov-08	12:07	41	34.077442	-76.745548	NW	7	2	90°	1
23-Nov-08	14:26	67	33.874893	-76.618261	SE	6	3	90°	1
23-Nov-08	15:00	74	33.960331	-77.003912	SE	4	1	90°	1
23-Nov-08	15:11	78	33.762723	-76.730951	SE	4	1	90°	2
23-Nov-08	15:29	71	33.894655	-77.040208	NW	3	1	90°	1
24-Nov-08	12:55	6	33.736975	-77.094039	SE	1	1	90°	1
24-Nov-08	14:44	10	33.892272	-77.037385	SE	3	2	3°	1
30-Dec-08	13:48	24	33.646497	-76.975000	SE	1	3	90°	1
30-Dec-08	13:50	25	33.605492	-76.919933	SE	1	3	90°	1
30-Dec-08	13:52	26	33.578012	-76.884516	SE	1	3	60°	1
30-Dec-08	14:17	21	33.665407	-76.870780	NW	2	1	90°	1
30-Dec-08	14:20	22	33.741291	-76.968918	NW	2	1	90°	1
30-Dec-08	15:02	28	33.764728	-76.735140	NW	4	1	90°	1
22-Jan-09	10:26	12	33.663271	-76.868349	NW	2	3	90°	2
7-Feb-09	9:26	6	33.834228	-76.699331	SE	5	3	90°	1
7-Feb-09	10:00	11	33.875123	-76.613947	NW	6	3	90°	1
7-Feb-09	10:03			-76.705816	the second se	6	4	90°	1
7-Feb-09	10:56	25	34.136500	-76.699785		8	2	45°	1
7-Feb-09	11:18	34	33.794991	-76.122221	SE	9	2	45°	2
7-Feb-09	14:11	48	33.703733	-76.783065		3	1	90°	1
7-Feb-09	14:12	49	33.716371	-76.798749		3	3	90°	3
7-Feb-09	14:46	60	33.658782	-76.864830	SE	2	2	90°	1
7-Feb-09	15:23	60	33.608542	-76.923389		1	3	90°	1
17-Feb-09	10:11	6	33.957656	-76.728973		6	2	90°	1
17-Feb-09	12:51	20	33.900806	-76.911384	SE	4	2	90°	1
17-Feb-09	12:52	21	33.872492	-76.873191	SE	4	3	90°	1
17-Feb-09	13:42	27	33.690862	-76.897643	SE	2	2	90°	1
17-Feb-09	13:42	28	33.678229	-76.881284	SE	2	1	90°	1
		25	33.641704	and the second se		1	2	90°	1
17-Feb-09	14:13	28	33.716001	-77.067279	NW	1	1	90°	1

Table 11. All Caretta caretta sightings in the proposed USWTR site in Onslow Bay, NC for surveys conducted from July 2008 to June 2009.

						_			
Date	Time	Way Point	Latitude	Longitude-1	Heading	Track Number	Angle out	Degree Forward	Best #
17-Feb-09	14:16	29	33.781273	-77.153022	NW	1	2	90°	1
17-Feb-09	14:17	33	33.786206	-77.159444	NW	1	2	90°	1
17-Feb-09	14:17	30	33.790234	-77.164722	NW	1	1	90°	1
17-Feb-09	15:22	37	34.186796	-76.501455	NW	10	2	90°	1
17-Feb-09	15:25	39	34.251821	-76.585047	NW	10	1	90°	1
4-Mar-09	10:09	11	33.924501	-76.682734	NW	6	2	90°	1
4-Mar-09	10:10	13	33.944289	-76.716012	NW	6	2	90°	1
4-Mar-09	10:10	14	33.952782	-76.733972	NW	6	2	90°	1
4-Mar-09	10:12	15	33.991931	-76.777413	NW	6	3	90°	1
4-Mar-09	10:26	19	33.974316	-76.606282	SE	7	3	90°	1
4-Mar-09	11:10	26	34.063691	-76.583742	NW	8	1	90°	1
4-Mar-09	11:15	27	34.165980	-76.733542	NW	8	2	90°	1
4-Mar-09	11:59	32	34.168174	-76.478305	NW	10	2	90°	1
4-Mar-09	11:59	33	34.180342	-76.493296	NW	10	3	90°	1
4-Mar-09	12:01	34	34.214459	-76.533296	NW	10	2	90°	1
4-Mar-09	14:48	48	33.716516	-76.800780	NW	3	3	90°	1
4-Mar-09	14:51	49	33.764887	-76.868203	NW	3	2	90°	1
4-Mar-09	14:54	51	33.841811	-76.965607	NW	3	3	90°	1
4-Mar-09	14:57	52	33.905291	-77.047214	NW	3	2	90°	1
4-Mar-09	15:04	47	33.786456	-77.041215	SE	2	2	90°	1
4-Mar-09	15:04	48	33.776813	-77.029883	SE	2	1	90°	1
4-Mar-09	15:05	49	33.764465	-77.012921	SE	2	2	90°	1
4-Mar-09	15:05	50	33.754695	-77.000041	SE	2	1	90°	1
4-Mar-09	15:09	51	33.690695	-76.906642	SE	2	2	90°	1
4-Mar-09	15:09	56	33.676729	-76.892476	SE	2	3	90°	1
4-Mar-09	15:45	64	33.481767	-76.759075	NW	1	3	90°	1
4-Mar-09	15:52	66	33.631594	-76.948973	NW	1	2	90°	2
4-Mar-09	15:53	67	33.648365	-76.974684	NW	1	3	90°	2
4-Mar-09	15:58	68	33.750784	-77.112554	NW	1	2	90°	2
4-Mar-09	15:59	69	33.785348	-77.159437	NW	1	1	90°	1
5-Mar-09	9:12	3	34.259277	-76.592480	SE	10	2	90°	1
5-Mar-09	9:13	5	34.231549	-76.555056		10	2	90°	1
5-Mar-09	9:14	3	34.221049	-76.546716		10	2	90°	1
5-Mar-09	9:15	4	34.194414	-76.522752		10	2	90°	1
5-Mar-09	9:16	6	34.173124	-76.496880		10	3	90°	1
5-Mar-09	9:17	7	34.152501	-76.467137	SE	10	1	90°	1
5-Mar-09	9:17	8	34.145857	-76.456643	SE	10	3	90°	1
5-Mar-09	9:19	9	34.114517	-76.411413	SE	10	3	90°	1
5-Mar-09	9:37	10	34.034687	-76.305650	SE	10	2	90°	1
5-Mar-09	9:39	12	33.991634	-76.248305	SE	10	3	90°	1
5-Mar-09	9:40	11	33.970383	-76.220800	_	10	2	90°	1
5-Mar-09	10:15	24	34.115475	-76.541033		9	1	90°	1
5-Mar-09	10:13	27	34.171097	-76.614878		9	2	90°	1
5-Mar-09	10:17	23	34.207816	-76.664001	NW	9	2	90°	1
5-Mar-09	10:19	28	34.207010	-76.656623		9	2	90°	1
3-Ivial-09	10.19	20	34.203019	-70.000023	NVV	J	2	90	1

Table 11 (Continued) All Caretta caretta sightings in the proposed USWTR site in Onslow Bay, NC for surveys conducted from July 2008 to June 2009.

							_		_
Date	Time	Way Point	Latitude	Longitude-1	Heading	Track Number	Angle out	Degree Forward	Best #
5-Mar-09	10:23	31	34.150762	-76.719255	SE	8	3	90°	1
5-Mar-09	10:24	27	34.136761	-76.701541	SE	8	3	90°	2
5-Mar-09	10:42	36	34.004863	-76.527474	SE	8	2	90°	1
5-Mar-09	11:28	49	33.767885	-76.338348	NW	7	2	90°	1
5-Mar-09	11:33	52	33.888321	-76.490732	NW	7	2	90°	1
5-Mar-09	11:33	51	33.877784	-76.476576	NW	7	2	90°	1
5-Mar-09	11:33	52	33.892178	-76.495989	NW	7	1	90°	1
5-Mar-09	11:34	53	33.908190	-76.518077	NW	7	1	90°	1
5-Mar-09	11:35	53	33.923970	-76.541529	NW	7	2	60°	1
5-Mar-09	11:38	56	34.003011	-76.647040	NW	7	3	90°	1
5-Mar-09	11:39	54	34.017019	-76.666985	NW	7	3	90°	4
5-Mar-09	11:40	55	34.055768	-76.719444	NW	7	3	90°	1
5-Mar-09	11:47	59	34.052994	-76.858910	SE	6	3	90°	1
5-Mar-09	11:48	60	34.025048	-76.825502	SE	6	2	60°	1
5-Mar-09	11:49	61	34.001331	-76.787330	SE	6	3	90°	1
5-Mar-09	11:56	62	33.948273	-76.717760	SE	6	3	90°	1
5-Mar-09	11:58	65	33.905880	-76.658259	SE	6	2	90°	1
5-Mar-09	12:07	70	33.873560	-76.613959	SE	6	3	90°	1
5-Mar-09	12:34	78	33.805124	-76.658793	NW	5	3	90°	1
5-Mar-09	12:34	68	33.805564	-76.659556	NW	5	2	90°	1
5-Mar-09	12:36	69	33.854204	-76.717060	NW	5	1	90°	1
5-Mar-09	12:57	72	33.946938	-76.844484	NW	5	1	90°	1
5-Mar-09	12:58	73	33.972982	-76.875953	NW	5	2	90°	3
5-Mar-09	15:11	89	33.947366	-76.977663	SE	4	3	90°	1
5-Mar-09	15:12	90	33.914648	-76.932768	SE	4	1	90°	1
5-Mar-09	15:13	91	33.896828	-76.908673	SE	4	2	90°	1
5-Mar-09	15:15	92	33.849773	-76.855795	SE	4	1	90°	1
5-Mar-09	15:17	79	33.806393	-76.782012	SE	4	1	90°	1
5-Mar-09	15:18	93	33.789312	-76.757007	SE	4	3	90°	1
5-Mar-09	15:18	80	33.767430	-76.727868	SE	4	1	90°	1
5-Mar-09	15:42	85	33.713291	-76.802299	NW	3	1	90°	1
5-Mar-09	15:42	86	33.726540	-76.819227	NW	3	2	90°	1
5-Mar-09	15:43	87	33.738502	-76.834584	NW	3	1	90°	1
5-Mar-09	15:43	88	33.744750	-76.842955	NW	3	2	90°	1
5-Mar-09	15:44	89	33.778469	-76.898590	NW	3	1	90°	1
5-Mar-09	15:49	90	33.898740	-77.040711	NW	3	3	90°	1
5-Mar-09	15:54	104	33.829787	-77.082470	SE	2	2	90°	1
5-Mar-09	15:55	_	33.805706	-77.050264	SE	2	1	90°	1
5-Mar-09	15:57	106	33.761994	-76.993303	SE	2	2	90°	1
5-Mar-09	15:59	93	33.723830	-76.946609	SE	2	1	90°	1
5-Mar-09	16:00		33.678277	-76.886988	SE	2	3	90°	3
5-Mar-09	16:01	109	33.665950	-76.869617	SE	2	2	90°	1
5-Mar-09	16:01	94	33.668537	-76.873243	SE	2	1	90°	2
5-Mar-09	16:02	95	33.651745	-76.851343	SE	2	2	90°	1
5-Mar-09	16:26	102	33.641484	-76.967851	NW	1	2	90°	1
3-Indi-03	10.20	102	00.041404	-10.001001	1400	1	2	50	

a) b) b) <thb)< th=""> b) b) b)<!--</th--><th></th></thb)<>	
5-Mar-09 16:33 106 33.748297 -77.106274 NW 1 1 90° 24-Apr-09 9:33 3 34.267071 -76.602777 SE 10 2 90° 24-Apr-09 9:35 5 34.221797 -76.532724 SE 10 1 90° 24-Apr-09 10:02 14 34.118761 -76.402646 SE 10 1 90° 24-Apr-09 10:04 15 34.094298 -76.375619 SE 10 1 90° 24-Apr-09 10:05 16 34.070895 -76.341670 SE 10 1 40° 24-Apr-09 10:57 38 34.012194 -76.407013 NW 9 2 90° 24-Apr-09 11:08 43 34.058745 -76.470241 NW 9 2 90° 24-Apr-09 11:08 28 34.062886 -76.476010 NW 9 2 90° 24-Apr-09 11:11 30 34.17200 -76.540516 NW 9 2 90°	Best #
24-Apr-09 9:33 3 34.267071 -76.602777 SE 10 2 90° 24-Apr-09 9:35 5 34.221797 -76.532724 SE 10 3 90° 24-Apr-09 10:02 14 34.118761 -76.402646 SE 10 1 90° 24-Apr-09 10:04 15 34.094298 -76.375619 SE 10 1 90° 24-Apr-09 10:05 16 34.070895 -76.341670 SE 10 1 90° 24-Apr-09 10:57 38 34.012194 -76.407013 NW 9 2 90° 24-Apr-09 11:08 43 34.058745 -76.470241 NW 9 3 90° 24-Apr-09 11:08 28 34.062886 -76.476010 NW 9 2 90° 24-Apr-09 11:18 29 34.062886 -76.540516 NW 9 2 90° 24-Apr-09 11:11 30 34.17200 -76.540516 NW 9 2 90°	1
24-Apr-09 9:35 5 34.221797 -76.532724 SE 10 3 90° 24-Apr-09 10:02 14 34.118761 -76.402646 SE 10 1 90° 24-Apr-09 10:04 15 34.094298 -76.375619 SE 10 1 90° 24-Apr-09 10:05 16 34.070895 -76.341670 SE 10 1 40° 24-Apr-09 10:57 38 34.012194 -76.470241 NW 9 2 90° 24-Apr-09 11:08 43 34.058745 -76.470241 NW 9 2 90° 24-Apr-09 11:08 28 34.062866 -76.470010 NW 9 2 90° 24-Apr-09 11:18 29 34.062866 -76.476010 NW 9 2 90° 24-Apr-09 11:11 45 34.124932 -76.55005 NW 9 2 90° 24-Apr-09	1
24-Apr-09 10:02 14 34.118761 -76.402646 SE 10 1 90° 24-Apr-09 10:04 15 34.094298 -76.375619 SE 10 1 90° 24-Apr-09 10:05 16 34.070895 -76.341670 SE 10 1 90° 24-Apr-09 10:57 38 34.012194 -76.407013 NW 9 2 90° 24-Apr-09 11:08 43 34.058745 -76.470241 NW 9 2 90° 24-Apr-09 11:08 28 34.062886 -76.47049 NW 9 2 90° 24-Apr-09 11:08 29 34.062886 -76.476010 NW 9 2 90° 24-Apr-09 11:11 30 34.117200 -76.540516 NW 9 2 90° 24-Apr-09 11:11 45 34.128446 -76.572734 NW 9 3 90° 24-Apr-09	1
24-Apr-09 10:04 15 34.094298 -76.375619 SE 10 1 90° 24-Apr-09 10:05 16 34.070895 -76.341670 SE 10 1 90° 24-Apr-09 10:31 30 33.854811 -76.077586 SE 10 1 40° 24-Apr-09 10:57 38 34.012194 -76.407013 NW 9 2 90° 24-Apr-09 11:08 43 34.058745 -76.470241 NW 9 3 90° 24-Apr-09 11:08 28 34.049851 -76.457049 NW 9 2 45° 24-Apr-09 11:08 29 34.062886 -76.476010 NW 9 2 90° 24-Apr-09 11:11 30 34.17200 -76.540516 NW 9 2 90° 24-Apr-09 11:11 45 34.124932 -76.550406 NW 9 3 90° 24-Apr-09 11:12 47 34.141468 -76.572734 NW 9 3 9	1
24-Apr-09 10:05 16 34.070895 -76.341670 SE 10 1 90° 24-Apr-09 10:31 30 33.854811 -76.077586 SE 10 1 40° 24-Apr-09 10:57 38 34.012194 -76.470241 NW 9 2 90° 24-Apr-09 11:08 43 34.058745 -76.470241 NW 9 2 45° 24-Apr-09 11:08 28 34.049851 -76.457049 NW 9 2 45° 24-Apr-09 11:08 29 34.062886 -76.476010 NW 9 2 90° 24-Apr-09 11:08 44 34.067309 -76.481896 NW 9 2 90° 24-Apr-09 11:11 30 34.117200 -76.540516 NW 9 2 90° 24-Apr-09 11:11 45 34.124932 -76.550406 NW 9 3 90° 24-Apr-09 11:12 47 34.141468 -76.572734 NW 9 3 9	2
24-Apr-0910:313033.854811-76.077586SE10140°24-Apr-0910:573834.012194-76.407013NW9290°24-Apr-0911:084334.058745-76.470241NW9390°24-Apr-0911:082834.049851-76.457049NW9245°24-Apr-0911:082934.062886-76.476010NW9290°24-Apr-0911:084434.067309-76.481896NW9290°24-Apr-0911:113034.117200-76.540516NW9290°24-Apr-0911:114534.124932-76.550406NW9290°24-Apr-0911:114634.128446-76.572734NW9390°24-Apr-0911:124734.141468-76.572734NW9390°24-Apr-0911:133234.157560-76.617597NW9390°24-Apr-0911:133334.171268-76.618321NW9390°24-Apr-0911:143434.187332-76.643437NW9390°24-Apr-0911:133334.162582-76.730074SE8190°24-Apr-0911:195334.162582-76.730074SE8190°24-Apr-0911:376334.030	1
24-Apr-0910:573834.012194-76.407013NW9290°24-Apr-0911:084334.058745-76.470241NW9390°24-Apr-0911:082834.049851-76.457049NW9245°24-Apr-0911:082934.062886-76.476010NW9290°24-Apr-0911:084434.067309-76.481896NW9290°24-Apr-0911:113034.117200-76.540516NW9290°24-Apr-0911:114534.124932-76.550406NW9290°24-Apr-0911:114634.128446-76.572734NW9390°24-Apr-0911:124734.141468-76.572734NW9390°24-Apr-0911:133234.157560-76.617597NW9390°24-Apr-0911:133334.171268-76.618321NW9390°24-Apr-0911:133334.164618-76.733617SE8190°24-Apr-0911:195334.164582-76.730074SE8290°24-Apr-0911:195534.141372-76.700966SE8190°24-Apr-0911:195534.141372-76.700966SE8190°24-Apr-0911:376334.0290	1
24-Apr-0911:084334.058745-76.470241NW9390°24-Apr-0911:082834.049851-76.457049NW9245°24-Apr-0911:082934.062886-76.476010NW9160°24-Apr-0911:084434.067309-76.481896NW9290°24-Apr-0911:113034.117200-76.540516NW9290°24-Apr-0911:114534.124932-76.550406NW9290°24-Apr-0911:114634.128446-76.555005NW9390°24-Apr-0911:124734.141468-76.572734NW9390°24-Apr-0911:133234.157560-76.596036NW9390°24-Apr-0911:133334.171268-76.618321NW9390°24-Apr-0911:133334.164618-76.733617SE8190°24-Apr-0911:195334.164582-76.730074SE8290°24-Apr-0911:195534.141372-76.700966SE8190°24-Apr-0911:193734.162582-76.730074SE8290°24-Apr-0911:376334.030129-76.556001SE8190°24-Apr-0911:376434.0290	1
24-Apr-0911:082834.049851-76.457049NW9245°24-Apr-0911:082934.062886-76.476010NW9160°24-Apr-0911:084434.067309-76.481896NW9290°24-Apr-0911:113034.117200-76.540516NW9290°24-Apr-0911:114534.124932-76.550406NW9290°24-Apr-0911:114634.128446-76.555005NW9390°24-Apr-0911:124734.141468-76.572734NW9390°24-Apr-0911:133234.170821-76.617597NW9390°24-Apr-0911:133234.157560-76.596036NW9390°24-Apr-0911:133334.171268-76.618321NW9390°24-Apr-0911:133334.164618-76.733617SE8190°24-Apr-0911:195334.164582-76.730074SE8290°24-Apr-0911:195534.141372-76.700966SE8190°24-Apr-0911:376334.020988-76.554367SE8190°24-Apr-0911:376434.029088-76.554367SE8190°24-Apr-0911:374034.0215	1
24-Apr-0911:082934.062886-76.476010NW9160°24-Apr-0911:084434.067309-76.481896NW9290°24-Apr-0911:113034.117200-76.540516NW9290°24-Apr-0911:114534.124932-76.550406NW9290°24-Apr-0911:114634.128446-76.555005NW9390°24-Apr-0911:124734.141468-76.572734NW9390°24-Apr-0911:133234.177821-76.617597NW9290°24-Apr-0911:133334.171268-76.596036NW9390°24-Apr-0911:133334.171268-76.618321NW9390°24-Apr-0911:133334.164618-76.733617SE8190°24-Apr-0911:195334.164618-76.733617SE8290°24-Apr-0911:195534.141372-76.700966SE8360°24-Apr-0911:193734.029088-76.556001SE8290°24-Apr-0911:376334.029088-76.554367SE8190°24-Apr-0911:376434.029088-76.554367SE8190°24-Apr-0911:374034.0215	1
24-Apr-0911:084434.067309-76.481896NW9290°24-Apr-0911:113034.117200-76.540516NW9290°24-Apr-0911:114534.124932-76.550406NW9290°24-Apr-0911:114634.128446-76.555005NW9390°24-Apr-0911:124734.141468-76.572734NW9390°24-Apr-0911:134834.170821-76.617597NW9290°24-Apr-0911:133234.157560-76.596036NW9390°24-Apr-0911:133334.171268-76.618321NW9390°24-Apr-0911:143434.187332-76.643437NW9360°24-Apr-0911:195334.164618-76.733617SE8190°24-Apr-0911:195434.159609-76.725310SE8290°24-Apr-0911:193734.162582-76.730074SE8360°24-Apr-0911:376334.030129-76.556001SE8190°24-Apr-0911:376434.029088-76.554367SE8190°24-Apr-0911:374034.021506-76.542386SE8390°24-Apr-0911:374034.0215	1
24-Apr-0911:113034.117200-76.540516NW9290°24-Apr-0911:114534.124932-76.550406NW9290°24-Apr-0911:114634.128446-76.555005NW9390°24-Apr-0911:124734.141468-76.572734NW9390°24-Apr-0911:134834.170821-76.617597NW9290°24-Apr-0911:133234.157560-76.596036NW9390°24-Apr-0911:133334.171268-76.618321NW9390°24-Apr-0911:143434.187332-76.643437NW9360°24-Apr-0911:195334.164618-76.733617SE8190°24-Apr-0911:195434.159609-76.725310SE8290°24-Apr-0911:193734.162582-76.730074SE8360°24-Apr-0911:205534.141372-76.700966SE8190°24-Apr-0911:376334.030129-76.556001SE8290°24-Apr-0911:376434.029088-76.554367SE8190°24-Apr-0911:374034.021506-76.542386SE8390°24-Apr-0911:384133.9991	1
24-Apr-09 11:11 45 34.124932 -76.550406 NW 9 2 90° 24-Apr-09 11:11 46 34.128446 -76.555005 NW 9 3 90° 24-Apr-09 11:12 47 34.141468 -76.572734 NW 9 3 90° 24-Apr-09 11:13 48 34.170821 -76.617597 NW 9 3 90° 24-Apr-09 11:13 32 34.157560 -76.596036 NW 9 3 90° 24-Apr-09 11:13 32 34.171268 -76.618321 NW 9 3 90° 24-Apr-09 11:14 34 34.187332 -76.643437 NW 9 3 60° 24-Apr-09 11:19 53 34.164618 -76.733617 SE 8 1 90° 24-Apr-09 11:19 54 34.159609 -76.725310 SE 8 2 90° 24-Apr-09 11:20 55 34.141372 -76.700966 SE 8 1 90°	2
24-Apr-0911:114634.128446-76.555005NW9390°24-Apr-0911:124734.141468-76.572734NW9390°24-Apr-0911:134834.170821-76.617597NW9290°24-Apr-0911:133234.157560-76.596036NW9390°24-Apr-0911:133334.171268-76.618321NW9390°24-Apr-0911:143434.187332-76.643437NW9360°24-Apr-0911:195334.164618-76.733617SE8190°24-Apr-0911:195434.159609-76.725310SE8290°24-Apr-0911:193734.162582-76.700966SE8190°24-Apr-0911:205534.141372-76.700966SE8190°24-Apr-0911:376334.021506-76.554367SE8190°24-Apr-0911:376434.029088-76.554367SE8190°24-Apr-0911:374034.021506-76.542386SE8390°24-Apr-0911:384133.999129-76.512543SE8260°	1
24-Apr-09 11:12 47 34.141468 -76.572734 NW 9 3 90° 24-Apr-09 11:13 48 34.170821 -76.617597 NW 9 2 90° 24-Apr-09 11:13 32 34.157560 -76.596036 NW 9 3 90° 24-Apr-09 11:13 33 34.171268 -76.618321 NW 9 3 90° 24-Apr-09 11:14 34 34.187332 -76.643437 NW 9 3 60° 24-Apr-09 11:19 53 34.164618 -76.733617 SE 8 1 90° 24-Apr-09 11:19 54 34.159609 -76.725310 SE 8 2 90° 24-Apr-09 11:19 57 34.162582 -76.700766 SE 8 1 90° 24-Apr-09 11:20 55 34.141372 -76.700966 SE 8 1 90° 24-Apr-09 11:37 63 34.029088 -76.554001 SE 8 2 90°	2
24-Apr-0911:134834.170821-76.617597NW9290°24-Apr-0911:133234.157560-76.596036NW9390°24-Apr-0911:133334.171268-76.618321NW9390°24-Apr-0911:143434.187332-76.643437NW9360°24-Apr-0911:195334.164618-76.733617SE8190°24-Apr-0911:195434.159609-76.725310SE8290°24-Apr-0911:193734.162582-76.730074SE8360°24-Apr-0911:205534.141372-76.700966SE8190°24-Apr-0911:376334.029088-76.556001SE8290°24-Apr-0911:376434.029088-76.554367SE8190°24-Apr-0911:374034.021506-76.542386SE8390°24-Apr-0911:384133.999129-76.512543SE8260°	2
24-Apr-09 11:13 32 34.157560 -76.596036 NW 9 3 90° 24-Apr-09 11:13 33 34.171268 -76.618321 NW 9 3 90° 24-Apr-09 11:14 34 34.187332 -76.643437 NW 9 3 60° 24-Apr-09 11:19 53 34.164618 -76.733617 SE 8 1 90° 24-Apr-09 11:19 54 34.159609 -76.725310 SE 8 2 90° 24-Apr-09 11:19 37 34.162582 -76.730074 SE 8 3 60° 24-Apr-09 11:20 55 34.141372 -76.700966 SE 8 1 90° 24-Apr-09 11:37 63 34.030129 -76.556001 SE 8 1 90° 24-Apr-09 11:37 64 34.029088 -76.554367 SE 8 1 90° 24-Apr-09 11:37 40 34.021506 -76.542386 SE 8 3 90°	1
24-Apr-09 11:13 32 34.157560 -76.596036 NW 9 3 90° 24-Apr-09 11:13 33 34.171268 -76.618321 NW 9 3 90° 24-Apr-09 11:14 34 34.187332 -76.643437 NW 9 3 60° 24-Apr-09 11:19 53 34.164618 -76.733617 SE 8 1 90° 24-Apr-09 11:19 54 34.159609 -76.725310 SE 8 2 90° 24-Apr-09 11:19 37 34.162582 -76.730074 SE 8 3 60° 24-Apr-09 11:20 55 34.141372 -76.700966 SE 8 1 90° 24-Apr-09 11:37 63 34.030129 -76.556001 SE 8 1 90° 24-Apr-09 11:37 64 34.029088 -76.554367 SE 8 1 90° 24-Apr-09 11:37 40 34.021506 -76.542386 SE 8 3 90°	1
24-Apr-09 11:13 33 34.171268 -76.618321 NW 9 3 90° 24-Apr-09 11:14 34 34.187332 -76.643437 NW 9 3 60° 24-Apr-09 11:19 53 34.164618 -76.733617 SE 8 1 90° 24-Apr-09 11:19 53 34.164618 -76.733617 SE 8 1 90° 24-Apr-09 11:19 54 34.159609 -76.725310 SE 8 2 90° 24-Apr-09 11:19 37 34.162582 -76.730074 SE 8 3 60° 24-Apr-09 11:20 55 34.141372 -76.700966 SE 8 1 90° 24-Apr-09 11:37 63 34.030129 -76.556001 SE 8 1 90° 24-Apr-09 11:37 64 34.029088 -76.554367 SE 8 1 90° 24-Apr-09 11:37 40 34.021506 -76.542386 SE 8 3 90°	1
24-Apr-09 11:14 34 34.187332 -76.643437 NW 9 3 60° 24-Apr-09 11:19 53 34.164618 -76.733617 SE 8 1 90° 24-Apr-09 11:19 54 34.169609 -76.725310 SE 8 2 90° 24-Apr-09 11:19 37 34.162582 -76.730074 SE 8 3 60° 24-Apr-09 11:20 55 34.141372 -76.700966 SE 8 1 90° 24-Apr-09 11:37 63 34.030129 -76.556001 SE 8 1 90° 24-Apr-09 11:37 64 34.029088 -76.554367 SE 8 1 90° 24-Apr-09 11:37 40 34.021506 -76.542386 SE 8 3 90° 24-Apr-09 11:38 41 33.999129 -76.512543 SE 8 2 60°	1
24-Apr-09 11:19 53 34.164618 -76.733617 SE 8 1 90° 24-Apr-09 11:19 54 34.159609 -76.725310 SE 8 2 90° 24-Apr-09 11:19 37 34.162582 -76.730074 SE 8 3 60° 24-Apr-09 11:20 55 34.141372 -76.700966 SE 8 1 90° 24-Apr-09 11:37 63 34.030129 -76.556001 SE 8 1 90° 24-Apr-09 11:37 64 34.029088 -76.554367 SE 8 1 90° 24-Apr-09 11:37 40 34.021506 -76.542386 SE 8 3 90° 24-Apr-09 11:37 40 34.021506 -76.542386 SE 8 3 90° 24-Apr-09 11:38 41 33.999129 -76.512543 SE 8 2 60°	1
24-Apr-09 11:19 54 34.159609 -76.725310 SE 8 2 90° 24-Apr-09 11:19 37 34.162582 -76.730074 SE 8 3 60° 24-Apr-09 11:20 55 34.162582 -76.700966 SE 8 1 90° 24-Apr-09 11:37 63 34.030129 -76.556001 SE 8 2 90° 24-Apr-09 11:37 64 34.029088 -76.554367 SE 8 1 90° 24-Apr-09 11:37 40 34.021506 -76.542386 SE 8 3 90° 24-Apr-09 11:38 41 33.999129 -76.512543 SE 8 2 60°	1
24-Apr-09 11:19 37 34.162582 -76.730074 SE 8 3 60° 24-Apr-09 11:20 55 34.141372 -76.700966 SE 8 1 90° 24-Apr-09 11:37 63 34.030129 -76.556001 SE 8 2 90° 24-Apr-09 11:37 64 34.029088 -76.554367 SE 8 1 90° 24-Apr-09 11:37 40 34.021506 -76.542386 SE 8 3 90° 24-Apr-09 11:38 41 33.999129 -76.512543 SE 8 2 60°	1
24-Apr-09 11:37 63 34.030129 -76.556001 SE 8 2 90° 24-Apr-09 11:37 64 34.029088 -76.554367 SE 8 1 90° 24-Apr-09 11:37 40 34.021506 -76.542386 SE 8 3 90° 24-Apr-09 11:38 41 33.999129 -76.512543 SE 8 2 60°	2
24-Apr-09 11:37 64 34.029088 -76.554367 SE 8 1 90° 24-Apr-09 11:37 40 34.021506 -76.542386 SE 8 3 90° 24-Apr-09 11:38 41 33.999129 -76.512543 SE 8 2 60°	1
24-Apr-09 11:37 64 34.029088 -76.554367 SE 8 1 90° 24-Apr-09 11:37 40 34.021506 -76.542386 SE 8 3 90° 24-Apr-09 11:38 41 33.999129 -76.512543 SE 8 2 60°	1
24-Apr-09 11:38 41 33.999129 -76.512543 SE 8 2 60°	1
	1
24-Apr-09 12:20 80 33.925264 -76.550127 NW 7 3 90°	1
	1
24-Apr-09 12:46 61 34.103790 -76.783318 SE 7 2 60°	1
24-Apr-09 14:52 100 34.057227 -76.860930 SE 6 3 90°	1
24-Apr-09 14:52 101 34.039952 -76.838541 SE 6 1 90°	1
24-Apr-09 14:52 66 34.040780 -76.839376 SE 6 2 30°	1
24-Apr-09 14:53 102 34.018162 -76.809557 SE 6 2 45°	1
24-Apr-09 14:55 67 33.988536 -76.768749 SE 6 2 60°	1
24-Apr-09 14:56 103 33.975468 -76.751264 SE 6 2 90°	1
24-Apr-09 14:56 68 33.973914 -76.748907 SE 6 1 60°	1
24-Apr-09 14:57 104 33.940844 -76.704275 SE 6 3 120°	1
24-Apr-09 14:58 105 33.918651 -76.675768 SE 6 3 90°	1
24-Apr-09 14:58 70 33.914387 -76.670629 SE 6 3 60°	2
24-Apr-09 14:59 106 33.910982 -76.666686 SE 6 3 90°	1
24-Apr-09 14:59 107 33.901816 -76.655485 SE 6 3 90°	1
24-Apr-09 15:33 78 33.955538 -76.848630 NW 5 3 90°	2
24-Apr-09 15:35 117 34.003770 -76.913145 NW 5 3 90°	1

Date	Time	Way Point	Latitude	Longitude-1	Heading	Track Number	Angle out	Degree Forward	Best #
25-Apr-09	10:30	27	33.758465	-77.116488	NW	1	2	90°	1
12-May-09	9:52	13	33.940350	-76.966487	SE	4	2	90°	1
30-May-09	13:32	9	33.824461	-76.152444	NW	9	2	90°	1
30-May-09	13:45	13	34.082491	-76.493980	NW	9	3	90°	1
30-May-09	13:49	17	34.170325	-76.608701	NW	9	3	45°	1
30-May-09	14:00	23	34.020507	-76.537506	SE	8	1	45°	1
30-May-09	14:56	33	33.961199	-76.585128	NW	7	2	60°	1
30-May-09	15:01	35	34.069648	-76.735551	NW	7	2	60°	1
30-May-09	15:27	52	33.983569	-76.758342	SE	6	2	60°	1
30-May-09	15:47	58	33.766050	-76.476238	SE	6	2	60°	1
30-May-09	16:04	62	33.707423	-76.532603	NW	5	2	45°	1
30-May-09	16:08	47	33.796473	-76.643934	NW	5	3	60°	1
30-May-09	16:11	63	33.867255	-76.736276	NW	5	2	90°	1
31-May-09	9:30	16	34.101090	-76.524424	NW	9	2	45°	1
31-May-09	9:32	17	34.147939	-76.593653	NW	9	1	60°	1
31-May-09	12:10	53	33.776648	-76.880422	NW	3	3	90°	1
1-Jun-09	10:36	13	33.773081	-76.476520	NW	6	1	90°	1
1-Jun-09	11:52	39	34.086870	-76.629366	NW	8	2	140°	1
1-Jun-09	12:42	46	34.118759	-76.411411	NW	10	2	60°	1
1-Jun-09	12:44	47	34.171457	-76.471264	NW	10	2	135°	1
2-Jun-09	10:55	22	33.902160	-77.050108	NW	3	1	90°	1

Table 11 (Continued). All Caretta caretta sightings in the proposed USWTR site in Onslow Bay, NC for surveys conducted from July 2008 to June 2009.

Date	Time	Way Point	Latitude	Longitude-1	Heading	Track Number	Angle out	Degree Forward	Best #
1-Jun-09	12:48	49	34.228561	-76.544918	NW	10	3	120°	1

Table 12. All *Dermochelys coriacea* sightings in the proposed USWTR site in Onslow Bay, NC for surveys conducted from July 2008 to June 2009.

								_	
Date	Time	Way Point	Latitude	Longitude-1	Heading	Track Number	Angle out	Degree Forward	Best #
1-Aug-08	15:15	15	34.213689	-76.672559	NW	9	3	60°	1
2-Aug-08	9:57	11	33.803131	-76.658313	NW	5	2	110°	1
4-Aug-08	12:04	36	34.173503	-76.620823	SE	9	3	90°	1
4-Aug-08	13:01	49	34.227853	-76.552963	NW	10	2	90°	1
23-Nov-08	10:11	19	34.249053	-76.580497	SE	10	2	90°	1
23-Nov-08	10:17	20	34.141235	-76.441115	SE	10	1	90°	1
23-Nov-08	11:07	35	34.122138	-76.553819	NW	9	2	90°	1
23-Nov-08	14:18	65	34.027954	-76.820858	SE	6	2	90°	1
23-Nov-08	14:26	68	33.864839	-76.605419	SE	6	2	90°	1
23-Nov-08	15:07	75	33.847092	-76.842064	SE	4	2	90°	1
23-Nov-08	15:42	86	33.682273	-76.891332	SE	2	1	90°	1
23-Nov-08	15:43	87	33.665602	-76.869826	SE	2	2	90°	1
7-Feb-09	10:04	13	33.959397	-76.729074	NW	6	1	90°	1
7-Feb-09	10:17	16	34.022661	-76.674604	SE	7	4	90°	1
7-Feb-09	10:44	25	33.890859	-76.371861	NW	8	3	90°	1
7-Feb-09	11:25	37	33.885607	-76.106496	NW	10	2	45°	1
7-Feb-09	13:37	50	33.936493	-76.956787	SE	4	3	45°	1
5-Mar-09	10:23	26	34.147207	-76.71607	SE	8	2	90°	1
5-Mar-09	11:41	56	34.063284	-76.732753	NW	7	2	90°	2
5-Mar-09	11:55	64	33.958232	-76.732161	SE	6	2	60°	1
5-Mar-09	12:07	65	33.877663	-76.618751	SE	6	3	90°	1
5-Mar-09	16:00	107	33.697654	-76.913258	SE	2	1	90°	1
5-Mar-09	16:34	107	33.78494	-77.155645	NW	1	3	120°	1
24-Apr-09	10:03	14	34.111250	-76.398725	SE	10	3	90°	2
24-Apr-09	11:14	49	34.194347	-76.654788	NW	9	1	90°	1
24-Apr-09	11:39	65	33.991338	-76.503323	SE	8	2	90°	1
24-Apr-09	12:21	81	33.946672	-76.575784	NW	7	2	90°	2
24-Apr-09	12:38	90	34.052584	-76.715796	NW	7	3	90°	1
25-Apr-09	9:20	10	33.954420	-76.983899	NW	4	1	90°	1
25-Apr-09	9:21	11	33.967967	-77.003633	NW	4	2	90°	1
25-Apr-09	10:32	28	33.711090	-77.052273	NW	1	2	90°	1
30-May-09	15:24	40	34.043226	-76.842363	SE	6	3	60°	1
30-May-09	15:31	41	33.887193	-76.63428	SE	6	3	60°	1
1-Jun-09	11:55	33	34.155358	-76.718417	NW	8	2	90°	1
1-Jun-09	12:05	37	34.056448	-76.466167	SE	9	3	120°	1
2-Jun-09	14:24	52	33.844391	-76.188814		9	2	90°	1
2-Jun-09	14:32	55	34.030103	-76.429515	NW	9	1	90°	1

Table 13. All unidentified sea turtle sightings in the proposed USWTR site in Onslow Bay, NC for surveys conducted from July 2008 to June 2009.

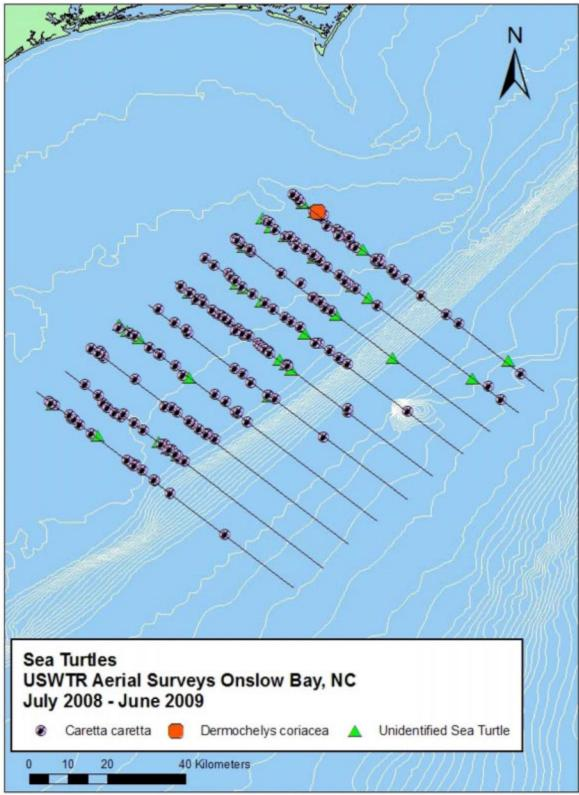


Figure 11. Loggerhead, leatherback and unidentified sea turtle sightings.

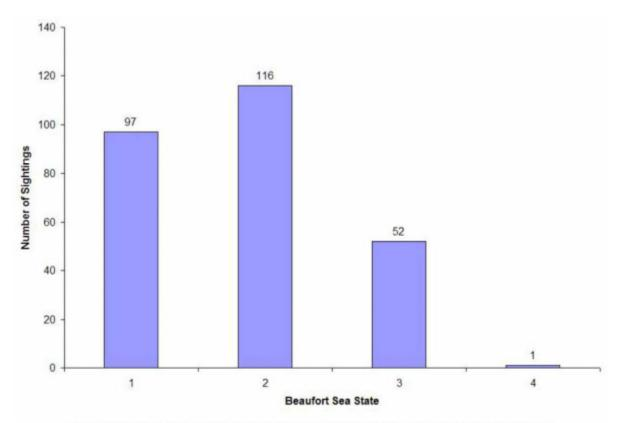


Figure 12a. Total number of sea turtle sightings by Beaufort Sea State in the proposed USWTR site in Onslow Bay, North Carolina during the July 2008 – June 2009 surveys.

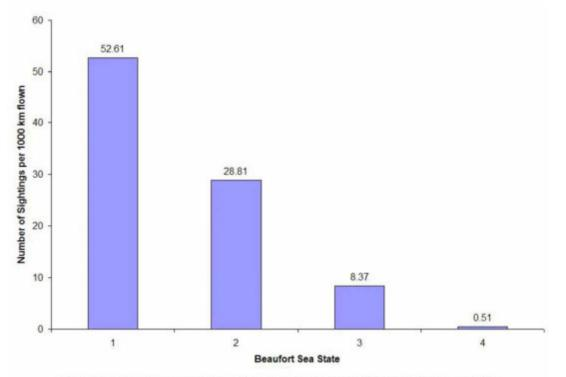


Figure 12b. Turtle sightings per 1000 km flown by Beaufort Sea State during the July 2008 – June 2009 surveys in the proposed USWTR site in Onslow Bay, North Carolina.

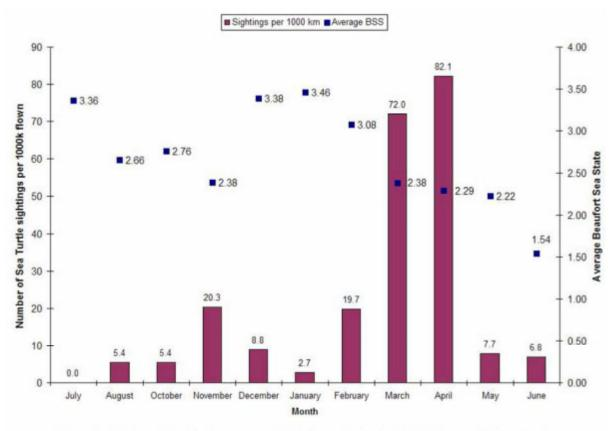


Figure 12c. Number of Sea Turtles seen per 1000 km flown during the July 2008 – June 2009 surveys in the proposed USWTR site in Onslow Bay, North Carolina.

Other Marine Vertebrate Sightings (Tables 14-17, Fig. 13)

Chondrichthyan fishes

A total of 14 sharks were observed throughout the survey period; hammerhead sharks (*Sphyrna* spp.) accounted for 78 percent of these sightings (n=11) (Table 14).

Twenty-seven manta rays (*Manta birostris*) were observed during the survey period. The majority of sightings (n=12) occurred during the February surveys (Table 15). There were also seven stingray sightings that could not be positively identified to species that were labeled as unidentified rays (Table 16).

Other fishes

Ocean sunfish (*Mola mola*) were encountered six times with no discernable spatial or temporal trends (Table 17).

Date	Time	Way Point	Latitude	Longitude-1	Heading	Track Number	Angle out	Degree Forward	Best #	Comments
15-Oct-08	15:23	60	33.919915	-76.285600	SE	9	2	11°	1	
23-Nov-08	15:22	70	33.767792	-76.874564	NW	3	2	90°	1	
7-Feb-09	10:46	26	33.939765	-76.433652	NW	8	2	45°	1	Hammerhead
7-Feb-09	10:47	23	33.941986	-76.436083	NW	8	3	90°	1	Hammerhead
5-Mar-09	12:16	72	33.665661	-76.342424	SE	6	3	90°	1	Hammerhead
5-Mar-09	16:02	110	33.639857	-76.836927	SE	2	2	90°	4	Hammerhead
24-Apr-09	12:19	53	33.898299	-76.510713	SE	7	3	60°	1	Hammerhead
30-May-09	13:43	12	34.049953	-76.451432	NW	9	3	90°	1	Hammerhead
31-May-09	10:34	32	33.800216	-76.383575	NW	7	3	90°	1	Hammerhead
31-May-09	10:48	37	34.10463	-76.784743	NW	7	3	90°	1	Hammerhead
2-Jun-09	10:26	16	33.685348	-76.629302	SE	4	4	90°	1	

Table 14. All shark sightings in the proposed USWTR site in Onslow Bay, NC for surveys conducted from July 2008 to June 2009.

Date	Time	Way Point	Latitude	Longitude-1	Heading	Track Number	Angle out	Degree Forward	Best #	Comments
23-Nov-08		16	33.989662	-76.246636	SE	10	3	90°	1	Large manta
23-Nov-08		62	33.960273	-76.862225	NW	5	2	90°	2	
22-Jan-09		17	33.548651	-76.584937	SE	3	3	45°	2	
7-Feb-09	11:35	35	34.019209	-76.282585	NW	10	2	60°	2	Below Surface
7-Feb-09	11:37	37	34.059904	-76.328800	NW	10	3	90°	1	
7-Feb-09	14:12	50	33.728410	-76.813923	NW	3	2	90°	1	
17-Feb-09		10	33.731035	-76.293904	SE	7	3	90°	2	
17-Feb-09	10:40	11	33.669269	-76.211215	SE	7	3	90°	1	
17-Feb-09		14	33.79302	-76.247628	NW	8	3	90°	1	
17-Feb-09		27	33.662654	-76.993829	NW	1	2	90°	2	Two manta rays
17-Feb-09	14:56	41	33.923845	-76.288003	SE	9	2	90°	2	
4-Mar-09	9:48	7	33.621785	-76.423133	SE	5	2	90°	1	
4-Mar-09	9:56	10	33.648188	-76.323446	NW	6	2	90°	1	
4-Mar-09	10:25	18	33.999432	-76.644062	SE	7	3	90°	1	
4-Mar-09	14:48	47	33.697078	-76.774192	NW	3	2	90°	1	
5-Mar-09	9:49	14	33.835216	-76.049972	SE	10	4	90°	1	
28-May-09	10:04	16	33.631837	-76.822565	NW	2	1	90°	1	Dark grey manta
28-May-09	11:12	32	33.962867	-76.995137	NW	4	1	90°	1	Light grey manta
31-May-09	9:42	22	34.072924	-76.609366	SE	8	1	60°	1	Brown-colored manta
1-Jun-09	14:56	58	33.882602	-76.887040	SE	4	1	60°	1	Brown-colored manta
2-Jun-09	14:55	60	33.920512	-76.407837	SE	8	3	110°	1	Circle for manta ray

Table 15. All Manta birostris sightings in the proposed USWTR site in Onslow Bay, NC for surveys conducted from July 2008 to June 2009.

Date	Time	Way Point	Latitude	Longitude-1	Heading	Track Number	Angle out	Degree Forward	Best #	Comments
4-Mar-09	9:55	8	33.633595	-76.305435	NW	6	1	90°	1	Yellow-brown large ray
4-Mar-09	10:39	18	33.704174	-76.259061	SE	7	2	90°	1	Large yellow stingray
4-Mar-09	10:39	18	33.704174	-76.259061	SE	7	2	90°	1	Large yellow stingray
5-Mar-09	9:42	13	33.964032	-76.208425	SE	10	1	90°	2	Two large yellow/brown rays
5-Mar-09	11:04	44	33.774620	-76.222852	SE	8	2	100°	1	Large yellow/brown ray
5-Mar-09	15:36	84	33.592176	-76.642626	NW	3	2	90°	1	Large brown ray

Table 16. All unidentified ray sightings in the proposed USWTR site in Onslow Bay, NC for surveys conducted from July 2008 to June 2009.

Date	Time	Way Point	Latitude	Longitude-1	Heading	Track Number	Angle out	Degree Forward	Best #
7-Feb-09	10:22	19	33.921963	-76.542083	SE	7	2	90°	1
5-Mar-09	10:51	39	33.952648	-76.46143	SE	8	3	100°	1
5-Mar-09	15:43	101	33.75787	-76.862445	NW	3	3	90°	1
24-Apr-09	11:43	67	33.919818	-76.385878	SE	8	1	90°	1
24-Apr-09	15:35	79	34.004660	-76.914460	NW	5	1	90°	1
25-Apr-09	9:21	7	33.961913	-76.994609	NW	4	1	90°	1

Table 17. All Mola mola sightings in the proposed USWTR site in Onslow Bay, NC for surveys conducted from July 2008 to June 2009.

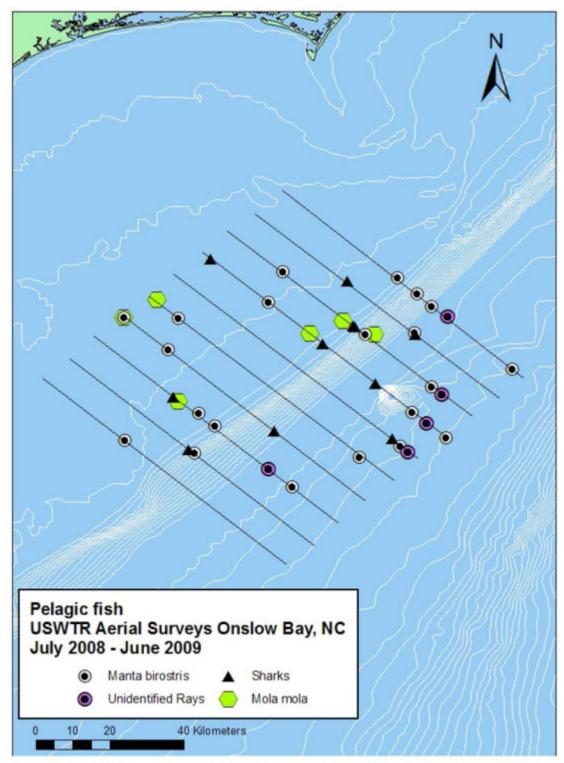


Figure 13. Ocean sunfish, Manta ray and shark sightings.

Vessel Sightings

Commercial (Table 18, Fig. 14)

A total of 57 commercial vessels were seen during the study. This category includes tankers, container/cargo vessels, and car carriers.

						-		1		
						5		Degree Forward		
						Track Number		Ň		
		Point		-ongitude-1		'n	Ħ	Ъ		Comments
500 °C	1000	P P	pr	itro	i i	z	0	ee	#	me
Date	Time	Way I	_atitude	<u>Bu</u>	Heading	act	Angle out	gr	Best	E
						_				
16-Jul-08	9:20	5	34.187347	-76.50110	SE	10	2	45°	1	Tanker bardge
16-Jul-08	9:21	5	34.182093	-76.494756	SE	10	4	110°	1	Tanker
16-Jul-08	9:21	6	34.171135	-76.48098	SE	10	5	30°	1	Large container
16-Jul-08	9:28	8	34.036359	-76.30324	SE	10	5	30°	1	Container Vessel
16-Jul-08	10:19	18	33.946815	-76.448735	SE	8	4	90°	1	Car carrier
16-Jul-08	14:28	45	33.606441	-76.933005	SE	1	1	90°	1	Tanker
17-Jul-08	9:28	4	34.176095	-76.484963	SE	10	4	90°	1	Large tanker
17-Jul-08	11:36	39	33.840782	-76.56245	SE	6	5	30°	1	Roll on roll off
17-Jul-08	12:15	29	33.617311	-76.283784	SE	6	3	70°	1	Cargo vessel
17-Jul-08	15:16	57	33.752289	-77.109885	SE	1	4	90°	1	Large cargo vessel
17-Jul-08	16:42	72	33.518244	-76.67309	NW	2	3	45°	1	Large cargo vessel
17-Jul-08	16:55	74	33.772607	-77.010308	NW	2	5	60°	2	Tug and Barge
1-Aug-08	14:33	4	34.148778	-76.452684	SE	10	4	120°	1	Large container vessel
1-Aug-08	16:04	22	34.035424	-76.691059	NW	7	4	45°	1	Large cargo vessel
2-Aug-08	9:48	14	33.630587	-76.434071	NW	5	2	30°	1	Large tanker
3-Aug-08	10:01	4	33.520698	-76.410762	SE	4	2	45°	1	Cargo vessel
3-Aug-08	10:15	8	33.627367	-76.693579	NW	3	4	45°	1	Resight of cargo vessel
4-Aug-08	9:46	7	33.606994	-76.796372	NW	2	3	90°	1	Large container vessel
4-Aug-08	9:55	9	33.780773	-77.017829	NW	2	2	110°	1	Large container vessel
4-Aug-08	11:32	29	33.865298	-76.341077	NW	8	4	90°	1	Large container vessel
4-Aug-08	12:06	37	34.13951	-76.574947	SE	9	4	90°	1	Barge
15-Oct-08	10:46	20	33.550513	-76.593242	NW	3	4	90°	1	Car carrier, 4-5 NM off, heading North
15-Oct-08	14:29	46	33.759297	-76.329095	SE	7	1	60°	1	Container vessel
15-Oct-08	14:41	40	33.799919	-76.254886	NW	8	1	45°	1	Large container vessel heading North
15-Oct-08	14:54	54	33.944438	-76.444453	NW	8	4	90°	1	Container vessel
15-Oct-08	15:46	64	33.984757	-76.241075	NW	10	3	30°	1	Container vessel, heading South
16-Oct-08	9:53	7	33.919965	-76.284417	NW	9	4	90°	1	Container vessel
16-Oct-08	14:05	34	33.762071	-76.729207	SE	4	4	45°	1	Large RORO
23-Nov-08	10:32	25	33.868158	-76.085522	SE	10	2	90°	1	Container vessel
23-Nov-08	11:00	23	33.976879	-76.361979	NW	9	3	60°	1	Large container vessel
23-Nov-08	11:39	33	33.788882	-76.241009	SE	8	4	60°	1	Large container vessel
23-Nov-08	11:40	46	33.809562	-76.267634	SE	8	2	45°	1	Tanker
23-Nov-08	11:54	37	33.811709	-76.399341	NW	7	1	60°	1	Large container
23-Nov-08	15:02	65	33.935387	-76.95964	SE	4	4	60°	1	Container
30-Dec-08	14:59	33	33.719661	-76.674984	NW	4	4	20°	1	Large container
30-Dec-08	15:04	34	33.812933	-76.798064	NW	4	3	90°	1	Large container RORO
30-Dec-08	15:04	29	33.823562	-76.812431	NW	4	4	40°	1	Large tanker
22-Jan-09	9:53	4	33.754067	-77.113782	SE	1	3	45°	1	Container vessel
22-Jan-09	9:59	7	33.617869	-76.935600	SE	1	1	20°	1	Large container vessel
7-Feb-09	14:01	46	33.472942	-76.491156	NW	3	4	30°	1	Tug boat
7-Feb-09	14:10	47	33.673640	-76.744927	NW	3	3	30°	1	Large container vessel
4-Mar-09	10:27	20	33.956903	-76.581816	SE	7	4	60°	1	Large container heading North
4-Mar-09	14:06	_	33.895674	-76.912028	SE	4	3	30°	1	Large container heading North
5-Mar-09	10:05	20	34.033383	-76.429585	NW	9	4	45°	1	Large tanker
5-Mar-09	10:59	42	33.887004	-76.369626	SE	8	3	30°	1	Tanker
5-Mar-09	12:18	73	33.635457	-76.307029	SE	6	3	90°	1	Large cargo vessel
5-Mar-09	15:34	98	33.523391	-76.558751	NW	3	3	60°	1	Cargo vessel
5-Mar-09	16:06	96	33.529684	-76.696443	SE	2	4	45°	1	Cargo vessel
5-Mar-09	16:06	115	33.664293	-76.99914	NW	2	4	45 30°	1	Large cargo vessel
						_	_			
25-Apr-09	9:10	4	33.717729	-76.678451	NW	4	1	60° 90°	1	Large container
25-Apr-09	9:14	7	33.814184	-76.795686	NW	4	4	90	1	Large container vessel

Table 18. All commercial vessel sightings in the proposed USWTR site in Onslow Bay, NC for surveys conducted from July 2008 to June 2009.

Date	Time	Way Point	Latitude	Longitude-1	Heading	Track Number	Angle out	Degree Forward	Best #	Comments
12-May-09	9:53	12	33.902390	-76.916227	SE	4	4	45°	1	Tanker
12-May-09	10:25	19	33.668301	-76.746463	NW	3	4	65°	1	Container vessel
12-May-09	10:26	20	33.693205	-76.777495	NW	3	4	60°	1	Tanker heading North
12-May-09	10:26	20	33.698030	-76.783474	NW	3	4	50°	1	Container vessel
12-May-09	10:48	26	33.665392	-76.871039	SE	2	4	60°	1	Large container heading South
12-May-09	11:08	31	33.485518	-76.759674	NW	1	4	60°	1	Roll on roll off
28-May-09	13:23	39	33.977910	-76.882768	SE	5	4	30°	1	Container ship
28-May-09	14:32	55	33.957779	-76.592999	SE	7	3	15°	1	Container vessel
30-May-09	14:12	27	33.760874	-76.200149	SE	8	3	30°	1	Cargo vessel
30-May-09	13:16	13	34.052162	-76.320504	SE	10	4	90°	1	Container ship
30-May-09	14:47	42	33.750939	-76.324048	NW	7	1	90°	1	Container ship
31-May-09	10:25	28	33.734337	-76.169646	SE	8	4	15°	1	Car carrier
31-May-09	14:22	66	33.609065	-76.92841	SE	1	2	90°	1	Container ship
1-Jun-09	10:46	12	33.998976	-76.781951	NW	6	4	90°	1	Tug and Barge
1-Jun-09	15:16	69	33.460745	-76.478690	NW	3	2	90°	1	Cargo vessel
1-Jun-09	16:29	71	33.528321	-76.692316	SE	2	4	60°	1	Tanker
1-Jun-09	17:08	76	33.545348	-76.837142	NW	1	1	60°	1	Large tug boat
2-Jun-09	11:33	27	33.526005	-76.682515	SE	2	4	110°	1	Cargo vessel
2-Jun-09	14:09	49	34.004389	-76.266916	SE	10	4	45°	1	Car carrier
2-Jun-09	14:58	62	33.888906	-76.369827	SE	8	1	90°	1	Tug and Barge

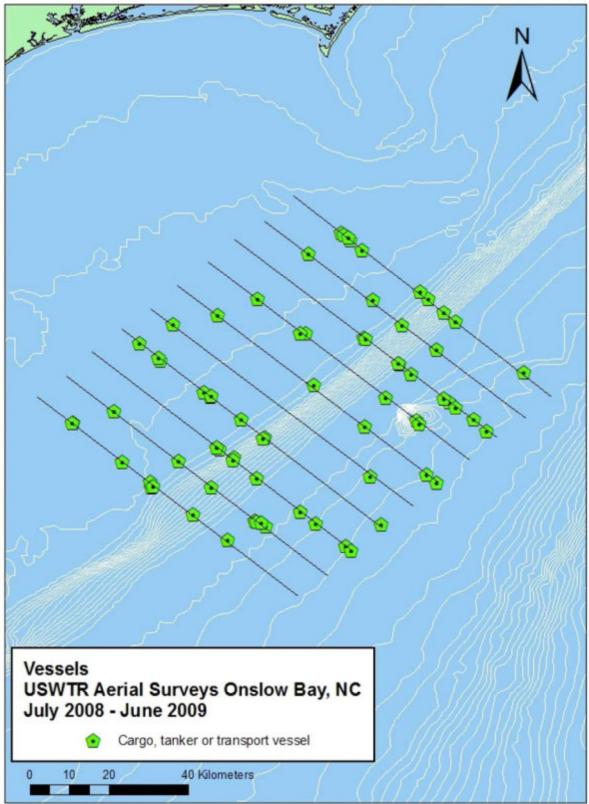


Figure 14. Large commercial shipping vessel sightings.

Military (Table 19, Fig. 15)

A total of 25 U.S. Military vessels were observed in the study site.

Date	Time	Way Point	Latitude	Longitude-1	Heading	Track Number	Angle out	Degree Forward	Best #	Comments
16-Jul-08	11:18	31	33.685111	-76.365502	SE	6	4	90°	1	Navy warship
16-Jul-08	16:29	45	33.851675	-76.83873	NW	4	2	60°	1	Navy vessel
17-Jul-08	12:11	46	33.678059	-76.363175	SE	6	3	90°	1	Military
17-Jul-08	12:25	51	33.726008	-76.542013	NW	5	3	45°	7	Line of military vessels
17-Jul-08	15:47	43	33.541936	-76.444718	NW	4	4	45°	1	Navy war ship
17-Jul-08	15:51	63	33.634754	-76.560937	NW	4	4	90°	1	Military vessel
17-Jul-08	15:51	45	33.624271	-76.547502	NW	4	3	90°	1	Navy war ship
17-Jul-08	15:53	46	33.674114	-76.614212	NW	4	3	60°	1	Navy war ship
7-Feb-09	10:49	29	33.982600	-76.494905	NW	8	6	90°	1	Military vessels
4-Mar-09	11:33	26	33.883448	-76.231747	SE	9	1	90°	1	USCG Cutter
24-Apr-09	11:50	69	33.807221	-76.271981	SE	8	3	90°	1	Navy aircraft carrier
24-Apr-09	15:06	110	33.745687	-76.446712	SE	6	4	45°	1	
25-Apr-09	9:10	6	33.735821	-76.702668	NW	4	4	60°	1	Navy vessel
25-Apr-09	9:50	16	33.409873	-76.541904	NW	2	4	60°	2	Navy frigate and submarine
31-May-09	11:53	47	33.550494	-76.447359	SE	4	2	45°	1	Frigate
31-May-09	15:33	75	33.835725	-76.048668	NW	10	3	45°	1	Frigate
2-Jun-09	14:14	49	33.90456	-76.137616	SE	10	4	10°	1	Large Navy vessel
2-Jun-09	14:24	53	33.835210	-76.175465	NW	9	4	90°	1	Navy vessel

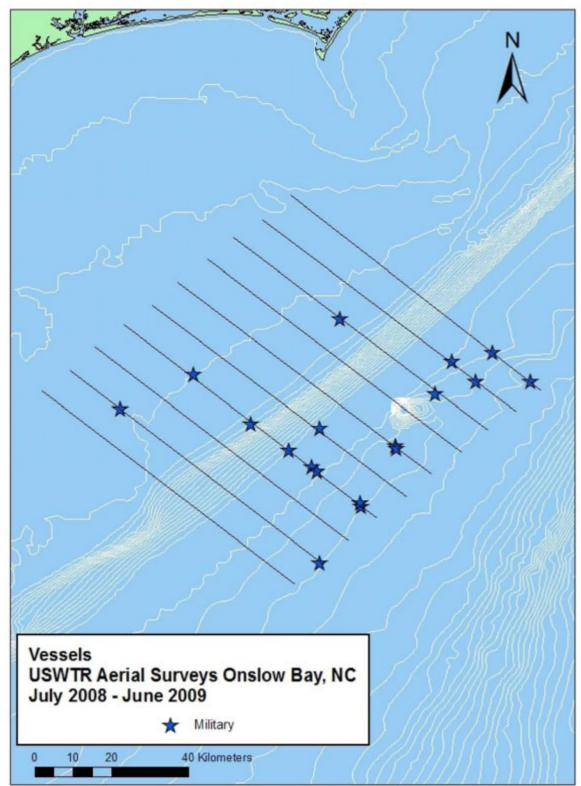


Figure 15. Military vessel sightings.

Recreational (Table 20, Fig. 16)

The most commonly sighted type of vessel in the survey area were recreational fishing vessels (n=334), with the majority of sightings occurring at or shoreward of the continental shelf break.

B F<			_								
16-Jul-08 9:17 3 34.25831 -76.58709 SE 10 3 90° 1 Recreational fishing vessel 16-Jul-08 9:19 4 34.2183 -76.53096 SE 10 4 90° 1 Recreational fishing vessel 16-Jul-08 9:19 4 34.22262 -76.54397 SE 10 4 45° 1 Recreational fishing vessel 16-Jul-08 10:21 15 34.15887 -76.59747 NW 9 90° 1 Recreational fishing vessel 16-Jul-08 10:12 21 34.01300 -76.63212 NW 7 30° 1 Recreational fishing vessel 16-Jul-08 14:20 42 33.84263 -76.63917 SE 1 4 90° 1 Recreational fishing vessel 16-Jul-08 15:15 57 33.84263 -76.82495 NW 4 90° 1 Recreational fishing vessel 16-Jul-08 15:15 56 33.84263 -76.82495 NW 4 90° 1 Recreational fishing vessel	Date	Time	Way Point	Latitude	Longitude-1	Heading	Track Number	Angle out	Degree Forward	Best #	Comments
16-Jul-08 9:18 3 34.24197 -76.56703 SE 10 4 90° 1 Recreational fishing vessel 16-Jul-08 9:19 4 34.22183 -76.53096 SE 10 4 90° 1 Recreational fishing vessel 16-Jul-08 9:09 1 34.15987 -76.59747 NW 9 4 90° 1 Recreational fishing vessel 16-Jul-08 10:02 15 34.15987 -76.764278 SE 8 18.00° 1 Recreational fishing vessel 16-Jul-08 10:52 21 34.0100 -76.65912 NW 7 3 00° 1 Recreational fishing vessel 16-Jul-08 14:27 44 33.82670 -77.69793 SE 3 90° 1 Recreational fishing vessel 16-Jul-08 15:15 56 33.84285 -76.82495 NW 4 90° 1 Recreational fishing vessel 16-Jul-08 15:15 56 33.84245 -76.82495 NW 4 90° 1 Recreational fishing vessel				34.25831	-76.58709	SE	10	2			Recreational fishing vessel
16-Jul-08 9:19 4 34.2262 -76.59747 NW 9 4 90° 1 Recreational fishing vessel 16-Jul-08 10:02 15 34.15987 -76.59747 NW 9 4 90° 1 Mecreational fishing vessel 16-Jul-08 10:52 21 34.01300 -76.65912 NW 7 3 90° 1 Recreational fishing vessel 16-Jul-08 14:27 44 33.62612 -76.95917 SE 1 4 90° 1 Recreational fishing vessel 16-Jul-08 15:15 56 33.86403 -76.99879 SE 3 3 90° 1 Recreational fishing vessel 16-Jul-08 15:15 56 33.86403 -76.99879 SE 3 30° 1 Unid vessel 16-Jul-08 15:15 57 33.84235 -76.28429 NW 4 30° 1 Recreational fishing vessel 17-Jul-08 9:30 3 34.14722 -76.44651 SE 10° 1 Recreational fishing vessel											
16-Jul-08 9:19 4 34.2262 -76.59747 NW 9 4 90° 1 Recreational fishing vessel 16-Jul-08 10:02 15 34.15987 -76.59747 NW 9 4 90° 1 Mecreational fishing vessel 16-Jul-08 10:52 21 34.01300 -76.65912 NW 7 3 90° 1 Recreational fishing vessel 16-Jul-08 14:27 44 33.62612 -76.95917 SE 1 4 90° 1 Recreational fishing vessel 16-Jul-08 15:15 56 33.86403 -76.99879 SE 3 3 90° 1 Recreational fishing vessel 16-Jul-08 15:15 56 33.86403 -76.99879 SE 3 30° 1 Unid vessel 16-Jul-08 15:15 57 33.84235 -76.28429 NW 4 30° 1 Recreational fishing vessel 17-Jul-08 9:30 3 34.14722 -76.44651 SE 10° 1 Recreational fishing vessel	16-Jul-08	9:19	4	34.21183	-76.53096	SE	10	4	90°	1	Recreational fishing vessel
			4					4		1	
$\begin{array}{c c c c c c c c c c c c c c c c c c c $			15				9			1	
$\begin{array}{c c c c c c c c c c c c c c c c c c c $			19			SE	8	1	80°	1	Recreational fishing vessel
16-Jul-08 11:05 24 33.7876 -77.14290 SE 1 3 90° 1 Recreational fishing vessel 16-Jul-08 14:27 44 33.62612 -76.95817 SE 1 40° 1 Recreational fishing vessel 16-Jul-08 15:15 57 33.85070 -76.97993 SE 3 90° 1 Recreational fishing vessel 16-Jul-08 15:15 56 33.84205 -76.82495 NW 4 90° 1 Recreational fishing vessel 17-Jul-08 9:30 3 34.14722 -76.43615 SE 10 2 90° 1 Recreational fishing vessel 17-Jul-08 9:30 5 34.14122 -76.43615 SE 10 2 90° 1 Recreational fishing vessel 17-Jul-08 10:36 6 34.01862 -76.28129 SE 10 4 60° 1 Recreational fishing vessel 17-Jul-08 10:31 65 33.87526 -77.0939 SE 3 4 30° 1 Recreational fishing vessel		10:52	21				7	3		1	
16-Jul-08 14:20 42 33.78276 -77.14290 SE 1 3 90° 1 Recreational fishing vessel 16-Jul-08 18:515 57 33.85070 -76.998979 SE 3 100° 1 Recreational fishing vessel 16-Jul-08 16:515 56 33.86403 -76.998979 SE 3 30° 1 Unid vessel 16-Jul-08 16:29 64 33.423195 -76.55654 SE 10 2 00° 1 Recreational fishing vessel 17-Jul-08 9:30 3 34.14722 -76.44651 SE 10 2 00° 1 Recreational fishing vessel 17-Jul-08 9:30 5 34.14129 -76.23129 SE 10 40° 1 Recreational fishing vessel 17-Jul-08 10:36 20 34.01032 -76.52666 SE 8 1 90° 1 Recreational fishing vessel 17-Jul-08 10:61 65 33.87526 -77.00939 SE 3 4 30° 1 Recreational fishing vessel	16-Jul-08	11:05	24				6	4	45°	1	
16-Jul-08 14:27 44 33.62612 -76.95817 SE 1 4 90° 1 Recreational fishing vessel 16-Jul-08 15:15 57 33.86070 -76.9979 SE 3 90° 1 Recreational fishing vessel 16-Jul-08 15:15 56 33.84285 -76.82495 NW 4 3 90° 1 Recreational fishing vessel 17-Jul-08 9:30 3 34.14722 -76.43619 SE 10 2 90° 1 Recreational fishing vessel 17-Jul-08 9:30 5 34.14122 -76.43819 SE 10 2 90° 1 Recreational fishing vessel 17-Jul-08 9:30 6 34.01032 -76.52666 SE 8 1 90° 1 Recreational fishing vessel 17-Jul-08 16:12 68 33.8756 -77.0939 SE 3 4.30° 1 17-Jul-08 16:12 63 34.25683 -76.58375 SE 10 2 90° 1 Recreational fishing vessel							1	3		1	
16-Jul-08 15:15 57 33.85070 -76.97993 SE 3 90° 1 Unid vessel 16-Jul-08 15:15 56 33.84285 -76.82495 NW 4 3 90° 1 Unid vessel 17-Jul-08 9:25 3 34.14722 -76.55654 SE 10 2 90° 1 Dive boat on anchor 17-Jul-08 9:30 5 34.14129 -76.44651 SE 10 2 90° 1 Recreational fishing vessel 17-Jul-08 9:36 6 34.01032 -76.52666 SE 8 1 90° 1 Recreational fishing vessel 17-Jul-08 10:36 20 34.01032 -76.52666 SE 8 1 90° 1 Recreational fishing vessel 17-Jul-08 10:61 6 33.8526 -77.00939 SE 3 4 30° 1 Recreational fishing vessel 17-Jul-08 16:52 53 33.71678 -76.58710 SE 10 2 90° 1 Recreational fishing vessel	16-Jul-08	14:27	44		-76.95817		1		90°	1	
16-Jul-08 15:15 56 33.86403 -76.99879 SE 3 3 90° 1 Recreational fishing vessel 17-Jul-08 9:25 3 34.23195 -76.82495 NW 4 3 90° 1 Recreational fishing vessel 17-Jul-08 9:30 5 34.14129 -76.44651 SE 10 2 90° 1 Recreational fishing vessel 17-Jul-08 9:36 6 34.01862 -76.52666 SE 8 1 90° 1 Recreational fishing vessel 17-Jul-08 10:36 20 34.01032 -76.52666 SE 8 1 90° 1 Recreational fishing vessel 17-Jul-08 16:12 63 33.87526 -77.00939 SE 3 4 30° 1 Recreational fishing vessel 17-Jul-08 16:12 63 34.23047 -76.58835 SE 10 3 90° 1 Recreational fishing vessel 17-Jul-08 16:22 53 33.71678 -76.29715 SE 10 3 90°	the second se						_	2		_	
16-Jul-08 16:29 64 33.84285 -76.82495 NW 4 3 90° 1 Recreational fishing vessel 17-Jul-08 9:30 3 34.14722 -76.44651 SE 10 2 90° 1 Recreational fishing vessel 17-Jul-08 9:30 5 34.14122 -76.43819 SE 10 2 90° 1 Recreational fishing vessel 17-Jul-08 9:36 6 34.01862 -76.28129 SE 10 4 60° 1 Recreational fishing vessel 17-Jul-08 10:41 10:36 20 34.01032 -76.52666 SE 8 1 90° 1 Recreational fishing vessel 17-Jul-08 16:11 65 33.85343 -76.84717 NW 4 3 45° 1 17-Jul-08 16:52 53 33.71678 -76.59716 NW 2 30° 1 Recreational fishing vessel 1-Aug-08 14:29 3 42.2147 -76.55710 SE 10 2 90° 1 Recreational fish										_	
17-Jul-08 9:25 3 34.23195 -76.55654 SE 10 2 90° 1 Dive boat on anchor 17-Jul-08 9:30 5 34.14722 -76.44651 SE 10 2 60° 1 Recreational fishing vessel 17-Jul-08 9:30 6 34.0162 -76.28129 SE 10 4 60° 1 Recreational fishing vessel 17-Jul-08 10:36 20 34.01032 -76.52666 SE 8 1 90° 1 Recreational fishing vessel 17-Jul-08 16:01 68 33.85343 -76.4026 SE 8 4 90° 1 17-Jul-08 16:12 68 33.87526 -77.0039 SE 3 4 30° 1 Recreational fishing vessel 1-Aug-08 14:29 3 34.2568 -76.58355 SE 10 3 90° 1 Recreational fishing vessel 1-Aug-08 14:39 6 34.0240 -76.29815 SE 10 3 90° 1 Recreational fishing vessel			_		and the second se					1	
17-Jul-08 9:30 3 34.14722 -76.43611 SE 10 2 60° 1 Recreational fishing vessel 17-Jul-08 9:36 6 34.01862 -76.28129 SE 10 4 60° 1 Recreational fishing vessel 17-Jul-08 10:36 2 34.01032 -76.52866 SE 8 1 90° 1 Recreational fishing vessel 17-Jul-08 10:41 22 33.91490 -76.40026 SE 8 4 90° 1 17-Jul-08 16:12 68 33.87526 -77.00399 SE 3 4 30° 1 Recreational fishing vessel 17-Jul-08 16:52 53 3.71678 -76.59775 NW 2 3 90° 1 Recreational fishing vessel 1-Aug-08 14:29 3 34.25683 -76.58710 SE 10 2 90° 1 Recreational fishing vessel 1-Aug-08 14:39 5 4.02440 -76.29715 SE 10 3 90° 1 Recreational fishing ve			_			_				_	
17-Jul-08 9:30 5 34.14129 -76.43819 SE 10 2 90° 1 Recreational fishing vessel 17-Jul-08 9:36 6 34.01082 -76.28129 SE 10 4 60° 1 Recreational fishing vessel 17-Jul-08 10:31 22 33.91490 -76.40026 SE 8 4 90° 1 Recreational fishing vessel 17-Jul-08 16:01 65 33.87526 -77.00939 SE 3 4 30° 1 Recreational fishing vessel 17-Jul-08 16:52 53 33.71678 -76.93775 NW 2 3 90° 1 Recreational fishing vessel 1-Aug-08 14:29 3 42.23147 -76.5835 SE 10 2 90° 1 Recreational fishing vessel 1-Aug-08 14:39 6 34.02400 -76.29715 SE 10 2 30° 2 Recreational fishing vessel 1-Aug-08 14:40 6 33.9415 -76.25044 SE 10 3 45° <											
17-Jul-08 9:36 6 34.01862 -76.28129 SE 10 4 60° 1 Recreational fishing vessel 17-Jul-08 10:36 20 34.01032 -76.52666 SE 8 1 90° 1 Recreational fishing vessel 17-Jul-08 16:01 65 33.85343 -76.4026 SE 8 4 90° 1 17-Jul-08 16:12 68 33.87526 -77.0939 SE 3 4.30° 1 Recreational fishing vessel 17-Jul-08 16:12 68 33.87526 -77.0939 SE 1 Recreational fishing vessel 1-Aug-08 14:27 3 34.25683 -76.55710 SE 10 2 90° 1 Recreational fishing vessel 1-Aug-08 14:39 6 34.02440 -76.29715 SE 10 3 90° 1 Recreational fishing vessel 1-Aug-08 15:01 12 33.9415 -76.29044 SE 10 3 45° 1 Recreational fishing vessel 1-Aug-08 15:01							_				
17-Jul-08 10:36 20 34.01032 -76.52666 SE 8 1 90° 1 Recreational fishing vessel 17-Jul-08 10:41 22 33.91490 -76.40026 SE 8 4 90° 1 17-Jul-08 16:12 68 33.87526 -77.00939 SE 3 4 30° 1 Recreational fishing vessel 17-Jul-08 16:52 53 33.71678 -76.593775 NW 2 3 90° 1 Recreational fishing vessel 1-Aug-08 14:27 3 34.25683 -76.58835 SE 10 3 45° 1 Head boat 1-Aug-08 14:29 3 34.2147 -76.5710 SE 10 2 90° 1 Recreational fishing vessel 1-Aug-08 14:39 6 34.02908 -76.25094 SE 10 3 90° 1 Recreational fishing vessel 1-Aug-08 15:01 11 33.99207 -76.29881 NW 9 2 30° 1 Recreational fishing vessel </td <td></td> <td></td> <td></td> <td></td> <td></td> <td></td> <td></td> <td></td> <td></td> <td>-</td> <td></td>										-	
17-Jul-08 10:41 22 33.91490 -76.40026 SE 8 4 90° 1 17-Jul-08 16:12 68 33.85343 -76.84717 NW 4 3 45° 1 17-Jul-08 16:52 53 33.71678 -76.93775 NW 2 3 90° 1 Recreational fishing vessel 1-Aug-08 14:27 3 34.25683 -76.58710 SE 10 2 90° 1 Recreational fishing vessel 1-Aug-08 14:29 3 34.23147 -76.55710 SE 10 3 90° 1 Recreational fishing vessel 1-Aug-08 14:39 6 34.02908 -76.29715 SE 10 3 90° 1 Recreational fishing vessel 1-Aug-08 14:40 6 33.99415 -76.29811 SE 10 3 45° 2 Recreational fishing vessel 1-Aug-08 15:01 12 33.9112 -76.29865 NW 9 2 30° 1 Recreational fishing vessel 1-A					-76.52666			_		_	
17-Jul-08 16:01 65 33.85343 -76.84717 NW 4 3 45° 1 17-Jul-08 16:12 68 33.87526 -77.00939 SE 3 4 30° 1 Recreational fishing vessel 17-Jul-08 16:52 53 33.71678 -76.93775 NW 2 3 90° 1 Recreational fishing vessel 1-Aug-08 14:27 3 34.25683 -76.58835 SE 10 3 45° 1 Head boat 1-Aug-08 14:29 3 34.23147 -76.59715 SE 10 2 90° 1 Recreational fishing vessel 1-Aug-08 14:39 6 34.02440 -76.29111 SE 10 3 45° 2 Recreational fishing vessel 1-Aug-08 15:01 11 33.99112 -76.29881 NW 9 4 45° 1 Recreational fishing vessel 1-Aug-08 15:01 12 33.91912 -76.32492 NW 9 2 30° 1 Recreational fishing vessel </td <td></td> <td></td> <td></td> <td></td> <td></td> <td></td> <td>_</td> <td></td> <td></td> <td></td> <td></td>							_				
17-Jul-08 16:12 68 33.87526 -77.00939 SE 3 4 30° 1 Recreational fishing vessel 17-Jul-08 16:52 53 33.71678 -76.93775 NW 2 3 90° 1 Recreational fishing vessel 1-Aug-08 14:27 3 34.25683 -76.58835 SE 10 2 90° 1 Recreational fishing vessel 1-Aug-08 14:29 3 34.0240 -76.59710 SE 10 2 90° 1 Recreational fishing vessel 1-Aug-08 14:39 6 34.0240 -76.29111 SE 10 2 30° 2 Recreational fishing vessel 1-Aug-08 15:01 11 33.92027 -76.29881 NW 9 4 45° 1 Recreational fishing vessel 1-Aug-08 15:01 12 33.94245 -76.32492 NW 9 2 30° 1 Recreational fishing vessel 1-Aug-08 15:03 13 3.98010 -76.32492 NW 9 2 30° <td< td=""><td></td><td></td><td></td><td></td><td></td><td></td><td>_</td><td></td><td></td><td>-</td><td></td></td<>							_			-	
17-Jul-08 16:52 53 33.71678 -76.93775 NW 2 3 90° 1 Recreational fishing vessel 1-Aug-08 14:27 3 34.25683 -76.58835 SE 10 3 45° 1 Head boat 1-Aug-08 14:29 3 34.23147 -76.55710 SE 10 2 90° 1 Recreational fishing vessel 1-Aug-08 14:39 6 34.02908 -76.29715 SE 10 2 30° 1 Recreational fishing vessel 1-Aug-08 14:39 6 34.02400 -76.29111 SE 10 2 30° 2 Recreational fishing vessel 1-Aug-08 15:01 11 33.92027 -76.29881 NW 9 4 45° 1 Recreational fishing vessel 1-Aug-08 15:01 12 33.94245 -76.32492 NW 9 2 90° 1 Recreational fishing vessel 1-Aug-08 15:02 12 33.98010 -76.36903 NW 9 2 90° 1 <t< td=""><td></td><td></td><td></td><td></td><td></td><td>_</td><td>_</td><td></td><td></td><td></td><td>Recreational fishing vessel</td></t<>						_	_				Recreational fishing vessel
1-Aug-08 14:27 3 34.25683 -76.58835 SE 10 3 45° 1 Head boat 1-Aug-08 14:29 3 34.23147 -76.55710 SE 10 2 90° 1 Recreational fishing vessel 1-Aug-08 14:39 6 34.02908 -76.29715 SE 10 2 90° 1 Recreational fishing vessel 1-Aug-08 14:39 5 34.02440 -76.29715 SE 10 3 30° 2 Recreational fishing vessel 1-Aug-08 14:40 6 33.99415 -76.29056 NW 9 2 90° 1 Recreational fishing vessel 1-Aug-08 15:01 12 33.91912 -76.29656 NW 9 2 90° 1 Recreational fishing vessel 1-Aug-08 15:02 12 33.94245 -76.32492 NW 9 2 30° 1 Recreational fishing vessel 1-Aug-08 15:03 13 33.98010 -76.36903 NW 9 2 90° 1		16:52	53							1	
1-Aug-08 14:29 3 34.23147 -76.55710 SE 10 2 90° 1 Recreational fishing vessel 1-Aug-08 14:39 6 34.02908 -76.29715 SE 10 3 90° 1 Recreational fishing vessel 1-Aug-08 14:39 5 34.02440 -76.29111 SE 10 3 45° 2 Recreational fishing vessel 1-Aug-08 15:01 11 33.92027 -76.29681 NW 9 4 45° 1 Recreational fishing vessel 1-Aug-08 15:01 12 33.91912 -76.29656 NW 9 2 90° 1 Recreational fishing vessel 1-Aug-08 15:01 12 33.94245 -76.3292 NW 9 2 90° 1 Recreational fishing vessel 1-Aug-08 15:02 12 33.98010 -76.36903 NW 9 2 90° 1 Recreational fishing vessel 2-Aug-08 9:08 4 34.01580 -76.49717 SE 6 3 45° 1	and the second design of the s									1	
1-Aug-08 14:39 6 34.02908 -76.29715 SE 10 3 90° 1 Recreational fishing vessel 1-Aug-08 14:39 5 34.02440 -76.29111 SE 10 2 30° 2 Recreational fishing vessel 1-Aug-08 14:40 6 33.99415 -76.25094 SE 10 3 45° 2 Recreational fishing vessel 1-Aug-08 15:01 11 33.92027 -76.29881 NW 9 4 45° 1 Recreational fishing vessel 1-Aug-08 15:01 12 33.9112 -76.29656 NW 9 2 90° 1 Recreational fishing vessel 1-Aug-08 15:02 12 33.94245 -76.32492 NW 9 2 90° 1 Recreational fishing vessel 2-Aug-08 15:03 13 33.98010 -76.49030 NW 9 2 90° 1 Recreational fishing vessel 2-Aug-08 10:48 23 33.67803 -76.75468 NW 3 1 90° <td< td=""><td></td><td>14:29</td><td>3</td><td></td><td></td><td></td><td>10</td><td></td><td></td><td>1</td><td>Recreational fishing vessel</td></td<>		14:29	3				10			1	Recreational fishing vessel
1-Aug-08 14:39 5 34.02440 -76.29111 SE 10 2 30° 2 Recreational fishing vessel 1-Aug-08 14:40 6 33.99415 -76.25094 SE 10 3 45° 2 Recreational fishing vessel 1-Aug-08 15:01 11 33.92027 -76.29881 NW 9 4 45° 1 Recreational fishing vessel 1-Aug-08 15:01 12 33.91912 -76.29656 NW 9 2 90° 1 Recreational fishing vessel 1-Aug-08 15:02 12 33.94245 -76.32492 NW 9 2 90° 1 Recreational fishing vessel 1-Aug-08 15:03 13 33.98010 -76.36903 NW 9 2 90° 1 Recreational fishing vessel 2-Aug-08 9:08 4 34.01580 -76.80350 SE 6 3 45° 1 Recreational fishing vessel 2-Aug-08 10:48 23 33.67803 -76.75468 NW 3 1 90°			6		-76.29715				90°	1	
1-Aug-08 14:40 6 33.99415 -76.25094 SE 10 3 45° 2 Recreational fishing vessel 1-Aug-08 15:01 11 33.92027 -76.29881 NW 9 4 45° 1 Recreational fishing vessel 1-Aug-08 15:01 12 33.91912 -76.29656 NW 9 2 90° 1 Recreational fishing vessel 1-Aug-08 15:02 12 33.94245 -76.32492 NW 9 2 90° 1 Recreational fishing vessel 1-Aug-08 15:03 13 33.98010 -76.36903 NW 9 2 90° 1 Recreational fishing vessel 2-Aug-08 9:08 4 34.01580 -76.80350 SE 6 3 45° 1 Recreational fishing vessel 2-Aug-08 9:31 9 33.78030 -76.75468 NW 3 1 90° 1 Dive boat 2-Aug-08 11:19 32 33.77017 -77.00784 SE 2 4 90° 1 Rec			5				10			2	
1-Aug-08 15:01 11 33.92027 -76.29881 NW 9 4 45° 1 Recreational fishing vessel 1-Aug-08 15:01 12 33.91912 -76.29656 NW 9 2 90° 1 Recreational fishing vessel 1-Aug-08 15:02 12 33.94245 -76.32492 NW 9 2 30° 1 Recreational fishing vessel 1-Aug-08 15:03 13 33.98010 -76.36903 NW 9 2 90° 1 Recreational fishing vessel 2-Aug-08 9:08 4 34.01580 -76.49717 SE 6 4 45° 1 Recreational fishing vessel 2-Aug-08 10:48 23 33.67803 -76.75468 NW 3 1 90° 1 Dive boat 2-Aug-08 11:19 32 33.77017 -77.00784 SE 2 4 90° 1 Recreational fishing vessel 2-Aug-08 11:24 32 33.60180 -76.91422 NW 1 3 30° 1 R			6				10				0
1-Aug-08 15:01 12 33.91912 -76.29656 NW 9 2 90° 1 Recreational fishing vessel 1-Aug-08 15:02 12 33.94245 -76.32492 NW 9 2 30° 1 Recreational fishing vessel 1-Aug-08 15:03 13 33.98010 -76.36903 NW 9 2 90° 1 Recreational fishing vessel 2-Aug-08 9:08 4 34.01580 -76.49717 SE 6 4 45° 1 Recreational fishing vessel 2-Aug-08 9:31 9 33.78030 -76.75468 NW 3 1 90° 1 Recreational fishing vessel 2-Aug-08 10:48 23 33.67803 -76.75468 NW 3 1 90° 1 Dive boat 2-Aug-08 11:19 32 33.77017 -77.00784 SE 2 4 90° 1 Recreational fishing vessel 2-Aug-08 11:24 32 33.60180 -76.91422 NW 1 3 30° 1 Rec	1-Aug-08	15:01	11			NW	9	4	45°	1	Recreational fishing vessel
1-Aug-08 15:03 13 33.98010 -76.36903 NW 9 2 90° 1 Recreational fishing vessel 2-Aug-08 9:08 4 34.01580 -76.80350 SE 6 3 45° 1 Recreational fishing vessel 2-Aug-08 9:31 9 33.78030 -76.49717 SE 6 4 45° 1 Recreational fishing vessel 2-Aug-08 10:48 23 33.67803 -76.75468 NW 3 1 90° 1 Dive boat 2-Aug-08 11:19 32 33.77017 -77.00784 SE 2 4 90° 1 Recreational fishing vessel 2-Aug-08 11:24 32 33.65206 -76.85683 SE 2 3 45° 1 Head boat 2-Aug-08 11:55 39 33.60180 -76.70366 SE 4 4 80° 1 Car carrier 3-Aug-08 10:17 8 33.6654 -76.74480 NW 3 60° 1 Luxury yacht 4-Aug-08<		15:01	12	33.91912	-76.29656	NW	9	2	90°	1	
2-Aug-08 9:08 4 34.01580 -76.80350 SE 6 3 45° 1 Recreational fishing vessel 2-Aug-08 9:31 9 33.78030 -76.49717 SE 6 4 45° 1 Recreational fishing vessel 2-Aug-08 10:48 23 33.67803 -76.75468 NW 3 1 90° 1 Dive boat 2-Aug-08 11:19 32 33.77017 -77.00784 SE 2 4 90° 1 Recreational fishing vessel 2-Aug-08 11:24 32 33.65206 -76.85683 SE 2 3 45° 1 Head boat 2-Aug-08 11:55 39 33.60180 -76.91422 NW 1 3 30° 1 Recreational fishing vessel 3-Aug-08 9:50 4 33.74489 -76.70366 SE 4 4 80° 1 Car carrier 3-Aug-08 10:17 8 33.6654 -76.74480 NW 3 60° 1 Luxury yacht 4-Aug-08 <td>1-Aug-08</td> <td>15:02</td> <td>12</td> <td>33.94245</td> <td>-76.32492</td> <td>NW</td> <td>9</td> <td>2</td> <td>30°</td> <td>1</td> <td>Recreational fishing vessel</td>	1-Aug-08	15:02	12	33.94245	-76.32492	NW	9	2	30°	1	Recreational fishing vessel
2-Aug-08 9:08 4 34.01580 -76.80350 SE 6 3 45° 1 Recreational fishing vessel 2-Aug-08 9:31 9 33.78030 -76.49717 SE 6 4 45° 1 Recreational fishing vessel 2-Aug-08 10:48 23 33.67803 -76.75468 NW 3 1 90° 1 Dive boat 2-Aug-08 11:19 32 33.77017 -77.00784 SE 2 4 90° 1 Recreational fishing vessel 2-Aug-08 11:24 32 33.65206 -76.85683 SE 2 3 45° 1 Head boat 2-Aug-08 11:55 39 33.60180 -76.91422 NW 1 3 30° 1 Recreational fishing vessel 3-Aug-08 9:50 4 33.74489 -76.70366 SE 4 4 80° 1 Car carrier 3-Aug-08 10:17 8 33.6654 -76.74480 NW 3 60° 1 Luxury yacht 4-Aug-08 <td>1-Aug-08</td> <td>15:03</td> <td>13</td> <td>33.98010</td> <td>-76.36903</td> <td>NW</td> <td>9</td> <td>2</td> <td>90°</td> <td>1</td> <td>Recreational fishing vessel</td>	1-Aug-08	15:03	13	33.98010	-76.36903	NW	9	2	90°	1	Recreational fishing vessel
2-Aug-08 10:48 23 33.67803 -76.75468 NW 3 1 90° 1 Dive boat 2-Aug-08 11:19 32 33.77017 -77.00784 SE 2 4 90° 1 Recreational fishing vessel 2-Aug-08 11:24 32 33.65206 -76.85683 SE 2 3 45° 1 Head boat 2-Aug-08 11:55 39 33.60180 -76.91422 NW 1 3 30° 1 Recreational fishing vessel 3-Aug-08 9:50 4 33.74489 -76.70366 SE 4 4 80° 1 Car carrier 3-Aug-08 10:17 8 33.66554 -76.74480 NW 3 3 60° 1 Luxury yacht 4-Aug-08 10:55 18 34.03884 -76.83400 NW 6 2 90° 1 Recreational fishing vessel 4-Aug-08 11:04 22 34.02005 -76.67004 SE 7 3 90° 1 Recreational fishing vessel	2-Aug-08	9:08	4	34.01580	-76.80350	SE	6	3	45°	1	Recreational fishing vessel
2-Aug-08 11:19 32 33.77017 -77.00784 SE 2 4 90° 1 Recreational fishing vessel 2-Aug-08 11:24 32 33.65206 -76.85683 SE 2 3 45° 1 Head boat 2-Aug-08 11:55 39 33.60180 -76.91422 NW 1 3 30° 1 Recreational fishing vessel 3-Aug-08 9:50 4 33.74489 -76.70366 SE 4 4 80° 1 Car carrier 3-Aug-08 10:17 8 33.66554 -76.74480 NW 3 3 60° 1 Luxury yacht 4-Aug-08 10:55 18 34.03884 -76.83400 NW 6 2 90° 1 Recreational fishing vessel 4-Aug-08 11:04 22 34.02005 -76.67004 SE 7 3 90° 1 Recreational fishing vessel 4-Aug-08 11:12 24 33.87294 -76.47831 SE 7 3 90° 1 Recreational fishing vessel	2-Aug-08	9:31	9	33.78030	-76.49717	SE	6	4	45°	1	Recreational fishing vessel
2-Aug-08 11:24 32 33.65206 -76.85683 SE 2 3 45° 1 Head boat 2-Aug-08 11:55 39 33.60180 -76.91422 NW 1 3 30° 1 Recreational fishing vessel 3-Aug-08 9:50 4 33.74489 -76.70366 SE 4 4 80° 1 Car carrier 3-Aug-08 10:17 8 33.6654 -76.74480 NW 3 3 60° 1 Luxury yacht 4-Aug-08 10:55 18 34.03884 -76.83400 NW 6 2 90° 1 Recreational fishing vessel 4-Aug-08 11:04 22 34.02005 -76.67004 SE 7 3 90° 1 Recreational fishing vessel 4-Aug-08 11:12 24 33.87294 -76.47831 SE 7 3 90° 1 Recreational fishing vessel 4-Aug-08 11:12 24 33.92073 -76.41145 NW 8 3 90° 1 Recreational fishing vessel	2-Aug-08	10:48	23	33.67803	-76.75468	NW	3	1	90°	1	Dive boat
2-Aug-08 11:55 39 33.60180 -76.91422 NW 1 3 30° 1 Recreational fishing vessel 3-Aug-08 9:50 4 33.74489 -76.70366 SE 4 4 80° 1 Car carrier 3-Aug-08 10:17 8 33.6654 -76.74480 NW 3 3 60° 1 Luxury yacht 4-Aug-08 10:55 18 34.03884 -76.83400 NW 6 2 90° 1 Recreational fishing vessel 4-Aug-08 11:04 22 34.02005 -76.67004 SE 7 3 90° 1 Recreational fishing vessel 4-Aug-08 11:12 24 33.87294 -76.47831 SE 7 3 90° 1 Recreational fishing vessel 4-Aug-08 11:12 24 33.87294 -76.47831 SE 7 3 90° 1 Recreational fishing vessel 4-Aug-08 11:35 30 33.92073 -76.41145 NW 8 3 90° 1 Recreational fis	2-Aug-08	11:19	32	33.77017	-77.00784	SE	2	4	90°	1	Recreational fishing vessel
2-Aug-08 11:55 39 33.60180 -76.91422 NW 1 3 30° 1 Recreational fishing vessel 3-Aug-08 9:50 4 33.74489 -76.70366 SE 4 4 80° 1 Car carrier 3-Aug-08 10:17 8 33.6654 -76.74480 NW 3 3 60° 1 Luxury yacht 4-Aug-08 10:55 18 34.03884 -76.83400 NW 6 2 90° 1 Recreational fishing vessel 4-Aug-08 11:04 22 34.02005 -76.67004 SE 7 3 90° 1 Recreational fishing vessel 4-Aug-08 11:12 24 33.87294 -76.47831 SE 7 3 90° 1 Recreational fishing vessel 4-Aug-08 11:12 24 33.87294 -76.47831 SE 7 3 90° 1 Recreational fishing vessel 4-Aug-08 11:35 30 33.92073 -76.41145 NW 8 3 90° 1 Recreational fis			32		-76.85683	SE	2	3		1	Head boat
3-Aug-08 9:50 4 33.74489 -76.70366 SE 4 4 80° 1 Car carrier 3-Aug-08 10:17 8 33.6654 -76.74480 NW 3 3 60° 1 Luxury yacht 4-Aug-08 10:55 18 34.03884 -76.83400 NW 6 2 90° 1 Recreational fishing vessel 4-Aug-08 11:04 22 34.02005 -76.67004 SE 7 3 90° 1 Recreational fishing vessel 4-Aug-08 11:12 24 33.87294 -76.47831 SE 7 3 90° 1 Recreational fishing vessel 4-Aug-08 11:12 24 33.87294 -76.47831 SE 7 3 90° 1 Recreational fishing vessel 4-Aug-08 11:35 30 33.92073 -76.41145 NW 8 3 90° 1 Recreational fishing vessel 4-Aug-08 12:12 25 3								3		1	Recreational fishing vessel
4-Aug-08 10:55 18 34.03884 -76.83400 NW 6 2 90° 1 Recreational fishing vessel 4-Aug-08 11:04 22 34.02005 -76.67004 SE 7 3 90° 1 Recreational fishing vessel 4-Aug-08 11:12 24 33.87294 -76.47831 SE 7 3 90° 1 Recreational fishing vessel 4-Aug-08 11:12 24 33.87294 -76.47831 SE 7 3 90° 1 Recreational fishing vessel 4-Aug-08 11:35 30 33.92073 -76.41145 NW 8 3 90° 1 Recreational fishing vessel 4-Aug-08 12:12 25 34.01291 -76.40914 SE 9 2 60° 1 Recreational fishing vessel 4-Aug-08 12:52 48 34.04393 -76.31196 NW 10 3 90° 1 Recreational fishing vessel			4		-76.70366	SE	4	4		1	
4-Aug-08 11:04 22 34.02005 -76.67004 SE 7 3 90° 1 Recreational fishing vessel 4-Aug-08 11:12 24 33.87294 -76.47831 SE 7 3 90° 1 Recreational fishing vessel 4-Aug-08 11:12 24 33.87294 -76.47831 SE 7 3 90° 1 Recreational fishing vessel 4-Aug-08 11:35 30 33.92073 -76.41145 NW 8 3 90° 1 Recreational fishing vessel 4-Aug-08 12:12 25 34.01291 -76.40914 SE 9 2 60° 1 Recreational fishing vessel 4-Aug-08 12:52 48 34.04393 -76.31196 NW 10 3 90° 1 Recreational fishing vessel	3-Aug-08	10:17	8	33.66654	-76.74480	NW	3	3		1	Luxury yacht
4-Aug-08 11:04 22 34.02005 -76.67004 SE 7 3 90° 1 Recreational fishing vessel 4-Aug-08 11:12 24 33.87294 -76.47831 SE 7 3 90° 1 Recreational fishing vessel 4-Aug-08 11:35 30 33.92073 -76.41145 NW 8 3 90° 1 Recreational fishing vessel 4-Aug-08 12:12 25 34.01291 -76.40914 SE 9 2 60° 1 Recreational fishing vessel 4-Aug-08 12:12 25 34.04393 -76.31196 NW 10 3 90° 1 Recreational fishing vessel	4-Aug-08	10:55	18	34.03884	-76.83400	NW	6	2	90°	1	Recreational fishing vessel
4-Aug-08 11:12 24 33.87294 -76.47831 SE 7 3 90° 1 Recreational fishing vessel 4-Aug-08 11:35 30 33.92073 -76.41145 NW 8 3 90° 1 Recreational fishing vessel 4-Aug-08 12:12 25 34.01291 -76.40914 SE 9 2 60° 1 Recreational fishing vessel 4-Aug-08 12:52 48 34.04393 -76.31196 NW 10 3 90° 1 Recreational fishing vessel	4-Aug-08	11:04	22			SE	7		90°	1	Recreational fishing vessel
4-Aug-08 11:35 30 33.92073 -76.41145 NW 8 3 90° 1 Recreational fishing vessel 4-Aug-08 12:12 25 34.01291 -76.40914 SE 9 2 60° 1 Recreational fishing vessel 4-Aug-08 12:52 48 34.04393 -76.31196 NW 10 3 90° 1 Recreational fishing vessel	4-Aug-08	11:12	24	33.87294	-76.47831		7		90°		
4-Aug-08 12:12 25 34.01291 -76.40914 SE 9 2 60° 1 Recreational fishing vessel 4-Aug-08 12:52 48 34.04393 -76.31196 NW 10 3 90° 1 Recreational fishing vessel							8		90°	1	
4-Aug-08 12:52 48 34.04393 -76.31196 NW 10 3 90° 1 Recreational fishing vessel						SE	9		60°	1	
	4-Aug-08	12:52	48		-76.31196		10		90°	1	Recreational fishing vessel
				33.77686	-76.61302	NW	5	2	90°	1	Recreational fishing vessel

							_			
Date	Time	Way Point	Latitude	Longitude-1	Heading	Track Number	Angle out	Degree Forward	Best #	Comments
15-Oct-08	10:00	12	33.78903	-76.62955	NW	5	3	100°	1	Recreational fishing vessel
15-Oct-08	10:24	16	33.80372	-76.77895	SE	4	2	45°	1	Recreational fishing vessel
15-Oct-08	10:55	22	33.72529	-76.82178	NW	3	3	30°	1	Recreational fishing vessel
15-Oct-08	15:01	56	34.07482	-76.61281	NW	8	3	30°	1	Recreational fishing vessel
15-Oct-08	15:57	65	34.19311	-76.51035	NW	10	4	45°	1	Recreational fishing vessel
16-Oct-08	9:31	4	34.04411	-76.31845	SE	10	3	45°	1	Recreational fishing vessel
16-Oct-08	9:56	8	33.98112	-76.36570	NW	9	2	90°	2	Recreational fishing vessel
16-Oct-08	10:03	9	34.11470	-76.54295	NW	9	1	90°	1	Recreational fishing vessel
16-Oct-08	10:19	12	34.00675	-76.52457	SE	8	3	90°	1	Recreational fishing vessel
	10:47	15	33.87929	-76.48577	NW	7	2	90°	2	Recreational fishing vessel
	10:49	16	33.90935	-76.52422	NW	7	3	90°	2	Recreational fishing vessel
	11:08	22	33.96461	-76.73621	SE	6	1	90°	1	Recreational fishing vessel
	11:15	23	33.82617	-76.55474	SE	6	3	45°	1	Recreational fishing vessel
16-Oct-08		28	33.79053	-76.63741	NW	5	3	90°	1	Recreational fishing vessel
16-Oct-08	11:42	29	33.85148	-76.72171	NW	5	3	90°	1	Yacht
16-Oct-08	14:32	39	33.66759	-76.74480	NW	3	3	45°	1	Recreational fishing vessel
	14:38	40	33.79328	-76.90756	NW	3	3	90°	1	Recreational fishing vessel
16-Oct-08		41	33.84417	-76.97370	NW	3	3	90°	1	Recreational fishing vessel
16-Oct-08	14:54	44	33.72406	-76.94352	SE	2	4	90°	1	Recreational fishing vessel
16-Oct-08	14:56	45	33.69122	-76.90225	SE	2	3	90°	1	Recreational fishing vessel
23-Nov-08		12	34.25150	-76.58355	SE	10	3	60°	1	Recreational listing vessel
23-Nov-08		13	34.23821	-76.56644	SE	10	3	60°	1	Sail boat
23-Nov-08		14	34.23695	-76.56484	SE	10	3	90°	1	Sail boat
23-Nov-08		15	34.05413	-76.32896	SE	10	4	60°	1	
23-Nov-08		34	33.97540		NW	9	1	90°	1	Recreational fishing vessel
23-Nov-08		24	34.10643	-76.36014 -76.53196	NW	9	2	90°	1	Recreational fishing vessel
					NW	9	2	90°	1	Recreational lishing vessel
23-Nov-08		26	34.13616 34.19784	-76.57156		9	_	90°	_	Peerestianal fishing useas
23-Nov-08		36 39		-76.65372	NW	8	3	90°	1	Recreational fishing vessel Sail boat
23-Nov-08			34.15803	-76.72565	SE		1	90°		Sall boat
23-Nov-08		29	34.15159	-76.71569	SE SE	8	3		1	Decreational fishing years
23-Nov-08		40	33.95351	-76.45551		8	2	90° 90°	1	Recreational fishing vessel
23-Nov-08		41	33.92853	-76.42324	SE	8	3		1	Recreational fishing vessel
23-Nov-08		66	33.94207	-76.70718	SE	6	2	30°	1	Head boat
23-Nov-08		61	33.87248	-76.74558	NW	5	2	45°	1	Descentional Cohime second
23-Nov-08		76	33.83848	-76.83077	SE	4	1	90°	2	Recreational fishing vessel
23-Nov-08				-76.81937	SE		3	90°	1	Recreational fishing vessel
23-Nov-08			33.75364	-76.71871	SE		1	90°	1	Recreational fishing vessel
24-Nov-08			33.64140	-76.83774	NW		4	90°	1	Recreational fishing vessel
24-Nov-08			33.52642	-76.40786	SE		4	90°	1	Shrimper
24-Nov-08			33.99998	-76.91386	SE		4	90°	1	Recreational fishing vessel
24-Nov-08			33.99211	-76.90323	SE	_	1	90°	1	Recreational fishing vessel
24-Nov-08			33.81875	-76.54537	NW		2	90°	1	Recreational fishing vessel
24-Nov-08			33.83612	-76.56703	NW		4	90°	1	Recreational fishing vessel
30-Dec-08			33.86552	-77.12993	NW		3	30°	1	Recreational fishing vessel
30-Dec-08			33.71791	-76.80868	SE		2	90°	1	
22-Jan-09	9:55	5	33.70947	-77.06107	SE	1	2	60°	1	Recreational fishing vessel

						_				
Date	Time	Way Point	Latitude	Longitude-1	Heading	Track Number	Angle out	Degree Forward	Best #	Comments
22-Jan-09	9:57	6	33.65516	-76.98721	SE	1	4	60°	1	Recreational fishing vessel
22-Jan-09	10:01	4	33.58085	-76.88832	SE	1	4	90°	1	Recreational fishing vessel
22-Jan-09	10:44	11	33.79235	-76.90641	SE	3	1	90°	1	Recreational fishing vessel
22-Jan-09	11:19	18	33.80870	-76.79618	NW	4	4	90°	1	Recreational fishing vessel
22-Jan-09	11:24	19	33.91591	-76.93338	NW	4	3	90°	4	Recreational fishing vessel
22-Jan-09	11:24	22	33.92196	-76.94112	NW	4	3	60°	1	Recreational fishing vessel
22-Jan-09	11:37	25	33.83196	-76.69545	SE	5	4	90°	1	Recreational fishing vessel
22-Jan-09	12:02	29	33.81868	-76.53904	NW	6	3	90°	2	Recreational fishing vessel
22-Jan-09	12:04	25	33.84403	-76.57138	NW	6	1	90°	1	Recreational fishing vessel
22-Jan-09	14:41	37	33.91565	-76.40460	NW	8	4	45°	1	Recreational fishing vessel
	14:58	40	34.18541	-76.63188	SE	9	3	90°	1	Recreational fishing vessel
	15:33	41	34.04702	-76.31849	NW	10	1	90°	1	Recreational fishing vessel
7-Feb-09	9:28	7	33.78175	-76.62823	SE	5	3	90°	1	Recreational fishing vessel
7-Feb-09	10:08	16	34.04624	-76.83728	NW	6	4	45°	1	Recreational fishing vessel
7-Feb-09	10:23	18	33.88237	-76.49061	SE	7	1	90°	1	Recreational fishing vessel
7-Feb-09	10:24	19	33.87246	-76.45543	SE	7	2	45°	1	Recreational fishing vessel
7-Feb-09	10:24	21	33.87539	-76.46982	SE	7	4	90°	2	Recreational fishing vessel
	10:47	27	33.95599	-76.45772	NW	8	3	45°	1	Recreational fishing vessel
7-Feb-09	11:12	33	33.94045	-76.31319	SE	9	4	45°	1	Recreational fishing vessel
7-Feb-09	11:36	36	34.03632	-76.30337	NW	10	2	90°	1	Recreational fishing vessel
7-Feb-09	11:46	43	34.24440	-76.57245	NW	10	2	45°	2	Recreational fishing vessel
7-Feb-09	11:46	38	34.25102	-76.58132	NW	10	4	60°	2	Recreational fishing vessel
7-Feb-09	14:10	53	33.68284	-76.75639	NW	3	4	90°	2	Recreational fishing vessel
and the second se		53			NW	3	4	90°	1	
7-Feb-09	14:28		33.80525	-76.93033			· ·	90°	1	Recreational fishing vessel
7-Feb-09	15:30	61 11	33.76277	-77.12805	NW	1	4	90°	1	Recreational fishing vessel
4-Mar-09	10:03		33.80614	-76.51730	NW	6				Recreational fishing vessel
4-Mar-09	10:31 10:32	15 16	33.87248 33.85769	-76.47154	SE SE	7	1	90° 90°	1	Recreational fishing vessel
and the second se				-76.45365 -76.37794	SE	9	4	30°	1	Recreational fishing vessel
4-Mar-09	11:29	25	33.97966				_	90°		Recreational fishing vessel
4-Mar-09	12:02	30	34.24950	-76.58205	NW	10	3		1	Recreational fishing vessel
5-Mar-09	9:13	4	34.24979	-76.58227	SE	10	3	45°	1	Recreational fishing vessel
5-Mar-09	10:02	19	33.94959	-76.32534	NW	9	3	60°	1	Recreational fishing vessel
5-Mar-09	10:07	21	34.06674	-76.47861	NW	9	3	60°	1	Recreational fishing vessel
5-Mar-09	10:16	25	34.14038	-76.57116	NW	9	1	90°	1	Recreational fishing vessel
	10:16		34.14930	-76.58290	NW		3	90°	2	Recreational fishing vessel
	10:57		33.94551	-76.44407	SE	_	2	60°	1	Recreational fishing vessel
	11:00		33.86589	-76.34561	SE	8	3	60°	2	Recreational fishing vessel
5-Mar-09			33.85665	-76.45219	-		3	60°	8	Recreational fishing vessel
5-Mar-09	the second s	_	33.95099	-76.57939	NW	7	2	60°	1	Recreational fishing vessel
5-Mar-09			34.07086	-76.74619		7	4	90°	1	Recreational fishing vessel
	12:09		33.82682	-76.55497	SE	6	4	60°	1	Recreational fishing vessel
and the second se	12:32		33.75993	-76.59868	NW	5	3	90°	2	Recreational fishing vessel
5-Mar-09			33.87911	-76.89033		4	3	30°	1	Recreational fishing vessel
	15:20	94	33.73502	-76.68175	SE	4	2	90°	1	Recreational fishing vessel
	15:41	100	33.69630	-76.77063	NW		4	60°	1	Recreational fishing vessel
24-Apr-09	9:34	4	34.25787	-76.58755	SE	10	1	90°	1	Recreational fishing vessel

						_	_			
Date	Time	Way Point	Latitude	Longitude-1	Heading	Track Number	Angle out	Degree Forward	Best #	Comments
24-Apr-09	9:35	4	34.23889	-76.55450	SE	10	3	90°	1	Recreational fishing vessel
24-Apr-09	10:07	17	34.01084	-76.27374	SE	10	4	120°	1	Recreational fishing vessel
24-Apr-09	10:19	18	33.92333	-76.16016	SE	10	4	60°	1	Recreational fishing vessel
24-Apr-09	10:53	37	33.92734	-76.29519	NW	9	3	60°	1	Recreational fishing vessel
24-Apr-09	10:54	25	33.93189	-76.29996	NW	9	4	45°	1	Recreational fishing vessel
24-Apr-09	11:11	31	34.13205	-76.55977	NW	9	2	60°	1	Head boat
24-Apr-09	11:15	50	34.19865	-76.66185	NW	9	2	90°	1	Head boat
24-Apr-09	11:41	66	33.93859	-76.44017	SE	8	3	45°	1	Recreational fishing vessel
24-Apr-09	11:41	42	33.93377	-76.43392	SE	8	2	45°	1	Recreational fishing vessel
	11:46	45	33.89461	-76.37386	SE	8	1	90°	1	Duke survey vessel - Cetus
24-Apr-09		73	33.70155	-76.26230	NW	7	2	90°	1	
24-Apr-09		52	33.84876	-76.44962	SE	7	3	30°	1	Recreational fishing vessel
24-Apr-09		78	33.86902	-76.47315	NW	7	3	90°	5	Recreational fishing vessel
24-Apr-09		56	33.98614	-76.62510	SE	7	3	60°	1	Recreational fishing vessel
	14:57	69	33.93811	-76.70032	SE	6	1	60°	1	Recreational fishing vessel
24-Apr-09		72	33.81424	-76.53968	SE	6	4	60°	1	Recreational fishing vessel
	15:25	75	33.76954	-76.62249	NW	5	3	60°	2	Recreational fishing vessel
	15:28	76	33.83356	-76.69360	NW	5	2	30°	2	Recreational fishing vessel
	15:28	115	33.84425	-76.71403	NW	5	3	90°	1	Recreational fishing vessel
25-Apr-09	9:09	5	33.70409	-76.65534	NW	4	4	90°	1	Recreational fishing vessel
25-Apr-09	9:14	5	33.82508	-76.81226	NW	4	2	60°	1	Recreational fishing vessel
25-Apr-09	9:28	10	33.84485	-76.97598	SE	3	3	60°	1	Recreational fishing vessel
25-Apr-09		15	33.72844	-76.81537	SE	3	3	45°	1	Recreational fishing vessel
25-Apr-09		16	33.72071	-76.80498	SE	3	2	90°	1	Recreational fishing vessel
25-Apr-09	9:35	12	33.69104	-76.76538	SE	3	2	60°	1	Recreational fishing vessel
25-Apr-09	9:36	13	33.67884	-76.74888	SE	3	3	90°	2	Recreational fishing vessel
and the second se	10:02	19	33.68100	-76.90121	NW	2	3	90°	1	
	10:02	21	33.71916	-76.94040	NW	2	3	90°	1	Recreational fishing vessel Recreational fishing vessel
	10:04	22	33.76508	-76.99699	NW	2	3	90°	1	
	10:32	29	33.70528	-77.04536	NW	1	1	90°	1	Recreational fishing vessel
	10:32	30	33.66290	-76.99482	NW	1	2	90°	1	Recreational fishing vessel Recreational fishing vessel
	10:34	25	33.60027	-76.92029	SE	1	4	60°	1	Recreational fishing vessel
25-Apr-09		26	33.58261	-76.89969	SE	1	2	60°	1	Recreational fishing vessel
		5			SE	6	4	90°	1	
12-May-09			33.86620	-76.60644		_				Recreational fishing vessel
12-May-09		8	33.84056	-76.70271	NW		3	60°	2	Recreational fishing vessel
12-May-09		9	33.88235	-76.76245	NW	_	3	30°	1	Recreational fishing vessel
12-May-09			33.75533	-76.85891	NW	3	3	45°	1	Recreational fishing vessel
12-May-09			33.66604	-77.00164	NW		3	90°	1	Recreational fishing vessel
28-May-09		5	33.76047	-77.11794	SE	1	4	60°	1	Luxury yacht
28-May-09		6	33.74973	-77.10380	SE	1	4	90°	1	Sailing yacht
28-May-09		6	33.74455	-77.09749	SE	1	4	60°	1	Small fishing vessel
28-May-09	10:11	18	33.78187	-77.02126	NW	2	4	60°	1	Recreational fishing vessel
28-May-09			33.85475	-76.98559	SE	3	3	90°	1	Luxury yacht
28-May-09			33.80922	-76.92673	SE	3	4	30°	1	Recreational fishing vessel
28-May-09			33.79811	-76.64515	SE	5	4	30°	1	Recreational fishing vessel
28-May-09	14:18	46	33.96446	-76.74024	NW	6	1	90°	1	Recreational fishing vessel

		_				_	_			
Date	Time	Way Point	Latitude	Longitude-1	Heading	Track Number	Angle out	Degree Forward	Best #	Comments
28-May-09		52	33.96596	-76.74242	NW	6	4	30°	1	Recreational fishing vessel
30-May-09		4	34.26120	-76.59586	SE	10	3	30°	1	Recreational fishing vessel
30-May-09		7	34.23961	-76.56224	SE	10	2	90°	1	Recreational fishing vessel
30-May-09		8	34.16401	-76.46601	SE	10	2	90°	1	Sail boat
30-May-09		10	34.10693	-76.39367	SE	10	2	90°	1	Recreational fishing vessel
30-May-09		11	34.09540	-76.37850	SE	10	1	90°	1	Recreational fishing vessel
30-May-09		12	34.08855	-76.37004	SE	10	3	90°	1	Sail boat
30-May-09		5	34.04959	-76.31716	SE	10	4	45°	1	Recreational fishing vessel
30-May-09		14	34.00965	-76.26988	SE	10	1	90°	1	Recreational fishing vessel
30-May-09		19	33.97088	-76.34846	NW	9	1	90°	1	Recreational fishing vessel
30-May-09		20	33.98660	-76.36805	NW	9	2	90°	1	Recreational fishing vessel
30-May-09		21	34.00679	-76.39472	NW	9	2	90°	1	Recreational fishing vessel
30-May-09		22	34.09811	-76.51477	NW	9	3	90°	1	Recreational fishing vessel
30-May-09		14	34.09753	-76.51394	NW	9	4	60°	1	Recreational fishing vessel
30-May-09		15	34.11269	-76.53420	NW	9	2	60°	2	Recreational fishing vessel
30-May-09		16	34.13339	-76.56312	NW	9	2	30°	1	Recreational fishing vessel
30-May-09		23	34.18082	-76.62494	NW	9	3	90°	1	Recreational fishing vessel
30-May-09		18	34.18031	-76.62402	NW	9	3	45°	1	Recreational fishing vessel
30-May-09		21	34.16109	-76.73597	SE	8	1	90°	1	Head boat
30-May-09		26	34.12497	-76.68361	SE	8	2	90°	1	Recreational fishing vessel
30-May-09			34.07058	-76.60551	SE	8	2	90°	5	Recreational fishing vessel
30-May-09		22	34.06281	-76.59415	SE	8	1	30°	1	Recreational fishing vessel
30-May-09		28	33.97754	-76.48011	SE	8	1	90°	1	Recreational fishing vessel
30-May-09		24	33.98257	-76.49087	SE	8	3	60°	1	Recreational fishing vessel
30-May-09		31	33.92843	-76.42328	SE	8	1	90°	1	Recreational fishing vessel
30-May-09		26	33.93712	-76.43350	SE	8	3	60°	1	Recreational fishing vessel
30-May-09		33	33.76656	-76.20942	SE	8	1	90°	1	Sail boat
30-May-09		32	33.90667	-76.51668	NW	7	2	45°	1	Recreational fishing vessel
30-May-09		43	33.95793	-76.57996	NW	7	1	90°	1	Recreational fishing vessel
30-May-09		44	33.97673	-76.60873	NW	7	2	90°	1	Recreational fishing vessel
30-May-09		the second s	33.98664	-76.62648	NW	7	2	90°	1	Recreational fishing vessel
30-May-09		34	34.05986	-76.72231	NW	7	4	45°	1	Recreational fishing vessel
30-May-09		49	33.84036	-76.70095	NW	5	4	90°	1	Recreational fishing vessel
30-May-09			33.98029	-76.87869	NW	5	1	60°	1	Recreational fishing vessel
31-May-09			34.25942				1	45°	1	Recreational fishing vessel
31-May-09		4	34.26206	-76.59711	SE	_	2		2	Recreational fishing vessel
31-May-09		5	34.24233	-76.56713	SE		2	45°	3	Recreational fishing vessel
31-May-09		6	34.23088	-76.55189	SE		3	90°	2	Recreational fishing vessel
31-May-09		5	34.20572	-76.52042	SE		2	60°	1	Recreational fishing vessel
31-May-09		7	34.16967	-76.47715	SE		2	30°	2	Recreational fishing vessel
31-May-09		6	34.13577	-76.43509	SE		3	60°	1	Recreational fishing vessel
31-May-09		8	34.13732	-76.43713	SE		1	45°	1	Recreational fishing vessel
31-May-09		7	34.10070	-76.38877	SE		3	90°	1	Recreational fishing vessel
31-May-09		9	34.09800	-76.38516	SE	_	1	60°	1	Recreational fishing vessel
31-May-09		8	34.09008	-76.37409	SE	_	3	45°	1	Recreational fishing vessel
31-May-09	9:00	10	34.08880	-76.37240	SE	10	1	45°	1	Recreational fishing vessel

Date	Time	Way Point	Latitude	Longitude-1	Heading	Track Number	Angle out	Degree Forward	Best #	Comments
31-May-09	9:01	9	34.06507	-76.34458	SE	10	4	45°	1	Recreational fishing vessel
31-May-09	9:02	10	34.04810	-76.32259	SE	10	4	60°	1	Recreational fishing vessel
31-May-09		11	34.04663	-76.32050	SE	10	2	60°	2	Recreational fishing vessel
31-May-09		14	33.95637	-76.33518	NW	9	3	30°	1	Recreational fishing vessel
31-May-09		15	33.98384	-76.36823	NW	9	2	90°	10	Boats widely spaced
31-May-09		15	33.98382	-76.36815	NW	9	3	45°	6	Recreational fishing vessel
31-May-09		16	34.04088	-76.44250	NW	9	3	30°	1	Recreational fishing vessel
31-May-09		17	34.14606	-76.59124	NW	9	4	45°	4	Recreational fishing vessel
31-May-09		18	34.15934	-76.60824	NW	9	3	60°	2	Recreational fishing vessel
31-May-09		20	34.15775	-76.72953	SE	8	4	60°	3	Recreational fishing vessel
31-May-09	9:41	21	34.09920	-76.64330	SE	8	3	45°	1	Recreational fishing vessel
31-May-09		21	34.07478	-76.61164	SE	8	4	90°	1	Recreational fishing vessel
31-May-09	9:44	23	34.04017	-76.56854	SE	8	4	60°	3	Recreational fishing vessel
31-May-09		26	33.94858	-76.45572	SE	8	2	45°	1	Recreational fishing vessel
31-May-09		26	33.94737	-76.45452	SE	8	3	90°	6	Recreational fishing vessel
31-May-09		27	33.92528	-76.42428	SE	8	2	60°	2	Recreational fishing vessel
31-May-09		28	33.89515	-76.38219	SE	8	3	45°	2	Recreational fishing vessel
31-May-09		33	33.86441	-76.46453	NW	7	2	60°	1	Recreational fishing vessel
31-May-09	10:38	31	33.89131	-76.49949	NW	7	3	90°	6	Recreational fishing vessel
31-May-09	10:39	32	33.91520	-76.52966	NW	7	1	30°		Fishing vessel
31-May-09	10:39	35	33.91131	-76.52454	NW	7	2	60°	1	Recreational fishing vessel
31-May-09		33	33.94877	-76.57501	NW	7	3	60°	3	Recreational fishing vessel
31-May-09	10:42	36	33.98812	-76.62606	NW	7	3	30°	1	Recreational fishing vessel
31-May-09	10:43	34	34.00887	-76.65464	NW	7	3	60°	1	Recreational fishing vessel
31-May-09	10:48	35	34.10612	-76.78629	NW	7	1	30°	1	Recreational fishing vessel
31-May-09	10:56	38	33.94837	-76.98004	SE	4	3	90°	2	Recreational fishing vessel
31-May-09	10:57	39	33.92244	-76.94325	SE	4	2	45°	1	Recreational fishing vessel
31-May-09	10:58	40	33.91806	-76.93670	SE	4	3	45°	1	Recreational fishing vessel
31-May-09	11:01	40	33.83520	-76.82976	SE	4	1	110°	1	Recreational fishing vessel
31-May-09	11:03	41	33.78269	-76.75828	SE	4	3	45°	1	Recreational fishing vessel
31-May-09	11:05	42	33.74497	-76.70363	SE	4	4	30°	3	Recreational fishing vessel
31-May-09	12:02	50	33.58334	-76.62928	NW	3	3	45°	1	Recreational fishing vessel
31-May-09	12:06	52	33.67653	-76.74901	NW	3	4	45°	1	Recreational fishing vessel
31-May-09	12:12	50	33.83456	-76.95897	NW	3	3	45°	1	Yacht
31-May-09	12:12	54	33.83636	-76.96177	NW	3	2	45°	1	
31-May-09	12:15	55	33.90365	-77.05245	NW	3	3	45°	2	Recreational fishing vessel
31-May-09	14:14	62	33.77389	-77.14220	SE	1	2	90°	1	Recreational fishing vessel
31-May-09			33.75676	-77.11565	SE	1	2	90°	1	Recreational fishing vessel
31-May-09	14:18	64	33.70316	-77.04471	SE	1	3	90°	1	Recreational fishing vessel
31-May-09			33.68075	-77.01638	SE	1	2	30°	2	Recreational fishing vessel
31-May-09			33.66205	-76.99472	SE	1	3	90°	1	Recreational fishing vessel
31-May-09			33.59991	-76.91432	SE	1	1	90°	1	Recreational fishing vessel
31-May-09			33.61275	-76.93335	SE	1	2	45°	1	Recreational fishing vessel
31-May-09			33.58688	-76.89506	SE		3	90°	1	Recreational fishing vessel
31-May-09			33.65462	-76.84911	NW		2	90°	1	Recreational fishing vessel
31-May-09			33.64917	-76.84266	NW		2	45°	2	Recreational fishing vessel
						-	-		-	in the second second

Date	Time	Way Point	Latitude	Longitude-1	Heading	Track Number	Angle out	Degree Forward	Best #	Comments
31-May-09		65	33.70634	-76.91962	NW	2	4	90°	1	Recreational fishing vessel
31-May-09		75	33.71577	-76.93412	NW	2	3	120°	1	Recreational fishing vessel
31-May-09		76	33.74727	-76.96624	NW	2	3	90°	1	Recreational fishing vessel
31-May-09		77	33.76349	-76.98893	NW	2	3	90°	1	Recreational fishing vessel
31-May-09		66	33.84626	-77.09346	NW	2	1	30°	1	Recreational fishing vessel
31-May-09		81	34.15806	-76.60535	SE	9	2	90°	1	Recreational fishing vessel
31-May-09			34.14383	-76.58215	SE	9	1	90°	1	Recreational fishing vessel
31-May-09	15:14	83	34.13395	-76.56970	SE	9	3	90°	1	Recreational fishing vessel
31-May-09	15:16	84	34.08632	-76.50391	SE	9	3	90°	1	Recreational fishing vessel
31-May-09	15:16	85	34.07979	-76.49547	SE	9	3	90°	1	Recreational fishing vessel
31-May-09	15:17	87	34.05309	-76.45953	SE	9	3	90°	1	Recreational fishing vessel
31-May-09	15:17	69	34.07320	-76.48823	SE	9	3	30°	1	Recreational fishing vessel
31-May-09		88	34.04252	-76.44669	SE	9	2	90°	1	Recreational fishing vessel
31-May-09	15:18	89	34.03619	-76.43861	SE	9	2	90°	1	Recreational fishing vessel
31-May-09	15:19	90	34.02249	-76.41783	SE	9	3	90°	1	Recreational fishing vessel
31-May-09		91	34.02005	-76.41408	SE	9	1	90°	1	Recreational fishing vessel
31-May-09		70	34.00829	-76.39947	SE	9	3	30°	2	Recreational fishing vessel
31-May-09		92	33.99570	-76.38602	SE	9	3	90°	3	Recreational fishing vessel
31-May-09		71	33.98600	-76.37053	SE	9	2	60°	1	Recreational fishing vessel
31-May-09		93	33.96181	-76.33654	SE	9	3	90°	1	Recreational fishing vessel
31-May-09		96	33.79053	-76.03628	SE	9	1	90°	1	Sailboat
31-May-09			34.01949	-76.28083	NW	10	3	100°	1	Recreational fishing vessel
31-May-09			34.05291	-76.33617	NW	10	3	90°	1	Recreational fishing vessel
31-May-09			34.17704	-76.50996	NW	10	1	90°	1	Recreational fishing vessel
31-May-09		79	34.26891	-76.60911	NW	10	2	30°	1	Recreational fishing vessel
1-Jun-09	9:59	5	33.87818	-76.75325	SE	5	1	90°	1	Recreational fishing vessel
	10:01	7	33.83674	-76.69891	SE	5	3	60°	1	Recreational fishing vessel
	10:39	11	33.84880	-76.57665	NW	6	3	90°	1	Recreational fishing vessel
	10:48	14	34.04424	-76.84339	NW	6	3	90°	1	Recreational fishing vessel
	11:08	25	34.02908	-76.68681	SE	7	1	90°	1	Recreational fishing vessel
1-Jun-09	11:10	22	33.97174	-76.60860	SE	7	3	90°	1	Recreational fishing vessel
	11:13	26	33.91286	-76.52969	SE	7	1	90°	1	Sail boat
1-Jun-09	11:18	29	33.86982	-76.47661	SE	7	2	90°	1	Recreational fishing vessel
	11:19	30	33.85142	-76.44963	SE	7	3	90°	1	Recreational fishing vessel
1-Jun-09	11:38		33.93902	-76.43165			2	90°	1	Recreational fishing vessel
	11:51		34.07193	-76.60959	NW		3	90°	1	Recreational fishing vessel
	11:53		34.11927	-76.66502	NW		4	90°	1	Recreational fishing vessel
1-Jun-09			34.16405	-76.61550	SE	_	4	90°	1	Head boat
1-Jun-09			34.10405	-76.54450	SE	9	4	90°	1	Recreational fishing vessel
1-Jun-09			33.99957	-76.38849	SE	9	3	135°	1	Recreational fishing vessel
	12:07		33.99957	-76.36898	SE	_	_	90°	2	Recreational fishing vessel
						9	4			
1-Jun-09			33.99341	-76.38208	SE	9	2	90°	10	Recreational fishing vessel
1-Jun-09			33.97476	-76.36158	SE	9	3	90°	2	Recreational fishing vessel
1-Jun-09			34.02313	-76.28281	NW		2	90°	4	Recreational fishing vessel
1-Jun-09			34.04852	-76.31739	NW		3	90°	1	Recreational fishing vessel
1-Jun-09	12:53	55	34.25146	-76.58285	NW	8	1	90°	3	Recreational fishing vessel

								_		
Date	Time	Way Point	Latitude	Longitude-1	Heading	Track Number	Angle out	Degree Forward	Best #	Comments
1-Jun-09	14:52	57	33.96097	-76.98842	SE	4	3	45°	1	Recreational fishing vessel
1-Jun-09	15:05	60	33.67508	-76.61151	SE	4	4	45°	1	Recreational fishing vessel
1-Jun-09	15:26	71	33.67311	-76.75174	NW	3	4	90°	1	Recreational fishing vessel
1-Jun-09	15:31	63	33.78344	-76.89090	NW	3	4	60°	1	Recreational fishing vessel
1-Jun-09	15:41	74	33.83252	-77.08241	SE	2	3	45°	1	Recreational fishing vessel
1-Jun-09	15:42	67	33.80933	-77.05423	SE	2	1	60°	1	Recreational fishing vessel
1-Jun-09	15:43	75	33.79002	-77.03035	SE	2	3	60°	1	Recreational fishing vessel
1-Jun-09	16:22	80	33.67618	-76.88225	SE	2	4	60°	1	Recreational fishing vessel
1-Jun-09	17:31	91	33.71689	-77.06661	NW	1	2	90°	1	and the second second
1-Jun-09	17:33	78	33.77404	-77.14093	NW	1	1	45°	1	Recreational fishing vessel
2-Jun-09	9:09	4	34.03761	-76.82988	SE	6	4	90°	1	Sail boat
2-Jun-09	10:09	12	33.94466	-76.83870	NW	5	3	45°	1	Recreational fishing vessel
	10:15	11	33.94455	-76.96786	SE	4	4	90°	1	Recreational fishing vessel
	10:16	12	33.92505	-76.94171	SE	4	3	90°	1	Head boat
the second se	10:19	15	33.86039	-76.85367	SE	4	3	60°	1	Recreational fishing vessel
	10:20	13	33.82827	-76.81977	SE	4	3	90°	1	Recreational fishing vessel
	10:21	14	33.81357	-76.79928	SE	4	4	90°	1	Recreational fishing vessel
	10:46	20	33.70233	-76.78595	NW	3	4	45°	1	Recreational fishing vessel
	10:49	19	33.75417	-76.85349	NW	3	1	90°	1	Recreational fishing vessel
	10:53	20	33.86521	-76.99550	NW	3	3	90°	1	Head boat
2-Jun-09	10:53	21	33.84942	-76.97655	NW	3	1	90°	1	Recreational fishing vessel
	10:59	25	33.83867	-77.09091	SE	2	2	45°	1	Recreational fishing vessel
	11:23	25	33.74897	-76.97846	SE	2	3	90°	1	Recreational fishing vessel
	11:27	26	33.67421	-76.87487	SE	2	3	90°	1	Head boat
	12:01	36	33.61999	-76.93812	NW	1	4	30°	1	Head boat
2-Jun-09	12:01	31	33.62971	-76.95068	NW	1	4	90°	1	Recreational fishing vessel
2-Jun-09	12:04	32	33.67923	-77.02017	NW	1	3	90°	2	Recreational fishing vessel
	12:06	37	33.72723	-77.07590	NW	1	4	45°	1	Recreational fishing vessel
	12:07	38	33.76306	-77.12878	NW	1	3	60°	1	Recreational fishing vessel
2-Jun-09	14:00	40	34.22877	-76.55226	SE	10	2	90°	2	Two small boats with lots of buoys
	14:00	41	34.20859	-76.52912	SE	10	4	30°	1	Recreational fishing vessel
and the second se	14:04	43	34.11846	-76.41178	SE	10	1	90°	1	Recreational fishing vessel
2-Jun-09	14:05	44	34.10624	-76.39640	SE	10	1	90°	1	Recreational fishing vessel
2-Jun-09	14:06	47	34.08216	-76.36564	SE	10	2	45°	1	Recreational fishing vessel
	14:06		34.09209	-76.37830	SE	_	_	90°	1	Recreational fishing vessel
	14:07		34.06405	-76.34315	SE			90°	1	Recreational fishing vessel
and the second se	14:08		34.03339	-76.30400	SE		2	45°	1	Recreational fishing vessel
2-Jun-09			34.03483	-76.30566	SE	_	2	90°	1	Recreational fishing vessel
	14:31		33.99183	-76.38030	NW	9	3	90°	1	Recreational fishing vessel
2-Jun-09			33.99139	-76.37966	NW	_	4	90°	1	Recreational fishing vessel
	14:46		34.12808	-76.68080	SE	8	4	90°	2	Recreational fishing vessel
2-Jun-09			34.06381	-76.59602	SE	8	4	90°	1	Recreational fishing vessel
2-Jun-09 2-Jun-09			34.02253	-76.54579	SE	8	3	90 45°	1	Recreational fishing vessel
2-Jun-09 2-Jun-09			33.95435	-76.45751	SE	8	4	40°	2	Recreational fishing vessel
2-Jun-09 2-Jun-09			33.87454	-76.47600	NW		2	90°	2	Recreational fishing vessel
	15:20		33.90724	-76.52172	NW	7	2	90°	2	Recreational fishing vessel
2-5011-09	15.20	00	33.80124	-10.32112	1400	1	2	90		Recreational listing vessel

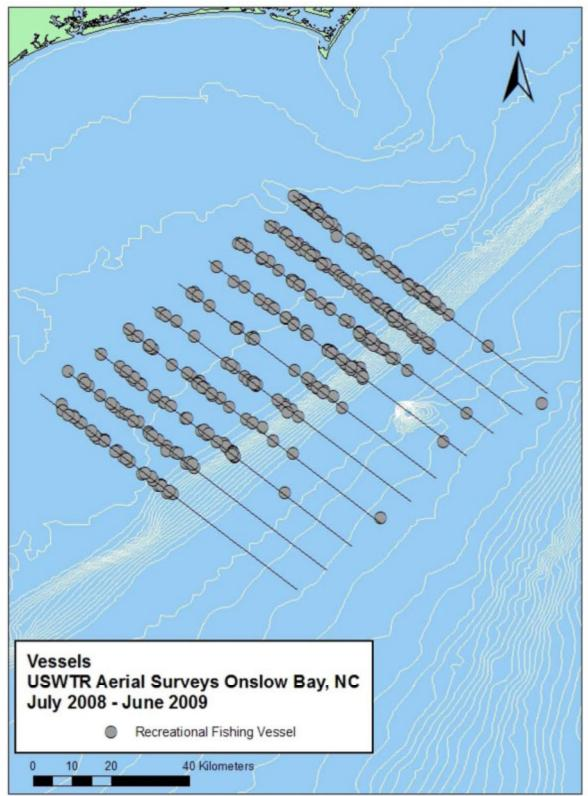


Figure 16. Recreational fishing vessel sightings.

Literature Cited

DeMaster, D. P., Lowry, L. F., Frost, K. J., and R. A. Bengtsson. 2001. The effect of sea state on estimates of abundance for beluga whales (*Delphinapterus leucas*) in Norton Sound, Alaska. Fisheries Bulletin 99: 197-201.

Gómez de Segura, A., Crespo, E. A., Pedraza, S. N., Hammond., P. S., and J. A. Raga. 2006. Abundance of small cetaceans in waters of the central Spanish Mediterranean. Marine Biology, 150: 149-160.

Hiby, L. 1999. The objective identification of duplicate sightings in aerial survey for porpoise. Pages 179-189 *In:* Garner *et al.* (eds.). Marine Mammal Survey and Assessment Methods. Balkema, Rotterdam.

McLellan, W. A., Barco, S. G., Meagher, E. M., Zvalaren, S. D., and A. D. Pabst. 1999. Offshore aerial surveys of two mid-Atlantic sites: Wallops Island and Onslow Bay. University of North Carolina Wilmington technical report.

National Marine Fisheries Service and U.S. Fish and Wildlife Service. 1991. Recovery Plan for U.S. Population of Atlantic Green Turtle. National Marine Fisheries Service, Washington, D.C.

National Marine Fisheries Service and U.S. Fish and Wildlife Service. 1992a. Recovery Plan for the Kemp's Ridley Sea Turtle (*Lepidochelys kempii*). National Marine Fisheries Service, St. Petersburg, Florida.

National Marine Fisheries Service and U.S. Fish and Wildlife Service. 1992b. Recovery Plan for Leatherback Turtles in the U.S. Caribbean, Atlantic, and Gulf of Mexico. National Marine Fisheries Service, St. Petersburg, Florida.

National Marine Fisheries Service and U.S. Fish and Wildlife Service. 1993. Recovery Plan for Hawksbill Turtles in the U.S. Caribbean Sea, Atlantic Ocean, and Gulf of Mexico. National Marine Fisheries Service, St. Petersburg, Florida.

National Marine Fisheries Service and U.S. Fish and Wildlife Service. 2008. Draft Recovery Plan for the Northwest Atlantic Population of the Loggerhead Sea Turtle (*Caretta caretta*), Second Revision. National Marine Fisheries Service, Silver Spring, MD.

Pabst, D.A., Nilsson, P.B., McAlarney, R.J., McLellan, W.A., Aerial Surveys of the proposed Under Sea Warfare Training Range (USWTR) in Onslow Bay, North Carolina, June 2007 to June 2008. Submitted to The Department of the Navy Norfolk, VA. October 1, 2008.

Perrin, W F., Mitchell, E. D., Mead, J. G., Caldwell, D. K., Caldwell, M. C., van Bree, P. J. H., and W. H. Dawbin. 1987. Revision of the spotted dolphins, *Stenella* sp. Marine Mammal Science 3(2): 99-170.

Perrin, W. F., Caldwell, D. K., and M. C. Caldwell. 1994. Atlantic spotted dolphin. pp. 173-190. *In*: S. H. Ridgeway and R. Harrison (eds). Handbook of marine mammals, Volume 5: The first book of dolphins. Academic Press, San Diego, 418 pp.

Torres, L. G., Rosel, P. E., D'Agrosa, D., and A. J. Read. 2003. Improving management of overlapping bottlenose dolphin ecotypes through spatial analysis and genetics. Marine Mammal Science, 19(3): 502-514.

Waring, G. T., Josephson, E., Fairfield-Walsh, C.P., and K. Maze-Foley, editors. 2007. U.S. Atlantic and Gulf of Mexico Marine Mammal Stock Assessments - 2007. NOAA Tech Memo NMFS NE 205; 415 p.

	Date:		Pilot: Co-Pilot: Right Observer:															Page)
Left O	bserver :_		1		Right	t Obse	rver:	1	1	1			Hob	bs:	1				
Time	Waypoint #	Event	Heading	Track #	Obsrv #	Visibility	BSS	Cloud	Glare L	Glare R	Horizontal degree	Vertical Angle	Sighting Cue	Species	Reliability	Min #	Max #	Best Est	Comme
																			63

Codes for Variables on USWTR Aerial Survey Data Sheet

Date: YYYYMMDD	Track#: opportunistic track line=99
Event:	
1.1 = On effort/on track	2.0 = Sighting-breaking track/off effort (real time)
1.2 = Off effort	2.2 = Sighting of commercial fishing vessel
	2.3 = Vessel sighting
3.1 = Change in environmental conditions	2.4 = Sighting of marine mammal (real location)
	2.41 = Location of Sighting Cue, No Animals sighted
10.0 = Opportunistic sighting(s)	2.42 = Break from sighting
PF = Preflight	2.7 = Sighting of sea turtle (real location)
XB = Cross Beach	2.8 = Sighting of large vessel (Military, commercial,
WU = Wheels Up	etc.)
WD = Wheels Down	2.9 = Unidentified sighting, requires comments
TE = Transit Leg on Effort	

Sighted by:1= pilot2= co-pilot3= observer left side4= observer right side

1 = definite 2 = probable 3 = possible/unsure

Sea State:

- 0 = slick, calm, mirror-like 1 = small waves 2 = whitecaps 0-33%, waves 1-2 feet 3 = whitecaps 33-50%, waves 2-3 feet
- 4 = whitecaps 50-65%, waves 3-5 feet
- 5 = whitecaps >65%, waves >5 feet
- 6 = too rough too survey

Cloud Cover:

01 = clear 02 = partly cloudy 03 = continuous layer of clouds 04 = rain 05 = haze 99 = other, requires comments

Glare

0 = No glare	1 = 0-25 %
2 = 25 - 50 %	3 = >50%

Visibility:

- 1 = clear to horizon
- 2 = half the distance to the horizon
- 3 =less than half the distance to the horizon

Sighting Cues:

- 1 = Blow
- 2 =Splash
- 3 = Body Part
- 4 = Breach
- 5 =Other (needs comments)

Vertical Angle is given in rough increments of 20 degrees with 1 being directly on the trackline and 5 being anything outside of survey wide to horizon

Horizontal Angle is given assuming the nose of the plane is 0 degrees and directly off the wing is 90 degrees – measurements are taken from 1-180 on each side of the plane.

Common Name	Scientific Name	Species Code
Cetaceans		
North Atlantic right whale	Eubalaena glacialis	Egl
minke whale	Balaenoptera acutorostrata	Bac
sei whale	Balaenoptera borealis	Bbo
fin whale	Balaenoptera physalis	Bph
Brydes whale	Balaenoptera edeni	Bed
humpback whale	Megaptera novaeangliae	Mno
unidentified balaenopterid	Family Balaenopteridae BALA	
sperm whale	Physeter catadon	Pca
pygmy sperm whale	Kogia breviceps	Kbr
dwarf sperm whale	Kogia simus	Ksi
unidentified Kogia	Kogia spp.	KOGI
bottlenose whale	Hyperodon ampullatus	Ham
Cuvier's beaked whale	Ziphius cavirostris	Zca
Mesoplodon beaked whale	Genus Mesoplodon MESO	
unidentified beaked whale	Family Ziphiidae ZIP	Н
harbor porpoise	Phocoena phocoena	Pph
killer whale	Orcinus orca	Oor
melon-headed whale	Peponocephala electra	Pel
pygmy killer whale	Feresa attenuata	Fat
false killer whale	Pseudorca crassidens	Pcr
Risso's dolphin	Grampus griseus	Ggr
long-finned pilot whale	Globicephala melaena	Gme
short-finned pilot whale	Globicephala macrorhynchus	Gma
unidentified pilot whale	Genus Globicephala GLOB	
rough-toothed dolphin	Steno bredanensis	Sbr
Atlantic white-sided dolphin	Lagenorhynchus acutus	Lac
Fraser's dolphin	Lagenodelphis hosei	Lho
common dolphin	Delphinus delphis	Dde
bottlenose dolphin	Tursiops truncatus	Ttr
spotted dolphin	Stenella frontalis	Sfr
striped dolphin	Stenella coeruleoalba	Sco
spinner dolphin	Stenella clymene	Scl
unidentified Stenella Genus	Stenella S	TEN
unidentified delphinid	Family <i>Delphinidae</i> DELP	
unidentified cetacean		CETA
Pinnipeds		
gray seal	Halichoerus grypus	Hgr
harbor seal	Phoca vitulina	Pvi
harp seal	Phoca groenlandica	Pgr
hooded seal	Cystophora cristata	Ccr
unidentified phocid	Family <i>Phocidae</i> PHOC	
•		
Sea Turtles		
loggerhead	Caretta caretta	Cca
leatherback	Dermochelys coriacea	Dco
green	Chelonia mydas	Cmy
Kemp's ridley	Lepidochelys kempii	Lke
hawksbill	Eretmochelys imbricata	Eim
unidentified sea turtle		TURT
Other interesting sightings		
basking shark	Cetorhinus maximus	Cma
manta ray	Manta birostris	Mbi
ocean sunfish	Manta birostris Mola mola	Mmo
spotted eagle-ray	Aetobatus narinari	Ana
Unidentified elasmobranch		CHON
Unidentified marine vertebrate		VERT

D (
Date	٠	
Daic	٠	

- UNCW USWTR Aerial Survey -

Sighting #_____

Sighting Data Sheet

Initial Sighting on Track			
Time:	WP: S	Sighting Cue:	
Confidence: 1 2 3 4	Vertical Angle: 1 2	3 4 Horizonta	al Bearing in Degrees:
Observer:	Observ	ver Side: L	R
Beaufort Sea State:	Track Line:		
Actual Time and Position	of Sighting		
Time: V	WP #:		
Species:	Numbers: (Low/	/ High/ Best):/	/
Photographer:	Frame Number	s: to	Spacer:
Final Time and Position of	Sighting		
Time: WP#:			

Behavior and Additional Comments:

Complete Sighting Summaries.

Compiled here are all sighting summaries for animals seen during the July 2008-June 2009 USWTR Onslow Bay survey season. Each of the 64 on effort cetacean sightings is represented along with four additional sightings. Sighting 1 on July 16, 2008 and sighting 2 on October 16, 2008 were off effort sightings that occurred during transit between two USWTR track-lines. Sighting 2 on June 1, 2009 occurred within the USWTR range but was seen by the flights co-pilot and is thus recorded as an off effort sighting made on December 30, 2008. This sighting was made a few miles off the coast of the north end of Wrightsville Beach and is included because of it importance in the conservation of the species.

Wednesday, July 16, 2008 Sighting $\#$ 1					
Initial sighting on Track					
Time: NA WP#: NA Lat: NA Long: NA					
Vertical Angle: 2 Horizontal Bearing in Degrees: 90 Sighting Cue: Body					
On/Off Effort: Off Trackline: between 2 - 3 Beaufort Sea State: 1					
Observer: PBN Observer side: Left					
Actual Time and Position of Sighting					
Time: 15:26 WP#: 60 Lat: 33.450539 Long: -76.458058					
Species: <i>Grampus griseus</i> Numbers (Low/High/Best): 15/25/20					
Features used in Species ID: Blunt or square head, body color dark with light "suspenders" on					
flanks, tall falcate dorsal fin.					
Representative images used for Species ID: 666, 672, 673, 678					
Photographer: RJM Frame numbers: 639 to 690 Spacer: None					
Calculated distance from Trackline: NA					
Final Time and Position of Sighting					
Time: NA WP#: NA Lat: NA Long: NA					
Calculated Distance Traveled: NA					
Behavior and Additional Comments					
When first sighted 3 to 5 animals "surfing" front side of waves, later group increased its rate of travel					
and began preforming low leaps and breaches. Heavy rains during the sighting. Animals leaping and					
fast "erratic movements, and non directional travel. Group spread out over hundreds of meters, split					
into smaller sub-groups of pairs, trios or groups of 4-5. Calves were observed					
Thursday, July 17, 2008 Sighting $\#$ 1					
Initial sighting on Track					
Time: 9:45 WP#: 8 Lat: 33.860647 Long: -76.078314					
Vertical Angle: <u>3</u> Horizontal Bearing in Degrees: <u>60</u> Sighting Cue: <u>Body</u>					
Vertical Angle:3Horizontal Bearing in Degrees:60Sighting Cue:BodyOn/Off Effort:OnTrackline:10Beaufort Sea State:3					
On/Off Effort:OnTrackline:10Beaufort Sea State:3Observer:RJMObserver side:Left					
On/Off Effort: On Trackline: 10 Beaufort Sea State: 3 Observer: RJM Observer side: Left Actual Time and Position of Sighting					
On/Off Effort: On Trackline: 10 Beaufort Sea State: 3 Observer: RJM Observer side: Left Actual Time and Position of Sighting Time: 9:44 WP#: 9 Lat: 33.86417 Long: -76.080665					
On/Off Effort: On Trackline: 10 Beaufort Sea State: 3 Observer: RJM Observer side: Left Actual Time and Position of Sighting Time: 9:44 WP#: 9 Lat: 33.86417 Long: -76.080665 Species: Globicephala macrorhynchus Numbers (Low/High/Best): 12 / 20 / 18					
On/Off Effort: On Trackline: 10 Beaufort Sea State: 3 Observer: RJM Observer side: Left Actual Time and Position of Sighting Time: 9:44 WP#: 9 Lat: 33.86417 Long: -76.080665 Species: Globicephala macrorhynchus Numbers (Low/High/Best): 12 / 20 / 18 Features used in Species ID: Dark body, square melon, robust dorsal fin situated ~ 1/3 of the way					
On/Off Effort: On Trackline: 10 Beaufort Sea State: 3 Observer: RJM Observer side: Left Actual Time and Position of Sighting Time: 9:44 WP#: 9 Lat: 33.86417 Long: -76.080665 Species: Globicephala macrorhynchus Numbers (Low/High/Best): 12 / 20 / 18 Features used in Species ID: Dark body, square melon, robust dorsal fin situated ~ 1/3 of the way back the animals body.					
On/Off Effort: On Trackline: 10 Beaufort Sea State: 3 Observer: RJM Observer side: Left Actual Time and Position of Sighting Time: 9:44 WP#: 9 Lat: 33.86417 Long: -76.080665 Species: Globicephala macrorhynchus Numbers (Low/High/Best): 12 / 20 / 18 Features used in Species ID: Dark body, square melon, robust dorsal fin situated ~ 1/3 of the way					
On/Off Effort:OnTrackline:10Beaufort Sea State:3Observer:RJMObserver side:LeftActual Time and Position of SightingTime:9:44WP#:9Lat:33.86417Long:-76.080665Species:Globicephala macrorhynchusNumbers (Low/High/Best):12 / 20 / 18Features used in Species ID:Dark body, square melon, robust dorsal fin situated ~ 1/3 of the wayback the animals body.Representative images used for Species ID:698, 703, 711, 712, 722, 724, 725, 731, 739, 752, 754					
On/Off Effort:OnTrackline:10Beaufort Sea State:3Observer:RJMObserver side:LeftActual Time and Position of SightingTime:9:44WP#:9Lat:33.86417Long:-76.080665Species:Globicephala macrorhynchusNumbers (Low/High/Best):12 / 20 / 18Features used in Species ID:Dark body, square melon, robust dorsal fin situated ~ 1/3 of the wayback the animals body.Representative images used for Species ID:698, 703, 711, 712, 722, 724, 725, 731, 739, 752, 754Photographer:PBNFrame numbers:692 to 793Spacer:794Calculated distance from Trackline:0.5 km					
On/Off Effort:OnTrackline:10Beaufort Sea State:3Observer:RJMObserver side:LeftActual Time and Position of SightingTime:9:44WP#:9Lat:33.86417Long:-76.080665Species:Globicephala macrorhynchusNumbers (Low/High/Best):12 / 20 / 18Features used in Species ID:Dark body, square melon, robust dorsal fin situated ~ 1/3 of the wayback the animals body.Representative images used for Species ID:698, 703, 711, 712, 722, 724, 725, 731, 739, 752, 754Photographer:PBNFrame numbers:692 to 793Spacer:794Final Time and Position of Sighting					
On/Off Effort:OnTrackline:10Beaufort Sea State:3Observer:RJMObserver side:LeftActual Time and Position of SightingTime:9:44WP#:9Lat:33.86417Long:-76.080665Species:Globicephala macrorhynchusNumbers (Low/High/Best):12 / 20 / 18Features used in Species ID:Dark body, square melon, robust dorsal fin situated ~ 1/3 of the wayback the animals body.Representative images used for Species ID:698, 703, 711, 712, 722, 724, 725, 731, 739, 752, 754Photographer:PBNFrame numbers:692 to 793Spacer:Calculated distance from Trackline:0.5 kmFinal Time and Position of SightingTime:9:54WP#:11Lat:33.860877Long:-76.077699					
On/Off Effort:OnTrackline:10Beaufort Sea State:3Observer:RJMObserver side:LeftActual Time and Position of SightingTime:9:44WP#:9Lat:33.86417Long:-76.080665Species:Globicephala macrorhynchusNumbers (Low/High/Best):12 / 20 / 18Features used in Species ID:Dark body, square melon, robust dorsal fin situated ~ 1/3 of the wayback the animals body.Representative images used for Species ID:698, 703, 711, 712, 722, 724, 725, 731, 739, 752, 754Photographer:PBNFrame numbers:692 to 793Spacer:794Calculated distance from Trackline:0.5 kmTime:9:54WP#:11Lat:33.860877Long:-76.077699Calculated Distance Traveled:0.5 km					
On/Off Effort:OnTrackline:10Beaufort Sea State:3Observer:RJMObserver side:LeftActual Time and Position of SightingTime:9:44WP#:9Lat:33.86417Long:-76.080665Species:Globicephala macrorhynchusNumbers (Low/High/Best):12 / 20 / 18Features used in Species ID:Dark body, square melon, robust dorsal fin situated ~ 1/3 of the wayback the animals body.Representative images used for Species ID:698, 703, 711, 712, 722, 724, 725, 731, 739, 752, 754Photographer:PBNFrame numbers:692 to 793Spacer:Calculated distance from Trackline:0.5 kmFinal Time and Position of SightingTime:9:54WP#:11Lat:33.860877Long:Calculated Distance Traveled:0.5 kmBehavior and Additional Comments					
On/Off Effort:OnTrackline:10Beaufort Sea State:3Observer:RJMObserver side:LeftActual Time and Position of SightingTime:9:44WP#:9Lat:33.86417Long:-76.080665Species:Globicephala macrorhynchusNumbers (Low/High/Best):12 / 20 / 18Features used in Species ID:Dark body, square melon, robust dorsal fin situated ~ 1/3 of the wayback the animals body.Representative images used for Species ID:698, 703, 711, 712, 722, 724, 725, 731, 739, 752, 754Photographer:PBNFrame numbers:692 to 793Spacer:Photographer:PBNFrame numbers:692 to 793Spacer:Final Time and Position of SightingTime:9:54WP#:11Lat:33.860877Long:-76.077699Calculated Distance Traveled:0.5 kmBehavior and Additional CommentsAnimals moving slowly and spending much of the time below the surface. Initial sighting was of a					
On/Off Effort:OnTrackline:10Beaufort Sea State:3Observer:RJMObserver side:LeftActual Time and Position of SightingTime:9:44WP#:9Lat:33.86417Long:-76.080665Species:Globicephala macrorhynchusNumbers (Low/High/Best):12 / 20 / 18Features used in Species ID:Dark body, square melon, robust dorsal fin situated ~ 1/3 of the wayback the animals body.Representative images used for Species ID:698, 703, 711, 712, 722, 724, 725, 731, 739, 752, 754Photographer:PBNFrame numbers:692 to 793Spacer:Calculated distance from Trackline:0.5 kmFinal Time and Position of SightingTime:9:54WP#:11Lat:33.860877Long:Calculated Distance Traveled:0.5 kmBehavior and Additional Comments					

behavior.

Thursday, July 17, 2008 Sighting $\#$ 2						
Initial sighting or	n Track					
Time: <u>11:00</u>	WP#:26	Lat:	33.767799	Long: _	-76.34	1207
Vertical Angle:	1 Hori	zontal Bear	ing in Degrees:	90 Sight	ting Cue:	Splash
	On	Trackline		Beaufort Se	a State: _	3
Observer: RJN	Λ	Observer	side: Left			
Actual Time and	Position of	Sighting				
Time: 11:02	WP#: 27	Lat:	33.764159	Long:	-76.34	9701
Species:Tursiops tru				Low/High/Be		/ 30 / 30
Features used in S		hort rostrum	, uniform gray later	al coloration, ro	obust body	, and a
broad based dorsal fi						
Representative im		-		4, 807, 831, 833		
Photographer:		me number		0 Spa	acer:	841
Calculated distance	e from Trac	kline:	0.9 km			
Final Time and F	Position of S	Sighting				
Time: 11:06	WP#: 31	Lat:	33.768778	Long:	-76.36	5262
Calculated Distan	ce Traveled:		1.5 km			
Behavior and Ad	ditional Co	mments				
Animals in three clos	ely paced gro	ups following	one another and t	raveling fast. A	Animals bro	ke the
surface briefly while	surfacing to b	reathe and cr	eated large splashe	es and bubble t	rails.	
				No calve	es were obs	anuad
						erveu
TI	nursday, July	17, 2008 S	ighting # 3	No calve		erved
TI Initial sighting of		17, 2008 Sj	ighting # 3			erveu
Initial sighting or			ighting # 3 33.692073	Long:	-76.37	
Initial sighting or	n Track WP#: 40	Lat:	0 0	Long:		78848
Initial sighting of Time: <u>11:44</u> Vertical Angle:	n Track WP#: 40	Lat: zontal Bear	33.692073	Long:	-76.37 ting Cue:	78848
Initial sighting of Time: <u>11:44</u> Vertical Angle:	n Track WP#: <u>40</u> 3 Hori On	Lat: zontal Bear	33.692073 ing in Degrees: :6	Long: 120 Sight	-76.37 ting Cue:	78848 Splash
Initial sighting of Time: <u>11:44</u> Vertical Angle: <u></u> On/Off Effort: <u></u>	n Track WP#: <u>40</u> <u>3</u> Hori On <u>A</u>	Lat: _ zontal Bear Trackline Observer	33.692073 ing in Degrees: :6	Long: 120 Sight	-76.37 ting Cue:	78848 Splash
Initial sighting of Time: <u>11:44</u> Vertical Angle: <u>0</u> On/Off Effort: <u>0</u> Observer: <u>RJN</u> Actual Time and	h Track WP#: <u>40</u> <u>3</u> Hori On Λ Position of	Lat: zontal Bear Trackline Observer Sighting	<u>33.692073</u> ing in Degrees: : <u>6</u> side: <u>Left</u>	Long: <u>120</u> Sight Beaufort Se	-76.37 ting Cue: a State: _	78848 Splash 2
Initial sighting of Time: <u>11:44</u> Vertical Angle: <u></u> On/Off Effort: <u></u> Observer: <u>RJN</u>	n Track WP#: 40 3 Hori On A Position of WP#: 41	Lat: zontal Bear Trackline Observer Sighting	33.692073 ing in Degrees: <u>6</u> side: <u>Left</u> 33.698622	Long: <u>120</u> Sight Beaufort Se	-76.37 ting Cue: a State:	78848 Splash 2
Initial sighting ofTime:11:44Vertical Angle:On/Off Effort:Observer:RJMActual Time andTime:11:45	h Track WP#: <u>40</u> <u>3</u> Hori On Λ Position of WP#: <u>41</u> ncatus	Lat: _ zontal Bear Trackline Observer Sighting Lat: _	<u>33.692073</u> ing in Degrees: : <u>6</u> side: <u>Left</u> <u>33.698622</u> Numbers (1	Long:	-76.37 ting Cue: a State: -76.38 est):8 /	78848 Splash 2 00418 712 / 12
Initial sighting on Time: <u>11:44</u> Vertical Angle: <u></u> On/Off Effort: <u></u> Observer: <u>RJM</u> Actual Time and Time: <u>11:45</u> Species: <i>Tursiops tru</i>	h Track WP#: 40 3 Hori On A Position of WP#: 41 ncatus pecies ID: pecies ID: F	Lat: _ zontal Bear Trackline Observer Sighting Lat: _	<u>33.692073</u> ing in Degrees: : <u>6</u> side: <u>Left</u> <u>33.698622</u> Numbers (I	Long: <u>120</u> Sight Beaufort Se Low/High/Be n gray color wi	-76.37 ting Cue: a State: -76.38 est):8 / th light sho	2 2 2 2 2 2 2 30418 2 30418 2 30418 2 30418 3000000000000000000000000000000000000
Initial sighting on Time: <u>11:44</u> Vertical Angle: <u>0</u> On/Off Effort: <u>0</u> Observer: <u>RJN</u> Actual Time and Time: <u>11:45</u> Species: <i>Tursiops tru</i> Features used in S blaze ending behind Representative im	h Track WP#: 40 3 Hori On A A Bosition of WP#: 41 ncatus pecies ID: pecies ID: E the dorsal fin. ages used for	Lat: _ zontal Bear Trackline Observer Sighting Lat: _ cobust body a	33.692073 ing in Degrees: <u>6</u> side: <u>Left</u> <u>33.698622</u> Numbers (Interpret of the second	Long: <u>120</u> Sight Beaufort Se Low/High/Be n gray color wi	-76.37 ting Cue: a State: -76.38 est):8 th light sho with the me	2 2 2 2 2 2 2 2 2 2 2 2 2 2 2 2 2 2 2
Initial sighting or Time: <u>11:44</u> Vertical Angle: <u>0</u> On/Off Effort: <u>0</u> Observer: <u>RJN</u> Actual Time and Time: <u>11:45</u> Species: <i>Tursiops tru</i> Features used in S blaze ending behind Representative im Photographer: <u>F</u>	h Track WP#: 40 3 Hori On A Position of WP#: 41 ncatus pecies ID: pecies ID: E the dorsal fin. ages used for 'BN Fra	Lat: zontal Bear Trackline Observer Sighting Lat: <u>Short rostru</u> or Species I me number	33.692073 ing in Degrees: <u>6</u> side: <u>Left</u> <u>33.698622</u> Numbers (1 appearance, uniform m with crease at the D: <u>857, 86</u>	Long: <u>120</u> Sight Beaufort Se Long: Low/High/Be m gray color wi he intersection wi 0, 862, 864, 865	-76.37 ting Cue: a State: -76.38 est):8 th light sho with the me	2 2 2 2 2 2 2 2 2 2 2 2 2 2 2 2 2 2 2
Initial sighting on Time: <u>11:44</u> Vertical Angle: <u>0</u> On/Off Effort: <u>0</u> Observer: <u>RJN</u> Actual Time and Time: <u>11:45</u> Species: <i>Tursiops tru</i> Features used in S blaze ending behind Representative im	h Track WP#: 40 3 Hori On A Position of WP#: 41 ncatus pecies ID: pecies ID: E the dorsal fin. ages used for 'BN Fra	Lat: zontal Bear Trackline Observer Sighting Lat: <u>Short rostru</u> or Species I me number	33.692073 ing in Degrees: <u>6</u> side: <u>Left</u> <u>33.698622</u> Numbers (1 appearance, uniform m with crease at the D: <u>857, 86</u>	Long: <u>120</u> Sight Beaufort Se Long: Low/High/Be m gray color wi he intersection wi 0, 862, 864, 865	-76.37 ting Cue: a State:	78848 Splash 2 00418 712 / 12 oulder elon. 373
Initial sighting or Time: <u>11:44</u> Vertical Angle: <u>0</u> On/Off Effort: <u>0</u> Observer: <u>RJN</u> Actual Time and Time: <u>11:45</u> Species: <i>Tursiops tru</i> Features used in S blaze ending behind Representative im Photographer: <u>F</u>	h Track WP#: 40 3 Hori On A Position of WP#: 41 ncatus pecies ID: pecies ID: E the dorsal fin. ages used for 'BN Fract ce from Trace	Lat: zontal Bear Trackline Observer Sighting Lat: cobust body a Short rostru or Species I me number ckline:	33.692073 ing in Degrees: <u>6</u> side: <u>Left</u> <u>33.698622</u> Numbers (1 appearance, uniform m with crease at the D: <u>857, 866</u> s: <u>852 to 87</u>	Long: <u>120</u> Sight Beaufort Se Long: Low/High/Be m gray color wi he intersection wi 0, 862, 864, 865	-76.37 ting Cue: a State:	78848 Splash 2 00418 712 / 12 oulder elon. 373
Initial sighting or Time: 11:44 Vertical Angle: On/Off Effort: Observer: RJM Actual Time and Time: 11:45 Species: <i>Tursiops tru</i> Features used in S blaze ending behind Representative im Photographer: F Calculated distance Final Time and F	h Track WP#: 40 3 Hori On A Position of WP#: 41 ncatus pecies ID: pecies ID: E the dorsal fin. ages used for 'BN Fract ce from Trace	Lat: zontal Bear Trackline Observer Sighting Lat: cobust body a Short rostru or Species I me number ckline:	33.692073 ing in Degrees: <u>6</u> side: <u>Left</u> <u>33.698622</u> Numbers (1 appearance, uniform m with crease at the D: <u>857, 866</u> s: <u>852 to 87</u>	Long: <u>120</u> Sight Beaufort Se Long: Low/High/Be m gray color wi he intersection wi 0, 862, 864, 865	-76.37 ting Cue: a State:	78848 Splash 2 00418 712 / 12 oulder elon. 373 878
Initial sighting or Time: 11:44 Vertical Angle: On/Off Effort: Observer: RJM Actual Time and Time: 11:45 Species: <i>Tursiops tru</i> Features used in S blaze ending behind Representative im Photographer: F Calculated distance Final Time and F	h Track WP#: 40 3 Hori On A Position of Position of WP#: 41 ncatus pecies ID: the dorsal fin. ages used for PBN Fractor re from Trace Position of S WP#: 42	Lat:	33.692073 ing in Degrees: <u>6</u> side: <u>Left</u> <u>33.698622</u> Numbers (I appearance, uniform m with crease at th D: <u>857, 860</u> s: <u>852 to 87</u> 0.7 km	Long: <u>120</u> Sight Beaufort Se Long: Low/High/Be m gray color wi ne intersection wi 0, 862, 864, 865 7 Spa	-76.37 ting Cue: a State: -76.38 est):8/ th light sho with the me acer:	78848 Splash 2 00418 712 / 12 oulder elon. 373 878
Initial sighting of Time: 11:44 Vertical Angle: On/Off Effort: Observer: Actual Time and Time: J1:45 Species: Tursiops tru Features used in S blaze ending behind Representative im Photographer: Final Time and F Time:	h Track WP#: 40 3 Hori On A Position of Position of WP#: 41 ncatus pecies ID: the dorsal fin. ages used for 'BN Frace ce from Trace Position of S WP#: 42 ce Traveled:	Lat:	33.692073 ing in Degrees: <u>6</u> side: <u>Left</u> <u>33.698622</u> Numbers (1 appearance, uniform m with crease at the D: <u>857, 866</u> s: <u>852 to 87</u> 0.7 km <u>33.700454</u>	Long: <u>120</u> Sight Beaufort Se Long: Low/High/Be m gray color wi ne intersection wi 0, 862, 864, 865 7 Spa	-76.37 ting Cue: a State: -76.38 est):8/ th light sho with the me acer:	78848 Splash 2 00418 712 / 12 oulder elon. 373 878
Initial sighting on Time: <u>11:44</u> Vertical Angle: <u></u> On/Off Effort: <u></u> Observer: <u>RJM</u> Actual Time and Time: <u>11:45</u> Species: <i>Tursiops tru</i> Features used in S blaze ending behind Representative im Photographer: <u>F</u> Calculated distance Final Time and F Time: <u>11:51</u> Calculated Distance Behavior and Ad	h Track WP#: 40 3 Hori On A Position of WP#: 41 ncatus pecies ID: <u>F</u> the dorsal fin. ages used for BN Fra ce from Trace Position of S WP#: 42 ce Traveled: ditional Co	Lat:	33.692073 ing in Degrees: <u>6</u> side: <u>Left</u> <u>33.698622</u> Numbers (1 appearance, uniform m with crease at th D: <u>857, 860</u> s: <u>852 to 87</u> 0.7 km <u>33.700454</u> 0.5 km	Long: <u>120</u> Sight Beaufort Se Long: Low/High/Be m gray color wi he intersection wi 0, 862, 864, 865 7 Spa Long:	-76.37 ting Cue: a State: -76.38 est):8/ th light sho with the me 5, 868, 871, 8 acer: -76.3	78848 Splash 2 00418 712 / 12 oulder elon. 373 878 7529
Initial sighting on Time: 11:44 Vertical Angle: On/Off Effort: Observer: RJM Actual Time and Time: 11:45 Species: Tursiops tru Features used in S blaze ending behind Representative im Photographer: F Calculated distance Final Time and F Time: 11:51 Calculated Distance	h Track WP#: 40 3 Hori On A Position of WP#: 41 ncatus pecies ID: <u>F</u> the dorsal fin. ages used for BN Fra ce from Trace Position of S WP#: 42 ce Traveled: ditional Co	Lat:	33.692073 ing in Degrees: 6 side: Left 33.698622 Numbers (I appearance, uniform m with crease at th D: 857, 860 s: 852 to 87 0.7 km 33.700454 0.5 km	Long: <u>120</u> Sight Beaufort Se Long: Low/High/Be n gray color wi ine intersection wi be intersection wi cong: Long: Long: Long: Long: Long:	-76.37 ting Cue: a State: -76.38 est): * 868, 871, 8 acer: -76.3 a large spla	2 50418 2 0418 12 / 12 0418 12 / 12 0418 12 / 12 0418 12 / 12 12 12 / 12 13 12 / 12 14 12 / 12 12 12 / 12 12 / 12 /
Initial sighting on Time: <u>11:44</u> Vertical Angle: <u>0</u> On/Off Effort: <u>0</u> Observer: <u>RJM</u> Actual Time and Time: <u>11:45</u> Species: <i>Tursiops tru</i> Features used in S blaze ending behind Representative im Photographer: <u>F</u> Calculated distance Final Time and F Time: <u>11:51</u> Calculated Distance Behavior and Ad Animals were moving	h Track WP#: 40 3 Hori On A Position of WP#: 41 ncatus pecies ID: <u>F</u> the dorsal fin. ages used for BN Fra ce from Trace Position of S WP#: 42 ce Traveled: ditional Co	Lat:	33.692073 ing in Degrees: 6 side: Left 33.698622 Numbers (I appearance, uniform m with crease at th D: 857, 860 s: 852 to 87 0.7 km 33.700454 0.5 km	Long: <u>120</u> Sight Beaufort Se Long: Low/High/Be n gray color wi ine intersection wi be intersection wi cong: Long: Long: Long: Long: Long:	-76.37 ting Cue: a State: -76.38 est): * 868, 871, 8 acer: -76.3 a large spla	2 50418 2 0418 12 / 12 0418 12 / 12 0418 12 / 12 0418 12 / 12 12 12 / 12 13 12 / 12 14 12 / 12 12 12 / 12 12 / 12 /

Friday, July 17, 2009 Sighting $\#$ 4			
Initial sighting on Track			
Time: <u>11:44</u> WP#: <u>40</u> Lat: <u>33.692073</u> Long: <u>-76.37885</u>			
Vertical Angle: <u>3</u> Horizontal Bearing in Degrees: <u>120</u> Sighting Cue: <u>Bo</u>	dy		
On/Off Effort: On Trackline: 6 Beaufort Sea State: 2			
Observer: RJM Observer side: Left			
Actual Time and Position of Sighting			
Time: 11:54 WP#: 43 Lat: 33.703817 Long: -76.380409			
Species: <i>Globicephala macrorhynchus</i> Numbers (Low/High/Best): 10/12/1.	2		
Features used in Species ID: Dark body, bulbous/square melon, backwards sloping dorsal fin			
positioned far anterior on animal	022		
Representative images used for Species ID: 847, 850, 893, 897, 900, 904, 912, 913, 916, 929,	933		
Photographer: PBN Frame numbers: 842 - 972 Spacer: 973 Calculated distance from Trackline: 1.3 km			
Final Time and Position of Sighting			
Time: 12:09 WP#: 44 Lat: 33.709303 Long: -76.37812			
Calculated Distance Traveled: 0.7 km			
Behavior and Additional Comments			
Group made up of singles or pairs of animals in a well spaced line. During almost the entire observa	ation		
period individuals were hanging at the surface holding very still taking occasional breaths. At first t	here		
were around 7 animals "resting" at the surface but by the end of the encounter all animals were			
hanging at the surface. There were calves observed			
2 August 2008 Sighting # 1			
Initial sighting on Track			
Time: 10:54 WP#: 25 Lat: 33.791186 Long: -76.791186			
Vertical Angle: 2 Horizontal Bearing in Degrees: 90 Sighting Cue: Bo	dy		
On/Off Effort: On Trackline: <u>3</u> Beaufort Sea State: <u>2</u>			
Observer: RJM Observer side: Right			
Actual Time and Position of Sighting			
Time: 10:56 WP#: 26 Lat: 33.789778 Long: -76.893012			
Species:Stenella frontalis Numbers (Low/High/Best): 21/23/2	2		
Features used in Species ID: White rostrum tip, coloration patterns (spots, blaze on flanks,			
alternating dark and light "bands" when viewed from above)			
Representative images used for Species ID: <u>1123, 1124, 1128, 1129, 1130, 1134, 1136, 114</u>	11		
Photographer: RJM Frame numbers: <u>1102-1143</u> Spacer: <u>1144</u>			
Calculated distance from Trackline: 0.6 km			
Final Time and Position of Sighting			
Time: 11.01 WP#: 22 Lat: 33.789455 Long: -76.890461			
Calculated Distance Traveled: 0.2 km			
Behavior and Additional Comments			
Animals traveling "in a long line". Four mother/calf pairs, at least two of the calves seemed very small.			

Tuesday, August 4, 2009 $\mathbf{Sighting}~\#$ 1	
Initial sighting on Track	
Time: <u>12:37</u> WP#: <u>44</u> Lat: <u>34.01310</u> Long: <u>-76.26651</u>	
Vertical Angle: <u>3</u> Horizontal Bearing in Degrees: <u>90</u> Sighting Cue: <u>Body</u>	
On/Off Effort: On Trackline: 10 Beaufort Sea State: 2	
Observer: PBN Observer side: Left	
Actual Time and Position of Sighting	
Time: 12:38 WP#: 45 Lat: 34.01133 Long: -76.27702	
Species: <i>Tursiops truncatus</i> Numbers (Low/High/Best): 9/11/9	
Features used in Species ID: Short rostrums, gray, sturdy/stocky, darker dorsal cape evident on	
some animals	_
Representative images used for Species ID:1159, 1162, 1164, 1168, 1175, 1177	_
Photographer: RJM Frame numbers: <u>1145 - 1183</u> Spacer: <u>1184</u>	I,
Calculated distance from Trackline: <u>1.0 km</u>	
Final Time and Position of Sighting	
Time: 12:51 WP#: 46 Lat: 34.01169 Long: -76.28705	
Calculated Distance Traveled: 0.9 km	
Behavior and Additional Comments	
Fast travel, lots of splashes. Long dive times, lost dolphins several times (in BSS 2 with good sighting	
conditions) - evasive behavior of feeding? One mother/calf pair (calf seemed very small, less then half o	f
the length of the mother).	
	_
15 October 2008 Sighting # 1	
15 October 2008 Sighting # 1 Initial sighting on Track	
Initial sighting on Track Time: 9:40 WP#: 6 Lat: 33.621686 Long: -76.421251	
Initial sighting on TrackTime:9:40WP#:6Lat:33.621686Long:-76.421251Vertical Angle:3Horizontal Bearing in Degrees:60Sighting Cue:Body	
Initial sighting on Track Time: 9:40 WP#: 6 Lat: 33.621686 Long: -76.421251 Vertical Angle: 3 Horizontal Bearing in Degrees: 60 Sighting Cue: Body On/Off Effort: On Trackline: 5 Beaufort Sea State: 3	
Initial sighting on TrackTime:9:40WP#:6Lat:33.621686Long:-76.421251Vertical Angle:3Horizontal Bearing in Degrees:60Sighting Cue:Body	
Initial sighting on Track Time: 9:40 WP#: 6 Lat: 33.621686 Long: -76.421251 Vertical Angle: 3 Horizontal Bearing in Degrees: 60 Sighting Cue: Body On/Off Effort: On Trackline: 5 Beaufort Sea State: 3	
Initial sighting on Track Time: 9:40 WP#: 6 Lat: 33.621686 Long: -76.421251 Vertical Angle: 3 Horizontal Bearing in Degrees: 60 Sighting Cue: Body On/Off Effort: On Trackline: 5 Beaufort Sea State: 3 Observer: RJM Observer side: Right Actual Time and Position of Sighting	
Initial sighting on Track Time: 9:40 WP#: 6 Lat: 33.621686 Long: -76.421251 Vertical Angle: 3 Horizontal Bearing in Degrees: 60 Sighting Cue: Body On/Off Effort: On Trackline: 5 Beaufort Sea State: 3 Observer: RJM Observer side: Right	
Initial sighting on Track Time: 9:40 WP#: 6 Lat: 33.621686 Long: -76.421251 Vertical Angle: 3 Horizontal Bearing in Degrees: 60 Sighting Cue: Body On/Off Effort: On Trackline: 5 Beaufort Sea State: 3 Observer: RJM Observer side: Right Actual Time and Position of Sighting Time: 9:41 WP#: 7 Lat: 33.616653 Long: -76.415914	
Initial sighting on Track Time: 9:40 WP#: 6 Lat: 33.621686 Long: -76.421251 Vertical Angle: 3 Horizontal Bearing in Degrees: 60 Sighting Cue: Body On/Off Effort: On Trackline: 5 Beaufort Sea State: 3 Observer: RJM Observer side: Right 3 Actual Time and Position of Sighting Track: 33.616653 Long: -76.415914 Species: Tursiops truncatus Numbers (Low/High/Best): 20/30/25	
Initial sighting on Track Time: 9:40 WP#: 6 Lat: 33.621686 Long: -76.421251 Vertical Angle: 3 Horizontal Bearing in Degrees: 60 Sighting Cue: Body On/Off Effort: On Trackline: 5 Beaufort Sea State: 3 Observer: RJM Observer side: Right 3 Actual Time and Position of Sighting Track: 33.616653 Long: -76.415914 Species: Tursiops truncatus Numbers (Low/High/Best): 20/30/25	
Initial sighting on Track Time: 9:40 WP#: 6 Lat: 33.621686 Long: -76.421251 Vertical Angle: 3 Horizontal Bearing in Degrees: 60 Sighting Cue: Body On/Off Effort: On Trackline: 5 Beaufort Sea State: 3 Observer: RJM Observer side: Right 3 Actual Time and Position of Sighting Time: 9:41 WP#: 7 Lat: 33.616653 Long: -76.415914 Species: Tursiops truncatus Numbers (Low/High/Best): 20/30/25 Features used in Species ID: Sturdy animals with short rostrums, distinct high cape Representative images used for Species ID: 1286, 1302, 1306 - 1308 Photographer: RJM Frame numbers: 1271 - 1312 Spacer: None	
Initial sighting on Track Time: 9:40 WP#: 6 Lat: 33.621686 Long: -76.421251 Vertical Angle: 3 Horizontal Bearing in Degrees: 60 Sighting Cue: Body On/Off Effort: On Trackline: 5 Beaufort Sea State: 3 Observer: RJM Observer side: Right 3 Actual Time and Position of Sighting Time: 9:41 WP#: 7 Lat: 33.616653 Long: -76.415914 Species: Tursiops truncatus Numbers (Low/High/Best): 20/30/25 Features used in Species ID: Sturdy animals with short rostrums, distinct high cape	
Initial sighting on Track Time: 9:40 WP#: 6 Lat: 33.621686 Long: -76.421251 Vertical Angle: 3 Horizontal Bearing in Degrees: 60 Sighting Cue: Body On/Off Effort: On Trackline: 5 Beaufort Sea State: 3 Observer: RJM Observer side: Right 3 Actual Time and Position of Sighting Time: 9:41 WP#: 7 Lat: 33.616653 Long: -76.415914 Species: Tursiops truncatus Numbers (Low/High/Best): 20/30/25 Features used in Species ID: Sturdy animals with short rostrums, distinct high cape Representative images used for Species ID: 1286, 1302, 1306 - 1308 Photographer: RJM Frame numbers: 1271 - 1312 Spacer: None	
Initial sighting on Track Time: 9:40 WP#: 6 Lat: 33.621686 Long: -76.421251 Vertical Angle: 3 Horizontal Bearing in Degrees: 60 Sighting Cue: Body On/Off Effort: On Trackline: 5 Beaufort Sea State: 3 Observer: RJM Observer side: Right 3 3 Actual Time and Position of Sighting Time: 9:41 WP#: 7 Lat: 33.616653 Long: -76.415914 Species: Tursiops truncatus Numbers (Low/High/Best): 20/30/25 Features used in Species ID: Sturdy animals with short rostrums, distinct high cape Representative images used for Species ID: 1286, 1302, 1306 - 1308 Photographer: RJM Frame numbers: 1271 - 1312 Spacer: None Calculated distance from Trackline: 0.7 km 0.7 km 1286, 1302, 1306 - 1308	
Initial sighting on Track Time: 9:40 WP#: 6 Lat: 33.621686 Long: -76.421251 Vertical Angle: 3 Horizontal Bearing in Degrees: 60 Sighting Cue: Body On/Off Effort: On Trackline: 5 Beaufort Sea State: 3 Observer: RJM Observer side: Right Actual Time and Position of Sighting Time: 9:41 WP#: 7 Lat: 33.616653 Long: -76.415914 Species: Tursiops truncatus Numbers (Low/High/Best): 20/30/25 Features used in Species ID: Sturdy animals with short rostrums, distinct high cape Representative images used for Species ID: 1286, 1302, 1306 - 1308 Photographer: RJM Frame numbers: 1271 - 1312 Spacer: None Calculated distance from Trackline: 0.7 km 0.7 km Final Time and Position of Sighting	
Initial sighting on Track Time: 9:40 WP#: 6 Lat: 33.621686 Long: -76.421251 Vertical Angle: 3 Horizontal Bearing in Degrees: 60 Sighting Cue: Body On/Off Effort: On Trackline: 5 Beaufort Sea State: 3 Observer: RJM Observer side: Right 3 Actual Time and Position of Sighting Time: 9:41 WP#: 7 Lat: 33.616653 Long: -76.415914 Species: Tursiops truncatus Numbers (Low/High/Best): 20/30/25 Features used in Species ID: Sturdy animals with short rostrums, distinct high cape Representative images used for Species ID: 1286, 1302, 1306 - 1308 Photographer: RJM Frame numbers: 1271 - 1312 Spacer: None Calculated distance from Trackline: 0.7 km 0.7 km 1271 - 1312 Spacer: None Final Time and Position of Sighting Time: 9:51 WP#: 8 Lat: 33.618865 Long: -76.421931 Calculated Distance Traveled: 0.6 km	
Initial sighting on Track Time: 9:40 WP#: 6 Lat: 33.621686 Long: -76.421251 Vertical Angle: 3 Horizontal Bearing in Degrees: 60 Sighting Cue: Body On/Off Effort: On Trackline: 5 Beaufort Sea State: 3 Observer: RJM Observer side: Right Actual Time and Position of Sighting Time: 9:41 WP#: 7 Lat: 33.616653 Long: -76.415914 Species: Tursiops truncatus Numbers (Low/High/Best): 20/30/25 Features used in Species ID: Sturdy animals with short rostrums, distinct high cape Representative images used for Species ID: 1286, 1302, 1306 - 1308 Photographer: RJM Frame numbers: 1271 - 1312 Spacer: None Calculated distance from Trackline: 0.7 km 0.7 km 0.7 km 0.7 km 0.7 km Final Time and Position of Sighting 128: 13.618865 Long: -76.421931 0.6 km Behavior and Additional Comments 0.6 km 0.6 km 0.6 km 0.6 km	
Initial sighting on Track Time: 9:40 WP#: 6 Lat: 33.621686 Long: -76.421251 Vertical Angle: 3 Horizontal Bearing in Degrees: 60 Sighting Cue: Body On/Off Effort: On Trackline: 5 Beaufort Sea State: 3 Observer: RJM Observer side: Right Actual Time and Position of Sighting Time: 9:41 WP#: 7 Lat: 33.616653 Long: -76.415914 Species: Tursiops truncatus Numbers (Low/High/Best): 20/30/25 Features used in Species ID: Sturdy animals with short rostrums, distinct high cape Representative images used for Species ID: 1286, 1302, 1306 - 1308 Photographer: RJM Frame numbers: 1271 - 1312 Spacer: None Calculated distance from Trackline: 0.7 km 0.7 km Final Time and Position of Sighting Time: 9:51 WP#: 8 Lat: 33.618865 Long: -76.421931 Calculated Distance Traveled: 0.6 km 0.6 km Behavior and Additional Comments Spaced out group - lo	
Initial sighting on Track Time: 9:40 WP#: 6 Lat: 33.621686 Long: -76.421251 Vertical Angle: 3 Horizontal Bearing in Degrees: 60 Sighting Cue: Body On/Off Effort: On Trackline: 5 Beaufort Sea State: 3 Observer: RJM Observer side: Right Actual Time and Position of Sighting Time: 9:41 WP#: 7 Lat: 33.616653 Long: -76.415914 Species: Tursiops truncatus Numbers (Low/High/Best): 20/30/25 Features used in Species ID: Sturdy animals with short rostrums, distinct high cape Representative images used for Species ID: 1286, 1302, 1306 - 1308 Photographer: RJM Frame numbers: 1271 - 1312 Spacer: None Calculated distance from Trackline: 0.7 km 0.7 km 0.7 km 0.7 km 0.7 km Final Time and Position of Sighting 128: 13.618865 Long: -76.421931 0.6 km Behavior and Additional Comments 0.6 km 0.6 km 0.6 km 0.6 km	

Thursday, October 15, 2009 Sighting $\#$ 2
Initial sighting on Track
Time: 13:59 WP#: 39 Lat: 34.082779 Long: -76.756875
Vertical Angle: <u>2</u> Horizontal Bearing in Degrees: <u>90</u> Sighting Cue: <u>Body</u>
On/Off Effort: On Trackline: 7 Beaufort Sea State: 2
Observer: PBN Observer side: Left
Actual Time and Position of Sighting
Time: 14:02 WP#: 40 Lat: 34.088073 Long: -76.760254
Species:Tursiops truncatus Numbers (Low/High/Best): 3/3/3
Features used in Species ID: Fairly large, falcate dorsal fin, over all sturdy impression, short
rostrums, dark high cape
Representative images used for Species ID: 1313, 1317, 1318, 1323, 1326
Photographer: RJM Frame numbers: 1313 - 1357 Spacer: None Calculated distance from Trackline: 0.7 km 0.7 km 0.7 km 0.7 km
Final Time and Position of Sighting
Time: 14:12 WP#: 41 Lat: 34.098269 Long: -76.764306
Calculated Distance Traveled: 1.2 km
Behavior and Additional Comments
Slow traveling, mainly subsurface. Close together.
No calves were observed.
15 October 2008 Sighting # 3
15 October 2008 Sighting # 3
Initial sighting on Track
Initial sighting on Track Time: 14:45 WP#: 50 Lat: 33.891100 Long: -76.373233
Initial sighting on TrackTime:14:45WP#:50Lat:33.891100Long:-76.373233Vertical Angle:2Horizontal Bearing in Degrees:90Sighting Cue:Body
Initial sighting on TrackTime:14:45WP#:50Lat:33.891100Long:-76.373233Vertical Angle:2Horizontal Bearing in Degrees:90Sighting Cue:BodyOn/Off Effort:OnTrackline:8Beaufort Sea State:3
Initial sighting on TrackTime:14:45WP#:50Lat:33.891100Long:-76.373233Vertical Angle:2Horizontal Bearing in Degrees:90Sighting Cue:BodyOn/Off Effort:OnTrackline:8Beaufort Sea State:3Observer:RJMObserver side:Right
Initial sighting on Track Time: 14:45 WP#: 50 Lat: 33.891100 Long: -76.373233 Vertical Angle: 2 Horizontal Bearing in Degrees: 90 Sighting Cue: Body On/Off Effort: On Trackline: 8 Beaufort Sea State: 3 Observer: RJM Observer side: Right
Initial sighting on TrackTime:14:45WP#:50Lat:33.891100Long:-76.373233Vertical Angle:2Horizontal Bearing in Degrees:90Sighting Cue:BodyOn/Off Effort:OnTrackline:8Beaufort Sea State:3Observer:RJMObserver side:RightTime: 14:46WP#:51Lat:33.892292Long:-76.370334
Initial sighting on TrackTime:14:45WP#:50Lat:33.891100Long:-76.373233Vertical Angle:2Horizontal Bearing in Degrees:90Sighting Cue:BodyOn/Off Effort:OnTrackline:8Beaufort Sea State:3Observer:RJMObserver side:RightActual Time and Position of SightingImage: Comparison of
Initial sighting on TrackTime:14:45WP#:50Lat:33.891100Long:-76.373233Vertical Angle:2Horizontal Bearing in Degrees:90Sighting Cue:BodyOn/Off Effort:OnTrackline:8Beaufort Sea State:3Observer:RJMObserver side:RightTime: 14:46WP#:51Lat:33.892292Long:-76.370334
Initial sighting on Track Time: 14:45 WP#: 50 Lat: 33.891100 Long: -76.373233 Vertical Angle: 2 Horizontal Bearing in Degrees: 90 Sighting Cue: Body On/Off Effort: On Trackline: 8 Beaufort Sea State: 3 Observer: RJM Observer side: Right Actual Time and Position of Sighting Time: 14:46 WP#: 51 Lat: 33.892292 Long: -76.370334 Species: Tursiops truncatus Numbers (Low/High/Best): 16/22/19 Features used in Species ID: High, distinct dark gray cape, falcate dorsal fin, short rostrum
Initial sighting on TrackTime:14:45WP#:50Lat:33.891100Long:-76.373233Vertical Angle:2Horizontal Bearing in Degrees:90Sighting Cue:BodyOn/Off Effort:OnTrackline:8Beaufort Sea State:3Observer:RJMObserver side:RightActual Time and Position of SightingTime:14:46WP#:51Lat:33.892292Long:-76.370334Species:Tursiops truncatusNumbers (Low/High/Best):16 / 22 / 19Features used in Species ID:High, distinct dark gray cape, falcate dorsal fin, short rostrumRepresentative images used for Species ID:1361 - 1363, 1374, 1375, 1381 - 1383, 1390, 1391
Initial sighting on TrackTime:14:45WP#:50Lat:33.891100Long:-76.373233Vertical Angle:2Horizontal Bearing in Degrees:90Sighting Cue:BodyOn/Off Effort:OnTrackline:8Beaufort Sea State:3Observer:RJMObserver side:RightActual Time and Position of SightingTime:14:46WP#:51Lat:33.892292Long:-76.370334Species:Tursiops truncatusNumbers (Low/High/Best):16 / 22 / 19Features used in Species ID:High, distinct dark gray cape, falcate dorsal fin, short rostrumRepresentative images used for Species ID:1361 - 1363, 1374, 1375, 1381 - 1383, 1390, 1391
Initial sighting on TrackTime:14:45WP#:50Lat:33.891100Long:-76.373233Vertical Angle:2Horizontal Bearing in Degrees:90Sighting Cue:BodyOn/Off Effort:OnTrackline:8Beaufort Sea State:3Observer:RJMObserver side:RightActual Time and Position of SightingTime:14:46WP#:51Lat:33.892292Long:-76.370334Species:Tursiops truncatusNumbers (Low/High/Best):16 / 22 / 1916 / 22 / 19Features used in Species ID:High, distinct dark gray cape, falcate dorsal fin, short rostrumRepresentative images used for Species ID:1361 - 1363, 1374, 1375, 1381 - 1383, 1390, 1391Photographer:RJMFrame numbers:1358 - 1404Spacer:NoneCalculated distance from Trackline:0.3 km
Initial sighting on TrackTime:14:45WP#:50Lat:33.891100Long:-76.373233Vertical Angle:2Horizontal Bearing in Degrees:90Sighting Cue:BodyOn/Off Effort:OnTrackline:8Beaufort Sea State:3Observer:RJMObserver side:RightActual Time and Position of SightingTime:14:46WP#:51Lat:33.892292Long:-76.370334Species:Tursiops truncatusNumbers (Low/High/Best):16/22/19Features used in Species ID:High, distinct dark gray cape, falcate dorsal fin, short rostrumRepresentative images used for Species ID:1361 - 1363, 1374, 1375, 1381 - 1383, 1390, 1391Photographer:RJMFrame numbers:1358 - 1404Spacer:NoneCalculated distance from Trackline:0.3 kmFinal Time and Position of Sighting
Initial sighting on TrackTime:14:45WP#:50Lat:33.891100Long:-76.373233Vertical Angle:2Horizontal Bearing in Degrees:90Sighting Cue:BodyOn/Off Effort:OnTrackline:8Beaufort Sea State:3Observer:RJMObserver side:RightActual Time and Position of SightingTime:14:46WP#:51Lat:33.892292Long:-76.370334Species:Tursiops truncatusNumbers (Low/High/Best):16/22/19Features used in Species ID:High, distinct dark gray cape, falcate dorsal fin, short rostrumRepresentative images used for Species ID:1361 - 1363, 1374, 1375, 1381 - 1383, 1390, 1391Photographer:RJMFrame numbers:1358 - 1404Spacer:NoneCalculated distance from Trackline:0.3 kmFinal Time and Position of SightingTime:14:51WP#:52Lat:33.888667Long:-76.366554
Initial sighting on TrackTime:14:45WP#:50Lat:33.891100Long:-76.373233Vertical Angle:2Horizontal Bearing in Degrees:90Sighting Cue:BodyOn/Off Effort:OnTrackline:8Beaufort Sea State:3Observer:RJMObserver side:RightActual Time and Position of SightingTime:14:46WP#:51Lat:33.892292Long:-76.370334Species:Tursiops truncatusNumbers (Low/High/Best):16 / 22 / 19Features used in Species ID:High, distinct dark gray cape, falcate dorsal fin, short rostrumRepresentative images used for Species ID:1361 - 1363, 1374, 1375, 1381 - 1383, 1390, 1391Photographer:RJMFrame numbers:1358 - 1404Spacer:NoneCalculated distance from Trackline:0.3 kmFinal Time and Position of SightingTime:14:51WP#:52Lat:33.888667Long:-76.366554Calculated Distance Traveled:0.5 km
Initial sighting on TrackTime:14:45WP#:50Lat:33.891100Long:-76.373233Vertical Angle:2Horizontal Bearing in Degrees:90Sighting Cue:BodyOn/Off Effort:OnTrackline:8Beaufort Sea State:3Observer:RJMObserver side:RightActual Time and Position of SightingTime:14:46WP#:51Lat:33.892292Long:-76.370334Species:Tursiops truncatusNumbers (Low/High/Best):16 / 22 / 19Features used in Species ID:High, distinct dark gray cape, falcate dorsal fin, short rostrumRepresentative images used for Species ID:1361 - 1363, 1374, 1375, 1381 - 1383, 1390, 1391Photographer:RJMFrame numbers:1358 - 1404Spacer:NoneCalculated distance from Trackline:0.3 kmFinal Time and Position of SightingTime:14:51WP#:52Lat:33.888667Long:-76.366554Calculated Distance Traveled:0.5 kmBehavior and Additional Comments
Initial sighting on TrackTime:14:45WP#:50Lat:33.891100Long:-76.373233Vertical Angle:2Horizontal Bearing in Degrees:90Sighting Cue:BodyOn/Off Effort:OnTrackline:8Beaufort Sea State:3Observer:RJMObserver side:RightActual Time and Position of SightingTime:14:46WP#:51Lat:33.892292Long:-76.370334Species:Tursiops truncatusNumbers (Low/High/Best):16 / 22 / 19Features used in Species ID:High, distinct dark gray cape, falcate dorsal fin, short rostrumRepresentative images used for Species ID:1361 - 1363, 1374, 1375, 1381 - 1383, 1390, 1391Photographer:RJMFrame numbers:1358 - 1404Spacer:NoneCalculated distance from Trackline:0.3 kmFinal Time and Position of SightingTime:14:51WP#:52Lat:33.888667Long:-76.366554Calculated Distance Traveled:0.5 km
Initial sighting on TrackTime:14:45WP#:50Lat:33.891100Long:-76.373233Vertical Angle:2Horizontal Bearing in Degrees:90Sighting Cue:BodyOn/Off Effort:OnTrackline:8Beaufort Sea State:3Observer:RJMObserver side:RightActual Time and Position of SightingTime:14:46WP#:51Lat:33.892292Long:-76.370334Species:Tursiops truncatusNumbers (Low/High/Best):16 / 22 / 19Features used in Species ID:High, distinct dark gray cape, falcate dorsal fin, short rostrumRepresentative images used for Species ID:1361 - 1363, 1374, 1375, 1381 - 1383, 1390, 1391Photographer:RJMFrame numbers:1358 - 1404Spacer:NoneCalculated distance from Trackline:0.3 kmFinal Time and Position of SightingTime:14:51WP#:52Lat:33.888667Long:-76.366554Calculated Distance Traveled:0.5 kmBehavior and Additional Comments

	10	Octobe	r 2008 Sig	shting # 1		
Initial sighting c						
Time: 15:11	WP#:	40	Lat:	33.42462	Long:	-76.556023
Vertical Angle:	3				90 Sightin	g Cue: <u>Body</u>
On/Off Effort:				2	Beaufort Sea S	State: 2
Observer: R.	JM	C	bserver s	ide: Right		
Actual Time and	d Positi	on of Sig	ghting			
Time: 15:11		41	Lat:	33.432662	_ • _	-76.562262
Species:Tursiops tr					Low/High/Best)	
Features used in					y, lateral blaze en	ding behind
dorsal fine, white co					0 1/01 1/02 1/3	30,1432, 1438-1442
Photographer:				1407 - 144		er: 1447
Calculated distan						
Final Time and						
Time: 15:14			-	33 137178	Long	-76.563115
Calculated Dista				4113 km	Long	70.303113
Behavior and A					-	
Single animal movir				ly good disturban	ce at surface whe	on surfacing
	ig manny	, 50050110		ly good distandan		in surfacility.
					No calves v	were observed.
			r 2008 Sig	ghting # 2		
Initial sighting o	on Trac	k				
Time: N/A	on Trac WP#:	k N/A	Lat:	N/A	Long:	N/A
Time: <u>N/A</u> Vertical Angle: _	on Trac WP#: 3	k <u>N/A</u> Horizor	Lat:	N/A ng in Degrees:	90 Sightin	g Cue: Body
Time: <u>N/A</u> Vertical Angle: _ On/Off Effort: _	On Trac WP#: 3 Off	k <u>N/A</u> Horizor T	Lat: ntal Bearin rackline:	N/A ng in Degrees: 1 and 2	_ 0	g Cue: Body
Time: <u>N/A</u> Vertical Angle: _ On/Off Effort: Observer:P	On Trac WP#: 3 Off 3N	k N/A Horizor T C	Lat:	N/A ng in Degrees: 1 and 2	90 Sightin	g Cue: Body
Time: <u>N/A</u> Vertical Angle: <u></u> On/Off Effort: <u></u> Observer: <u>Pf</u> Actual Time and	on Trac WP#: <u>3</u> Off BN d Positi	k N/A Horizor T C on of Sig	Lat:	N/A ng in Degrees: 1 and 2 ide: Right	90 Sightin Beaufort Sea S	g Cue: <u>Body</u> State: 2
Time: <u>N/A</u> Vertical Angle: <u></u> On/Off Effort: <u></u> Observer: <u>Pf</u> Actual Time and Time: <u>15:19</u>	On Trac WP#: <u>3</u> Off BN d Positi WP#:	k N/A Horizor T C on of Sig	Lat:	N/A ng in Degrees: 1 and 2 ide: Right 33.370941	90 Sightin Beaufort Sea S Long:	g Cue: <u>Body</u> State: <u>2</u> -76.551326
Time: <u>N/A</u> Vertical Angle: <u></u> On/Off Effort: <u></u> Observer: <u>Pf</u> Actual Time and Time: <u>15:19</u> Species: <i>Tursiops tr</i>	on Trac WP#: <u>3</u> Off BN d Positi WP#: uncatus	k N/A Horizor T C on of Sig 45	Lat:	N/A ng in Degrees: <u>1 and 2</u> ide: <u>Right</u> <u>33.370941</u> Numbers (I	90 Sightin Beaufort Sea S Long: Low/High/Best	g Cue: <u>Body</u> State: <u>2</u> -76.551326): <u>2/2/2</u>
Time: <u>N/A</u> Vertical Angle: <u></u> On/Off Effort: <u>Ph</u> Observer: <u>Ph</u> Actual Time and Time: <u>15:19</u> Species: <i>Tursiops tr</i> Features used in	on Trac WP#: <u>3</u> Off BN d Positi WP#: uncatus	k N/A Horizor T C on of Sig 45	Lat:	N/A ng in Degrees: <u>1 and 2</u> ide: <u>Right</u> <u>33.370941</u> Numbers (I	90 Sightin Beaufort Sea S Long: Low/High/Best	g Cue: <u>Body</u> State: <u>2</u> -76.551326): <u>2/2/2</u>
Time: <u>N/A</u> Vertical Angle: <u></u> On/Off Effort: <u></u> Observer: <u>Pf</u> Actual Time and Time: <u>15:19</u> Species: <i>Tursiops tr</i>	on Trac WP#: <u>3</u> Off 3N d Positi WP#: uncatus Species	k N/A Horizor T C on of Sig 45 ID: Shor	Lat:	N/A ng in Degrees: <u>1 and 2</u> ide: <u>Right</u> <u>33.370941</u> Numbers (I robust body, blaze	90 Sightin Beaufort Sea S Long: Low/High/Best	g Cue: <u>Body</u> State: <u>2</u> -76.551326): <u>2/2/2</u> dorsal fin, rounded
Time: N/A Vertical Angle: On/Off Effort: Observer: Pf Actual Time and Time: 15:19 Species: <i>Tursiops tr</i> Features used in dorsal fin	on Trac WP#: <u>3</u> Off 3N d Positi WP#: suncatus Species nages u	k N/A Horizor T C on of Sig 45 ID: Shor	Lat:	N/A ng in Degrees: <u>1 and 2</u> ide: <u>Right</u> <u>33.370941</u> Numbers (I robust body, blaze	90 Sightin Beaufort Sea S Long: Low/High/Best) e ending behind c - 1465, 1472, 147	g Cue: <u>Body</u> State: 2 -76.551326): <u>2/2/2</u> dorsal fin, rounded
Time: <u>N/A</u> Vertical Angle: <u></u> On/Off Effort: <u>Pf</u> Actual Time and Time: <u>15:19</u> Species: <i>Tursiops tr</i> Features used in dorsal fin Representative ir	on Trac WP#: <u>3</u> Off 3N d Positi WP#: Species mages u PBN	k Horizor T C on of Sig 45 ID: Shor Sed for S Frame	Lat:	N/A ng in Degrees: <u>1 and 2</u> ide: <u>Right</u> <u>33.370941</u> Numbers (I robust body, blaze	90 Sightin Beaufort Sea S Long: Low/High/Best e ending behind c - 1465, 1472, 147	g Cue: <u>Body</u> State: 2 -76.551326): <u>2/2/2</u> dorsal fin, rounded
Time: <u>N/A</u> Vertical Angle: <u></u> On/Off Effort: <u>Physical</u> Observer: <u>Physical</u> Actual Time and Time: <u>15:19</u> Species: <i>Tursiops tr</i> Features used in dorsal fin Representative ir Photographer: <u></u>	on Trac WP#: <u>3</u> Off 3N d Positi WP#: Species mages u PBN ace from	k N/A Horizor T C on of Sig 45 ID: Shor sed for S Frame	Lat:	N/A ng in Degrees: <u>1 and 2</u> ide: <u>Right</u> <u>33.370941</u> Numbers (I robust body, blaze 2: <u>1454, 1461</u> <u>1448 - 148</u>	90 Sightin Beaufort Sea S Long: Low/High/Best e ending behind c - 1465, 1472, 147	g Cue: <u>Body</u> State: 2 -76.551326): <u>2/2/2</u> dorsal fin, rounded
Time: N/A Vertical Angle: On/Off Effort: Observer: PH Actual Time and Time: 15:19 Species: <i>Tursiops tr</i> Features used in dorsal fin Representative ir Photographer: Calculated distant	on Trac WP#: <u>3</u> Off 3N d Positi WP#: Species mages u PBN ace from	k N/A Horizor T C on of Sig 45 ID: Shor sed for S Frame Trackli n of Sigl	Lat:	N/A ng in Degrees: <u>1 and 2</u> ide: <u>Right</u> <u>33.370941</u> Numbers (I robust body, blaze 2: <u>1454, 1461</u> <u>1448 - 148</u>	90 Sightin Beaufort Sea S Long: Low/High/Best e ending behind c - 1465, 1472, 147	g Cue: <u>Body</u> State: 2 -76.551326): <u>2/2/2</u> dorsal fin, rounded
Time: N/A Vertical Angle: On/Off Effort: Observer: Pf Actual Time and Time: 15:19 Species: <i>Tursiops tr</i> Features used in dorsal fin Representative ir Photographer: Calculated distant Final Time and	on Trac WP#: <u>3</u> Off 3N d Positi WP#: species nages u PBN cce from Position WP#:	k N/A Horizor T C on of Sig 45 ID: Shor sed for S Frame Trackli n of Sigl N/A	Lat:	N/A ng in Degrees: 1 and 2 ide: Right 33.370941 Numbers (I robust body, blaze 2 1454, 1461 1448 - 148 N/A	90 Sightin Beaufort Sea S Long: Low/High/Best ending behind c - 1465, 1472, 147 Space	g Cue: <u>Body</u> State: <u>2</u> -76.551326): <u>2/2/2</u> dorsal fin, rounded 74, 1477 - 1480 er: <u>1486</u>
Time: N/A Vertical Angle: On/Off Effort: Observer: Pf Actual Time and Time: 15:19 Species: Tursiops tr Features used in dorsal fin Representative ir Photographer: Calculated distant Final Time and Time: N/A	on Trac WP#: <u>3</u> Off 3N d Positi WP#: uncatus Species nages u PBN ace from Position WP#: nce Trav	k N/A Horizor T C on of Sig 45 ID: Shor Sed for S Frame a Trackli n of Sigl N/A veled:	Lat:	N/A ng in Degrees: 1 and 2 ide: Right 33.370941 Numbers (I robust body, blaze 2: 1454, 1461 : 1448 - 148 N/A	90 Sightin Beaufort Sea S Long: Low/High/Best ending behind c - 1465, 1472, 147 Space	g Cue: <u>Body</u> State: <u>2</u> -76.551326): <u>2/2/2</u> dorsal fin, rounded 74, 1477 - 1480 er: <u>1486</u>
Time: N/A Vertical Angle: On/Off Effort: Observer: Pf Actual Time and Time: 15:19 Species: Tursiops tr Features used in dorsal fin Representative ir Photographer: Calculated distant Final Time and Time: N/A Calculated Distant	on Trac WP#: <u>3</u> Off BN d Positi WP#: Species mages u PBN ice from Position WP#: nce Trav	k N/A Horizor T C on of Sig 45 ID: Shor Sed for S Frame a Trackli n of Sigl N/A veled:	Lat:	N/A ng in Degrees: 1 and 2 ide: Right 33.370941 Numbers (I robust body, blaze 2: 1454, 1461 : 1448 - 148 N/A	90 Sightin Beaufort Sea S Long: Low/High/Best ending behind c - 1465, 1472, 147 Space	g Cue: <u>Body</u> State: <u>2</u> -76.551326): <u>2/2/2</u> dorsal fin, rounded 74, 1477 - 1480 er: <u>1486</u>
Time: N/A Vertical Angle: On/Off Effort: Observer: Pf Actual Time and Time: 15:19 Species: <i>Tursiops tr</i> Features used in dorsal fin Representative ir Photographer: Calculated distant Final Time and Time: N/A Calculated Distant Behavior and A	on Trac WP#: <u>3</u> Off BN d Positi WP#: Species mages u PBN ice from Position WP#: nce Trav	k N/A Horizor T C on of Sig 45 ID: Shor Sed for S Frame a Trackli n of Sigl N/A veled:	Lat:	N/A ng in Degrees: 1 and 2 ide: Right 33.370941 Numbers (I robust body, blaze 2: 1454, 1461 : 1448 - 148 N/A	90 Sightin Beaufort Sea S Long: Low/High/Best ending behind c - 1465, 1472, 147 Space	g Cue: <u>Body</u> State: <u>2</u> -76.551326): <u>2/2/2</u> dorsal fin, rounded 74, 1477 - 1480 er: <u>1486</u>

	23 N	lovember 2008 ${ m Sigl}$	nting # 1		
Initial sighting o		•	e		
Time: 09:35	WP#:	6 Lat:	34.255539	Long:	-77.351924
		Horizontal Bearing		90 Sighting	
On/Off Effort:		Trackline:		eaufort Sea Sta	ate: 1
Observer: RJ	M	Observer sid	le: Right		
Actual Time and	d Positio	on of Sighting			
	_	7 Lat:		Long:	
Species:Stenella fro	ontalis		Numbers (Lov	w/High/Best):	25/40/30
Features used in S	Species	ID: Coloration patter	n, blaze on flanks, v	white rostrum tip)
			1502 1504 1	1000 1000 1007	1615 1616
		sed for Species ID:	1593, 1594, 1	1603, 1606, 1607,	
Calculated distan		Frame numbers:	1.6 km	Spacer:	1618
			1.0 KIII	-	
Final Time and		0 0			
Time: 09.43	-	<u>8</u> Lat:	34.245668	Long:	-77.356000
Calculated Distar	nce Trav	veled: 0.5	o km		
Behavior and A	dditiona	al Comments			
· ·		surface activity. Track		fort	
transit from shore to	o track lin	e 10. On effort but no	t in range.		
				No colver we	
				No calves wer	e observed.
	23 N	lovember 2008 Sig	nting # 2		
Initial sighting o		lovember 2008 Sigł	nting # 2		
Initial sighting o	on Tracl	k	C	I ong:	-76 083604
Time: 10:30	on Tracl WP#:	k <u>23</u> Lat:	33.865154	Long:	
Time: <u>10:30</u> Vertical Angle: _	on Tracl WP#:	k 23 Lat: Horizontal Bearing	33.865154 g in Degrees:	Sighting	Cue: Body
Time: <u>10:30</u> Vertical Angle: <u></u> On/Off Effort: <u></u>	on Tracl WP#:	k 23 Lat: Horizontal Bearing Trackline:	33.865154 g in Degrees: 9	· · · · · · · · · · · · · · · · · · ·	Cue: Body
Time:10:30Vertical Angle:On/Off Effort:Observer:PE	On Tracl WP#: 2 On 3N	k <u>23</u> Lat: <u></u> Horizontal Bearing Trackline: <u></u> Observer sic	33.865154 g in Degrees: 9	Sighting	Cue: Body
Time: <u>10:30</u> Vertical Angle: <u>0n/Off Effort:</u> Observer: <u>PE</u> Actual Time and	on Tracl WP#: 2 On 3N d Positic	k <u>23</u> Lat: Horizontal Bearing Trackline: Observer sic	33.865154 g in Degrees: 9 10 B le: Left	Sighting eaufort Sea Sta	Cue: <u>Body</u> ate: 2
Time: <u>10:30</u> Vertical Angle: <u>0</u> On/Off Effort: <u>0</u> Observer: <u>PE</u> Actual Time and Time: <u>10:31</u>	WP#: 2 On BN d Positio WP#:	k <u>23</u> Lat: <u></u> Horizontal Bearing Trackline: <u></u> Observer sic	33.865154 g in Degrees: 9 10 B le: Left 33.8732	0 Sighting eaufort Sea Sta Long:	Cue: <u>Body</u> ate: <u>2</u>
Time: <u>10:30</u> Vertical Angle: <u>0</u> On/Off Effort: <u>0</u> Observer: <u>PE</u> Actual Time and Time: <u>10:31</u> Species: <i>Tursiops tr</i>	WP#: _ On BN d Positic WP#: _ uncatus	k 23 Lat: Horizontal Bearing Trackline: Observer sic on of Sighting 24	33.865154 g in Degrees: 9 10 B le: Left 33.8732 Numbers (Low	Long:	Cue: <u>Body</u> ate: <u>2</u> -76.085829 40/50/45
Time: <u>10:30</u> Vertical Angle: <u>0</u> On/Off Effort: <u>0</u> Observer: <u>PE</u> Actual Time and Time: <u>10:31</u> Species: <i>Tursiops tr</i>	WP#: _ On BN d Positic WP#: _ uncatus	k <u>23</u> Lat: Horizontal Bearing Trackline: Observer sic	33.865154 g in Degrees: 9 10 B le: Left 33.8732 Numbers (Low	Long:	Cue: <u>Body</u> ate: <u>2</u> -76.085829 40/50/45
Time: 10:30 Vertical Angle: _ On/Off Effort: _ Observer:PE Actual Time and Time:10:31 Species: <i>Tursiops tr</i> Features used in S rostrum	WP#: _ On 3N d Positio WP#: _ uncatus Species	k 23 Lat: Horizontal Bearing Trackline: Observer sic on of Sighting 24	33.865154 g in Degrees: 9 10 B le: Left 33.8732 Numbers (Low uncle, distinctive da	Long:	Cue: <u>Body</u> ate: 2 -76.085829 <u>40/50/45</u> ape, short
Time: <u>10:30</u> Vertical Angle: <u></u> On/Off Effort: <u></u> Observer: <u>PE</u> Actual Time and Time: <u>10:31</u> Species: <i>Tursiops tr</i> Features used in S rostrum Representative in	WP#: _ On 3N d Positio WP#: _ uncatus Species	k 23 Lat: Horizontal Bearing Trackline: Observer sid on of Sighting 24 Lat: ID: Light caudal ped	33.865154 g in Degrees: 9 10 B le: Left 33.8732 Numbers (Low uncle, distinctive da	DOSighting eaufort Sea Sta Long: w/High/Best): ark gray dorsal ca	Cue: <u>Body</u> ate: <u>2</u> -76.085829 <u>40/50/45</u> ape, short . 1657, 1658
Time: <u>10:30</u> Vertical Angle: <u></u> On/Off Effort: <u></u> Observer: <u>PE</u> Actual Time and Time: <u>10:31</u> Species: <i>Tursiops tr</i> Features used in S rostrum Representative in	on Tracl WP#: _ 	k 23 Lat: Horizontal Bearing Trackline: Observer side on of Sighting 24 Lat: ID: Light caudal ped seed for Species ID: Frame numbers:	33.865154 g in Degrees: 9 10 B le: Left 33.8732 Numbers (Low uncle, distinctive da	DOSighting eaufort Sea Sta Long:	Cue: <u>Body</u> ate: <u>2</u> -76.085829 <u>40/50/45</u> ape, short . 1657, 1658
Time: <u>10:30</u> Vertical Angle: <u></u> On/Off Effort: <u></u> Observer: <u>PE</u> Actual Time and Time: <u>10:31</u> Species: <i>Tursiops tre</i> Features used in S rostrum Representative in Photographer: <u></u> Calculated distan	on Tracl WP#: 2 On 3N d Position WP#: uncatus Species nages us RJM ce from	k 23 Lat: Horizontal Bearing Trackline: Observer side on of Sighting 24 Lat: ID: Light caudal ped seed for Species ID: Frame numbers: Trackline:	33.865154 g in Degrees: 9 10 B le: Left 33.8732 Numbers (Low uncle, distinctive da 1648, 1650, 1 1638-1658	DOSighting eaufort Sea Sta Long:	Cue: <u>Body</u> ate: <u>2</u> -76.085829 <u>40/50/45</u> ape, short . 1657, 1658
Time: 10:30 Vertical Angle: _ On/Off Effort: _ Observer: PE Actual Time and Time: 10:31 Species: <i>Tursiops tre</i> Features used in S rostrum Representative in Photographer: _ Calculated distan Final Time and	on Tracl WP#: On BN d Position WP#: uncatus Species nages us RJM ce from Position	k 23 Lat: Horizontal Bearing Trackline: Observer side on of Sighting 24 Lat: ID: Light caudal ped sed for Species ID: Frame numbers: Trackline: of Sighting	33.865154 g in Degrees: 9 10 B le: Left 33.8732 Numbers (Low uncle, distinctive da 1648, 1650, 1 1638-1658 0.9 km	DOSighting eaufort Sea Sta Long: w/High/Best): ark gray dorsal ca 1651, 1654, 1656, Spacer:	Cue: <u>Body</u> ate: <u>2</u> -76.085829 <u>40/50/45</u> ape, short 1657, 1658 <u>1659</u>
Time: <u>10:30</u> Vertical Angle: <u></u> On/Off Effort: <u></u> Observer: <u>PE</u> Actual Time and Time: <u>10:31</u> Species: <i>Tursiops tri</i> Features used in S rostrum Representative in Photographer: <u></u> Calculated distan	on Tracl WP#: _ 	k 23 Lat: Horizontal Bearing Trackline: Observer sid on of Sighting 24 Lat: ID: Light caudal ped sed for Species ID: Frame numbers: Trackline: of Sighting 26 Lat:	33.865154 g in Degrees: 9 10 B le: Left 33.8732 Numbers (Low uncle, distinctive da 1648, 1650, 1 1638-1658	DOSighting eaufort Sea Sta Long:	Cue: <u>Body</u> ate: <u>2</u> -76.085829 <u>40/50/45</u> ape, short 1657, 1658 <u>1659</u>
Time: 10:30 Vertical Angle: _ On/Off Effort: _ Observer: PE Actual Time and Time: 10:31 Species: <i>Tursiops tr</i> Features used in S rostrum Representative in Photographer: _ Calculated distan Final Time and T Time: 10:37 Calculated Distan	on Tracl WP#: 2 On BN d Position WP#: uncatus Species nages us RJM ce from Position WP#:	k 23 Lat: Horizontal Bearing Trackline: Observer side on of Sighting 24 Lat: ID: Light caudal ped sed for Species ID: Frame numbers: Trackline: of Sighting 26 Lat: yeled: 0.9	33.865154 g in Degrees: 9 10 B le: Left 33.8732 Numbers (Low uncle, distinctive da 1648, 1650, 1 1638-1658 0.9 km 33.868425	DOSighting eaufort Sea Sta Long: w/High/Best): ark gray dorsal ca 1651, 1654, 1656, Spacer:	Cue: <u>Body</u> ate: <u>2</u> -76.085829 <u>40/50/45</u> ape, short 1657, 1658 <u>1659</u>
Time: 10:30 Vertical Angle: _ On/Off Effort: _ Observer: PE Actual Time and Time: 10:31 Species: <i>Tursiops tre</i> Features used in S rostrum Representative in Photographer: _ Calculated distan Final Time and T Time: 10:37 Calculated Distan Behavior and Action	on Tracl WP#:	k 23 Lat: Horizontal Bearing Trackline: Observer side on of Sighting 24 Lat: ID: Light caudal ped sed for Species ID: Frame numbers: Trackline: of Sighting 26 Lat: veled: 0.9 al Comments	33.865154 g in Degrees: 9 10 B le: Left 33.8732 Numbers (Low uncle, distinctive da 1648, 1650, 1 1638-1658 0.9 km 33.868425	DOSighting eaufort Sea Sta Long: w/High/Best): ark gray dorsal ca 1651, 1654, 1656, Spacer:	Cue: <u>Body</u> ate: <u>2</u> -76.085829 <u>40/50/45</u> ape, short 1657, 1658 <u>1659</u>
Time: 10:30 Vertical Angle: _ On/Off Effort: _ Observer: PE Actual Time and Time: 10:31 Species: <i>Tursiops tre</i> Features used in S rostrum Representative in Photographer: _ Calculated distan Final Time and T Time: 10:37 Calculated Distan Behavior and Action	on Tracl WP#:	k 23 Lat: Horizontal Bearing Trackline: Observer side on of Sighting 24 Lat: ID: Light caudal ped sed for Species ID: Frame numbers: Trackline: of Sighting 26 Lat: yeled: 0.9	33.865154 g in Degrees: 9 10 B le: Left 33.8732 Numbers (Low uncle, distinctive da 1648, 1650, 1 1638-1658 0.9 km 33.868425	DOSighting eaufort Sea Sta Long: w/High/Best): ark gray dorsal ca 1651, 1654, 1656, Spacer:	Cue: <u>Body</u> ate: <u>2</u> -76.085829 <u>40/50/45</u> ape, short 1657, 1658 <u>1659</u>
Time: 10:30 Vertical Angle: _ On/Off Effort: _ Observer: PE Actual Time and Time: 10:31 Species: <i>Tursiops tre</i> Features used in S rostrum Representative in Photographer: _ Calculated distan Final Time and T Time: 10:37 Calculated Distan Behavior and Action	on Tracl WP#:	k 23 Lat: Horizontal Bearing Trackline: Observer side on of Sighting 24 Lat: ID: Light caudal ped sed for Species ID: Frame numbers: Trackline: of Sighting 26 Lat: veled: 0.9 al Comments	33.865154 g in Degrees: 9 10 B le: Left 33.8732 Numbers (Low uncle, distinctive da 1648, 1650, 1 1638-1658 0.9 km 33.868425	DOSighting eaufort Sea Sta Long: w/High/Best): ark gray dorsal ca 1651, 1654, 1656, Spacer:	Cue: <u>Body</u> ate: <u>2</u> -76.085829 <u>40/50/45</u> ape, short 1657, 1658 <u>1659</u>

Sunday, N	lovember 23, 2008	Sighting # 3			
Initial sighting on T	rack	0 0			
Time: <u>10:52</u> WI		33.951376	Long:	-76.327	7504
Vertical Angle: 3		aring in Degrees:	U	ng Cue:	Body
On/Off Effort: On			Beaufort Sea	-	2
Observer: RJM	Observe	er side: Right			
Actual Time and Po	sition of Sighting				
		33.953335	Long:	-76.328	943
Species: Tursiops truncation			Low/High/Best		/15/13
Features used in Spec					10/10
	<u> </u>		•		
Representative image	s used for Species	ID: 1664,	1665, 1671, 1672,	1676, 167	7
Photographer: RJM			86 Spac	er: 1	687
Calculated distance fi	rom Trackline:	0.25 km			
Final Time and Posi	tion of Sighting				
	2#: <u>32</u> Lat:	33 951673	Long:	-76 33()678
Calculated Distance		0.24 km	Long	, 0.000	,0,0
			-		
Behavior and Addit		·:		- f - l - l - k :	
Lots of activity, looks like latter seemed to ignore t				of doiphir	is - the
latter seemed to ignore t	ne ionner. right gro	up - lots of white wat	er.		
			No calves	were obse	rved.
	23 November 2008	Sighting # 4			
Initial sighting on T		5-19-10-11-1			
0 0	2#: 42 Lat:	33.844468	Long:	-76.312	2427
Vertical Angle: 2				ng Cue:	Body
On/Off Effort: On		ne: 8	Beaufort Sea	-	2
Observer: PBN	Observe				
Actual Time and Po					
Time: <u>11:32</u> WI			Long	76 210	077
Species: Tursiops trunca			Long: Low/High/Best	>	
Features used in Spec		```````````````````````````````````````	0	/	/23/21
r catares ased in spec	iles ID. <u>shortrostro</u>	ini, gray, with darker	gray cape, light p	councie	
Representative image	s used for Species	SID:	692 - 1695, 1704,	1706	
Photographer: RJM	Frame numb				710
Calculated distance fi	_	0.26 km	~p***		-
Final Time and Posi					
		N1/A	Long	NL//	N N
	P#: <u>N/A</u> Lat:	N/A N/A	Long:	N/A	4
Calculated Distance					
			_		
	ional Comments				
Lots of activity - "chasing	ional Comments		_		
	ional Comments		_		
	ional Comments		 No calves v	ware obso	ned

23 November 2008 ${ m Sighting}$ #	5
Initial sighting on Track	
Time: 15:50 WP#: 76 Lat: 33.6702	22 Long: -77.00662
Vertical Angle: <u>3</u> Horizontal Bearing in Degr	rees: <u>120</u> Sighting Cue: Splash
On/Off Effort: Trackline:1	Beaufort Sea State: 2
Observer: PBN Observer side: L	eft
Actual Time and Position of Sighting	
Time: 15:52 WP#: 90 Lat: 33.65724	44 Long: -77.008915
Species:Stenella frontalis Numb	ers (Low/High/Best): 20/40/30
Features used in Species ID: Alternating dark and light of	olor patterns, white rostrum tip, blaze
on flanks	1756 1706 1707 1001 1005
Representative images used for Species ID:	1756, 1796, 1797, 1804, 1805
Photographer: RJM Frame numbers: 1720 Calculated distance from Trackline: 1.5 km	6-1617 Spacer: 1618
Final Time and Position of Sighting	
Time: <u>16:08</u> WP#: <u>91</u> Lat: <u>33.6510</u>	22 Long: <u>-77.017208</u>
Calculated Distance Traveled: 1.0 km	
Behavior and Additional Comments	
Fast moving, not showing a lot. In singles and small groups o	f up to five animals. Group spread out over
several hundred meters.	
	No calves were observed.
30 December 2008 ${f Sighting}$ #	1
Initial sighting on Track	
Time: 10:56 WP#: 11 Lat: 34.2270	D2 Long: -77.68047
Vertical Angle: NA Horizontal Bearing in Degr	0
On/Off Effort: Off Trackline: N/A	
Observer: RJM Observer side: L	eft
Actual Time and Position of Sighting	
Time: 10:56 WP#: 12 Lat: 34.2244	82 Long: -77.684875
	ers (Low/High/Best): 2/2/2
Features used in Species ID: Unmistakable; large, black,	rotund whale, lacking a dorsal fin and
with multiple white callosities on head	
	1 - 2513, 2535, 2545, 2721, 2726, 2738
	9-2745 Spacer: N/A
Calculated distance from Trackline: 0.49 km	
Final Time and Position of Sighting	
Time: 11:18 WP#: 19 Lat: 34.2291	41 Long: -77.688053
Calculated Distance Traveled: 0.59	
Behavior and Additional Comments	
Right whale cow/calf pair, female later identified by UNCW a	nd NEAg as Eg # 2223 - "Calvin". The calf

seemed small, spent a lot of time around the head of female. The general direction of travel was south. Midway into sighting small recreational vessel (a "Carolina Skiff") approached whales with 100-150m. Three attempts made from plane to contact vessel via VHF 16, no contact was made. Reported to USCG.

In the state of th		Sighting # 1		
Initial sighting on Trac	k			
Time: <u>9:46</u> WP#:	11 Lat:	33.719172	Long:	-76.410534
Vertical Angle: 2			90 Sightin	g Cue: Body
On/Off Effort: On		e: 6	Beaufort Sea	State: <u>3</u>
Observer: ECW	Observe	r side: Left	_	
Actual Time and Positi	on of Sighting			
Time: 9:49 WP#:	13 Lat:	33.708546	Long:	-76.412508
Species:Tursiops truncatus			Low/High/Best	
Features used in Species				ase at melon,
uniform gray body coloration				•
Representative images us	-		9, 34, 36, 38, 39	
Photographer: RJM	Frame numbe		Space	er: 41
Calculated distance from		1.196 km		
Final Time and Position	0 0			
	<u>14</u> Lat:		Long:	-76.418734
Calculated Distance Trav	/eled:	0.5954 km	L	
Behavior and Addition	al Comments			
Animals were widely spaced	traveling singly o	r in pairs in a southea	ast direction. Ani	mals spent most of
their time just below the surf	ace with some div	ing deeper and occ	asionally swimmin	ng belly to belly.
			No calves w	vere observed
Coturdour Fr	hm.om. 7, 2000 (N: -1.4:		
	ebruary 7, 2009 S	Signting $\#$ 2		
Initial sighting on Trac		22 072022		76 22022
Time:11:29WP#:Vertical Angle:2				-76.23032
On/Off Effort: On	Tracklin	e: 10	90 Sightin Beaufort Sea S	·
Observer: RJM	Observe		Beauton Sea	State: 5
		r side. night		
Actual Time and Positi				
	0 0		_	
Time: 11:30 WP#:	0 0			-76.215818
Time: <u>11:30</u> WP#: Species: <i>Tursiops truncatus</i>	40 Lat:	Numbers (1	Low/High/Best): 20 / 40 / 30
Time: <u>11:30</u> WP#: Species: <i>Tursiops truncatus</i> Features used in Species	40 Lat:	Numbers (1	Low/High/Best): 20 / 40 / 30
Time: <u>11:30</u> WP#: Species: <i>Tursiops truncatus</i> Features used in Species rostrum, shoulder blaze to be	40 Lat: ID: Light caudal ehind dorsal fin.	Numbers (I peduncle, distinctive	Low/High/Best e dark gray dorsal): 20 / 40 / 30 cape, short
Time: <u>11:30</u> WP#: Species: <i>Tursiops truncatus</i> Features used in Species rostrum, shoulder blaze to be Representative images us	40 Lat: ID: Light caudal ehind dorsal fin. sed for Species	Numbers (I peduncle, distinctive ID:	Low/High/Best e dark gray dorsal 54, 61, 64, 79):20 / 40 / 30 cape, short
Time: <u>11:30</u> WP#: Species: <i>Tursiops truncatus</i> Features used in Species rostrum, shoulder blaze to be Representative images us Photographer: <u>RJM</u>	40 Lat: ID: Light caudal ehind dorsal fin. sed for Species Frame numbe	Numbers (I peduncle, distinctive ID: ers:49 to 80	Low/High/Best e dark gray dorsal 54, 61, 64, 79):20 / 40 / 30 cape, short
Time: <u>11:30</u> WP#: Species: <i>Tursiops truncatus</i> Features used in Species rostrum, shoulder blaze to be Representative images us Photographer: <u>RJM</u> Calculated distance from	40 Lat: ID: Light caudal ehind dorsal fin. sed for Species Frame numbe Trackline:	Numbers (I peduncle, distinctive ID:	Low/High/Best e dark gray dorsal 54, 61, 64, 79):20 / 40 / 30 cape, short
Time: <u>11:30</u> WP#: Species: <i>Tursiops truncatus</i> Features used in Species rostrum, shoulder blaze to be Representative images us Photographer: <u>RJM</u> Calculated distance from Final Time and Position	40 Lat: ID: Light caudal ehind dorsal fin. sed for Species Frame numbe Trackline: n of Sighting	Numbers (I peduncle, distinctive ID: ers: 49 to 80 1.337 km	Low/High/Best e dark gray dorsal 54, 61, 64, 79 Space): 20 / 40 / 30 cape, short er: 81
Time: <u>11:30</u> WP#: Species: <i>Tursiops truncatus</i> Features used in Species rostrum, shoulder blaze to be Representative images us Photographer: <u>RJM</u> Calculated distance from Final Time and Position Time: <u>11:32</u> WP#:	40Lat:ID: Light caudalehind dorsal fin.sed for SpeciesFrame numberTrackline:n of Sighting41Lat:	Numbers (I peduncle, distinctive ID: ers: 49 to 80 1.337 km 33.976973	Low/High/Best e dark gray dorsal 54, 61, 64, 79):20 / 40 / 30 cape, short
Time: <u>11:30</u> WP#: Species: <i>Tursiops truncatus</i> Features used in Species rostrum, shoulder blaze to be Representative images us Photographer: <u>RJM</u> Calculated distance from Final Time and Position Time: <u>11:32</u> WP#: Calculated Distance Trav	40 Lat: ID: Light caudal ehind dorsal fin. sed for Species Frame number Trackline: n of Sighting 41 Lat: veled:	Numbers (I peduncle, distinctive ID: ers: 49 to 80 1.337 km	Low/High/Best e dark gray dorsal 54, 61, 64, 79 Space): 20 / 40 / 30 cape, short er: 81
Time: <u>11:30</u> WP#: Species: <i>Tursiops truncatus</i> Features used in Species rostrum, shoulder blaze to be Representative images us Photographer: <u>RJM</u> Calculated distance from Final Time and Position Time: <u>11:32</u> WP#:	40 Lat: ID: Light caudal ehind dorsal fin. sed for Species Frame number Trackline: n of Sighting 41 Lat: veled:	Numbers (I peduncle, distinctive ID: ers: 49 to 80 1.337 km 33.976973	Low/High/Best e dark gray dorsal 54, 61, 64, 79 Space): 20 / 40 / 30 cape, short er: 81
Time: <u>11:30</u> WP#: Species: <i>Tursiops truncatus</i> Features used in Species rostrum, shoulder blaze to be Representative images us Photographer: <u>RJM</u> Calculated distance from Final Time and Position Time: <u>11:32</u> WP#: Calculated Distance Trav Behavior and Addition Animals were traveling south	40 Lat: ID: Light caudal ehind dorsal fin. sed for Species Frame number Trackline: n of Sighting 41 Lat: veled: al Comments	Numbers (I peduncle, distinctive ID: ers: 49 to 80 1.337 km 33.976973 0.6714 km	Low/High/Best e dark gray dorsal 54, 61, 64, 79 Space Long:): 20 / 40 / 30 cape, short er: 81 -76.222186
Time: <u>11:30</u> WP#: Species: <i>Tursiops truncatus</i> Features used in Species rostrum, shoulder blaze to be Representative images us Photographer: <u>RJM</u> Calculated distance from Final Time and Position Time: <u>11:32</u> WP#: Calculated Distance Trav Behavior and Addition	40 Lat: ID: Light caudal ehind dorsal fin. sed for Species Frame number Trackline: n of Sighting 41 Lat: veled: al Comments	Numbers (I peduncle, distinctive ID: ers: 49 to 80 1.337 km 33.976973 0.6714 km	Low/High/Best e dark gray dorsal 54, 61, 64, 79 Space Long:): 20 / 40 / 30 cape, short er: 81 -76.222186
Time: <u>11:30</u> WP#: Species: <i>Tursiops truncatus</i> Features used in Species rostrum, shoulder blaze to be Representative images us Photographer: <u>RJM</u> Calculated distance from Final Time and Position Time: <u>11:32</u> WP#: Calculated Distance Trav Behavior and Addition Animals were traveling south	40 Lat: ID: Light caudal ehind dorsal fin. sed for Species Frame number Trackline: n of Sighting 41 Lat: veled: al Comments	Numbers (I peduncle, distinctive ID: ers: 49 to 80 1.337 km 33.976973 0.6714 km	Low/High/Best a dark gray dorsal 54, 61, 64, 79 54, 61, 64, 79 Space Long: rsed group with s): 20 / 40 / 30 cape, short er: 81 -76.222186

Saturday, February 7, 2009 Sighting $\#$ 3
Initial sighting on Track
Time: 14:15 WP#: 54 Lat: 33.791670 Long: -76.900267
Vertical Angle: 2 Horizontal Bearing in Degrees: 90 Sighting Cue: Body
On/Off Effort: On Trackline: 3 Beaufort Sea State: 3
Observer: RJM Observer side: Right
Actual Time and Position of Sighting
Time: 14:20 WP#: 55 Lat: 33.791982 Long: -76.899026
Species:Stenella frontalisNumbers (Low/High/Best):30 / 50 / 40
Features used in Species ID: Shoulder blaze, white tip to beak and spotting pattern on flanks of body.
Representative images used for Species ID: 211, 215 and 217
Photographer: RJM Frame numbers: 194 to 244 Spacer: 245
Calculated distance from Trackline: 0.1198 km
Final Time and Position of Sighting
Time: 14:27 WP#: 56 Lat: 33.790089 Long: -76.909362
Calculated Distance Traveled: 0.9781 km
Behavior and Additional Comments
Animals were traveling quickly just below the surface occasionally jumping out of the water while
surfacing. Group would disperse and then reform with animals traveling in many directions while
within the group.
Saturday, February 7, 2009 Sighting # 4
Initial sighting on Track
Initial sighting on Track Time: 14:46 WP#: 61 Lat: 33.638620 Long: -76.839465
Initial sighting on TrackTime:14:46WP#:61Lat:33.638620Long:-76.839465Vertical Angle:1Horizontal Bearing in Degrees:90Sighting Cue:Body
Initial sighting on TrackTime:14:46WP#:61Lat:33.638620Long:-76.839465Vertical Angle:1Horizontal Bearing in Degrees:90Sighting Cue:BodyOn/Off Effort:OnTrackline:2Beaufort Sea State:3
Initial sighting on TrackTime:14:46WP#:61Lat:33.638620Long:-76.839465Vertical Angle:1Horizontal Bearing in Degrees:90Sighting Cue:BodyOn/Off Effort:OnTrackline:2Beaufort Sea State:3Observer:ECWObserver side:Left
Initial sighting on Track Time: 14:46 WP#: 61 Lat: 33.638620 Long: -76.839465 Vertical Angle: 1 Horizontal Bearing in Degrees: 90 Sighting Cue: Body On/Off Effort: On Trackline: 2 Beaufort Sea State: 3 Observer: ECW Observer side: Left
Initial sighting on TrackTime:14:46WP#:61Lat:33.638620Long:-76.839465Vertical Angle:1Horizontal Bearing in Degrees:90Sighting Cue:BodyOn/Off Effort:OnTrackline:2Beaufort Sea State:3Observer:ECWObserver side:LeftImage: 14:49WP#:63Lat:33.642891Long:-76.833414
Initial sighting on TrackTime:14:46WP#:61Lat:33.638620Long:-76.839465Vertical Angle:1Horizontal Bearing in Degrees:90Sighting Cue:BodyOn/Off Effort:OnTrackline:2Beaufort Sea State:3Observer:ECWObserver side:LeftActual Time and Position of SightingTime:14:49WP#:63Lat:33.642891Long:-76.833414Species:Stenella frontalisNumbers (Low/High/Best):70 / 100 / 90
Initial sighting on TrackTime:14:46WP#:61Lat:33.638620Long:-76.839465Vertical Angle:1Horizontal Bearing in Degrees:90Sighting Cue:BodyOn/Off Effort:OnTrackline:2Beaufort Sea State:3Observer:ECWObserver side:LeftActual Time and Position of SightingTime:14:49WP#:63Lat:33.642891Long:-76.833414Species:Stenella frontalisNumbers (Low/High/Best):70 / 100 / 90Features used in Species ID:Shoulder blaze, white tipped beak and spotting pattern on flanks
Initial sighting on Track Time: 14:46 WP#: 61 Lat: 33.638620 Long: -76.839465 Vertical Angle: 1 Horizontal Bearing in Degrees: 90 Sighting Cue: Body On/Off Effort: On Trackline: 2 Beaufort Sea State: 3 Observer: ECW Observer side: Left Actual Time and Position of Sighting Time: 14:49 WP#: 63 Lat: 33.642891 Long: -76.833414 Species: Stenella frontalis Numbers (Low/High/Best): 70 / 100 / 90 Features used in Species ID: Shoulder blaze, white tipped beak and spotting pattern on flanks of body.
Initial sighting on TrackTime:14:46WP#:61Lat:33.638620Long:-76.839465Vertical Angle:1Horizontal Bearing in Degrees:90Sighting Cue:BodyOn/Off Effort:OnTrackline:2Beaufort Sea State:3Observer:ECWObserver side:LeftActual Time and Position of SightingTime:14:49WP#:63Lat:33.642891Long:-76.833414Species:Stenella frontalisNumbers (Low/High/Best):70 / 100 / 90Features used in Species ID:Shoulder blaze, white tipped beak and spotting pattern on flanksof body.Representative images used for Species ID:253, 254, 258, 277, 278, 281, 285, 290, 292, 297
Initial sighting on TrackTime:14:46WP#:61Lat:33.638620Long:-76.839465Vertical Angle:1Horizontal Bearing in Degrees:90Sighting Cue:BodyOn/Off Effort:OnTrackline:2Beaufort Sea State:3Observer:ECWObserver side:LeftActual Time and Position of SightingTime:14:49WP#:63Lat:33.642891Long:-76.833414Species:Stenella frontalisNumbers (Low/High/Best):70 / 100 / 90Features used in Species ID:Shoulder blaze, white tipped beak and spotting pattern on flanksof body.Representative images used for Species ID:253, 254, 258, 277, 278, 281, 285, 290, 292, 297Photographer:RJMFrame numbers:246 to 305Spacer:306
Initial sighting on TrackTime:14:46WP#:61Lat:33.638620Long:-76.839465Vertical Angle:1Horizontal Bearing in Degrees:90Sighting Cue:BodyOn/Off Effort:OnTrackline:2Beaufort Sea State:3Observer:ECWObserver side:LeftActual Time and Position of SightingTime:14:49WP#:63Lat:33.642891Long:-76.833414Species:Stenella frontalisNumbers (Low/High/Best):70 / 100 / 90Features used in Species ID:Shoulder blaze, white tipped beak and spotting pattern on flanksof body.Representative images used for Species ID:253, 254, 258, 277, 278, 281, 285, 290, 292, 297Photographer:RJMFrame numbers:246 to 305Spacer:306Calculated distance from Trackline:0.7344 km
Initial sighting on Track Time: 14:46 WP#: 61 Lat: 33.638620 Long: -76.839465 Vertical Angle: 1 Horizontal Bearing in Degrees: 90 Sighting Cue: Body On/Off Effort: On Trackline: 2 Beaufort Sea State: 3 Observer: ECW Observer side: Left Actual Time and Position of Sighting Time: 14:49 WP#: 63 Lat: 33.642891 Long: -76.833414 Species: Stenella frontalis Numbers (Low/High/Best): 70 / 100 / 90 Features used in Species ID: Shoulder blaze, white tipped beak and spotting pattern on flanks of body. Representative images used for Species ID: 253, 254, 258, 277, 278, 281, 285, 290, 292, 297 Photographer: RJM Frame numbers: 246 to 305 Spacer: 306 Calculated distance from Trackline: 0.7344 km Image: 144 km Image: 144 km
Initial sighting on TrackTime:14:46WP#:61Lat:33.638620Long:-76.839465Vertical Angle:1Horizontal Bearing in Degrees:90Sighting Cue:BodyOn/Off Effort:OnTrackline:2Beaufort Sea State:3Observer:ECWObserver side:LeftActual Time and Position of SightingTime:14:49WP#:63Lat:33.642891Long:-76.833414Species:Stenella frontalisNumbers (Low/High/Best):70 / 100 / 90Features used in Species ID:Shoulder blaze, white tipped beak and spotting pattern on flanksof body.Representative images used for Species ID:253, 254, 258, 277, 278, 281, 285, 290, 292, 297Photographer:RJMFrame numbers:246 to 305Spacer:306Calculated distance from Trackline:0.7344 km
Initial sighting on TrackTime:14:46WP#:61Lat:33.638620Long:-76.839465Vertical Angle:1Horizontal Bearing in Degrees:90Sighting Cue:BodyOn/Off Effort:OnTrackline:2Beaufort Sea State:3Observer:ECWObserver side:LeftActual Time and Position of SightingTime:14:49WP#:63Lat:33.642891Long:-76.833414Species:Stenella frontalisNumbers (Low/High/Best):70/100/90Features used in Species ID:Shoulder blaze, white tipped beak and spotting pattern on flanksof body.Representative images used for Species ID:253, 254, 258, 277, 278, 281, 285, 290, 292, 297Photographer:RJMFrame numbers:246 to 305Spacer:306Calculated distance from Trackline:0.7344 kmFinal Time and Position of SightingTime:14:57WP#:64Lat:33.654001Long:-76.823448Calculated Distance Traveled:1.542 km
Initial sighting on TrackTime:14:46WP#:61Lat:33.638620Long:-76.839465Vertical Angle:1Horizontal Bearing in Degrees:90Sighting Cue:BodyOn/Off Effort:OnTrackline:2Beaufort Sea State:3Observer:ECWObserver side:LeftActual Time and Position of SightingTime:14:49WP#:63Lat:33.642891Long:-76.833414Species:Stenella frontalisNumbers (Low/High/Best):70 / 100 / 90Features used in Species ID:Shoulder blaze, white tipped beak and spotting pattern on flanksof body.Representative images used for Species ID:253, 254, 258, 277, 278, 281, 285, 290, 292, 297Photographer:RJMFrame numbers:246 to 305Spacer:306Calculated distance from Trackline:0.7344 kmFinal Time and Position of SightingTime:14:57WP#:64Lat:33.654001Long:-76.823448Calculated Distance Traveled:1.542 kmBehavior and Additional Comments
Initial sighting on TrackTime:14:46WP#:61Lat:33.638620Long:-76.839465Vertical Angle:1Horizontal Bearing in Degrees:90Sighting Cue:BodyOn/Off Effort:OnTrackline:2Beaufort Sea State:3Observer:ECWObserver side:LeftActual Time and Position of SightingTime:14:49WP#:63Lat:33.642891Long:-76.833414Species:Stenella frontalisNumbers (Low/High/Best):70/100/90Features used in Species ID:Shoulder blaze, white tipped beak and spotting pattern on flanksof body.Representative images used for Species ID:253, 254, 258, 277, 278, 281, 285, 290, 292, 297Photographer:RJMFrame numbers:246 to 305Spacer:306Calculated distance from Trackline:0.7344 kmFinal Time and Position of SightingTime:14:57WP#:64Lat:33.654001Long:-76.823448Calculated Distance Traveled:1.542 km

Tuesday, F	February 17, 2009 ${ m Si}_{ m c}$	ghting # 1		
Initial sighting on Tr	ack			
Time: 14:39 WP4	#: <u>36</u> Lat:	34.08356	Long:	-76.496163
Vertical Angle: 2	_ Horizontal Beari	ing in Degrees:	90 Sighting	g Cue: Body
On/Off Effort: On	Trackline:	9	Beaufort Sea S	state: <u>3</u>
Observer: RJM	Observer s	side: Left		
Actual Time and Pos	ition of Sighting			
Time: 14:42 WP	#: <u>38</u> Lat:	34.08632	Long:	-76.500645
Species:Stenella frontalis		Numbers (1	Low/High/Best)	28/35/30
Features used in Speci		ht and dark dorsal	areas, white rostru	um tip, and
spotted appearance on sig				
Representative images			4220, 4223, 4226, 4	
Photographer: PBN			Space	r: 4256
Calculated distance fro	om Trackline:	0.5 km		
Final Time and Posit				
Time: <u>14:48</u> WP7	#: <u>39</u> Lat:	34.09173	Long:	-76.496073
Calculated Distance Tr	raveled:	0.7 km		
Behavior and Addition	onal Comments			
Animals traveling away fro	om track line in a tight	bunch close to the	e surface. A slow ra	ate of travel in a
variety of directions was o	bserved (milling)			
			No calves w	vere observed
Wednesda Initial sighting on Tr	ay, March 4, 2009 ${ m Si}$	ghting # 1		
Time: 10:45 WP	#: 21 Lat:	33.763459	Long:	-76.184182
Vertical Angle: <u>3</u>			90 Sighting	g Cue: Body
On/Off Effort: On			Beaufort Sea S	State: 4
Observer: RJM	Observer s	side: Right		
Actual Time and Pos	ition of Sighting			
Time: NA WP	#: NA Lat:	NA	Long:	NA
Species:Unidentified Delp	phinid	Numbers (1	Low/High/Best)	3/3/3
Features used in Speci	es ID:			
	10 0 1 77	-		
Representative images	-		NA	
Photographer: NA	Frame numbers		Space	r: NA
Calculated distance fro		NA		
Final Time and Posit				
	#: <u>NA</u> Lat:	NA	Long:	NA
Calculated Distance Tr	raveled:	NA		
Behavior and Addition	onal Comments			
A group of three dolphins	with no seen after the	initial sighting cu	e.	
	with no seen after the	initial signang ea		
				vere observed

Wednesday, March 4, 2009 Sighting $\# 2$
Initial sighting on Track
Time: 14:12 WP#: 36 Lat: 33.768266 Long: -76.737506
Vertical Angle: <u>3</u> Horizontal Bearing in Degrees: <u>110</u> Sighting Cue: <u>Body</u>
On/Off Effort: On Trackline: 4 Beaufort Sea State: 3
Observer: PBN Observer side: Left
Actual Time and Position of Sighting
Time: 14:16 WP#: 37 Lat: 33.770836 Long: -76.734183
Species: Stenella frontalis Numbers (Low/High/Best): 15/16/15
Features used in Species ID: Overall color pattern of alternating light and dark areas with a white ip to rostrum and a light shoulder blaze
Representative images used for Species ID: 4887, 4891, 4904, 4905, 4915, 4919
Photographer: RJM Frame numbers: 4883 to 4935 Spacer: 4936
Calculated distance from Trackline: 0.4195 km
Final Time and Position of Sighting
Time: 14:22 WP#: 38 Lat: 33.761217 Long: -76.722312
Calculated Distance Traveled: 1.532 km
Behavior and Additional Comments
Animals look small during initial sighting sequence. Animals formed a "disorganized" group with
nultiple changes in direction and where loosely associated. Overall coloration pattern suggested
Stenella frontalis
No calves were observed
Wednesday, March 4, 2009 Sighting # 3 Initial sighting on Track
Time: 15:09 WP#: 52 Lat: 33.669594 Long: -76.885527
Vertical Angle: 3 Horizontal Bearing in Degrees: 90 Sighting Cue: Body
On/Off Effort: On Trackline: 2 Beaufort Sea State: 2
Observer: PBN Observer side: Left
Actual Time and Position of Sighting
Fime: 15:10 WP#: 53 Lat: 33.672379 Long: -76.886136
Species:Stenella frontalis Numbers (Low/High/Best): 90 / 110 / 100
Features used in Species ID: Light blaze on flank, alternating light and dark areas starting with
white tip of rostrum
Representative images used for Species ID: 4961, 4965, 4973-4974, 4980, 5012
Photographer: RJM Frame numbers: 4937 to 5018 Spacer: 5019
Calculated distance from Trackline: 0.3148 km
Final Time and Position of Sighting
Time: NA WP#: NA Lat: None taken Long: None taken
NA WP#: NA Lat: None taken Long: None taken Calculated Distance Traveled: NA
Calculated Distance Traveled: NA
Calculated Distance Traveled: NA Behavior and Additional Comments arge group, split into two groups. Apparent social interactions. Loose, "disorganized" group. Fast movements, low leaping surfacings, belly to belly swimming. Group created lots of splashes and
Calculated Distance Traveled: NA Behavior and Additional Comments Large group, split into two groups. Apparent social interactions. Loose, "disorganized" group.

Thursda	y, March 5, 2009 ${ m Si}$	ghting # 1		
Initial sighting on Tra				
Time: <u>9:19</u> WP#	: <u>5</u> Lat:	34.11273	Long:	-76.410002
Vertical Angle: 3	Horizontal Beari	ing in Degrees:	90 Sightin	ng Cue: Splash
On/Off Effort: On	Trackline:	10	Beaufort Sea	State: 1
Observer: RJM	Observer s	side: Left		
Actual Time and Posi	tion of Sighting			
	: 6 Lat:	34.11399	Long:	-76.41024
Species: Tursiops truncatus			Low/High/Best	
Features used in Specie	s ID: Uniform gray c	oloration, blunt ro	strum and robust	dorsal fin.
•				
Representative images	used for Species II	D:	5027, 5043, 505	55
Photographer: PBN	Frame numbers		061 Space	er: 5062
Calculated distance from	m Trackline:	0.1418 km		
Final Time and Positi	on of Sighting			
Time: <u>9:34</u> WP#	: <u>7</u> Lat:	34.11437	Long:	-76.39691
Calculated Distance Tr	aveled: 1	.228 km		
Behavior and Additio	nal Comments			
Original sighting of 3 anima	als were seen splashir	ng at the surface a	nd traveling at a s	low rate of speed.
During sighting a fourth do				
spaced from one another.	Animals performed fa	ster surfacing and	increased rate of	speed. Group form
4 and traveled deep to the	surface.		Calves observe	d: Yes img 5035
Thursda	y, March 5, 2009 ${ m Si}$	ghting # 2		
Initial sighting on Tra	ick			
Time: 10:09 WP#	: 19 Lat:	34.09635	Long:	-76.515234
Vertical Angle: 3	Horizontal Bear	ing in Degrees:	90 Sightin	ng Cue: Body
On/Off Effort:On	Trackline:	9	Beaufort Sea	State: 1
Observer: RJM	_ Observer s	side: Left		
Actual Time and Posi	tion of Sighting			
Time: 10:09 WP#	: 20 Lat:	34.09381	Long:	-76.519452
Species:Stenella frontalis			Low/High/Best): 10 / 20 / 20
Features used in Specie	s ID: Distinguishing	light tip to rostrur	m followed by dar	k, light alternating
pattern along dorsal body.	Small flukes and thin	peduncles. Shou	lder blaze termina	ates at level of d fin.
Representative images	-		4, 5085, 5092, 509	94, 5111
Photographer: PBN	Frame numbers		36 Space	er: 5137
Calculated distance from	m Trackline:	0.4802 km		
Final Time and Positi	on of Sighting			
Time: 10:14 WP#	: 21 Lat:	34.09541	Long:	-76.525093
Calculated Distance Tr	aveled: 0.	5491 km		
Behavior and Additio	nal Comments			
First group of ten that was		s spread out in a lo	ong line traveling i	in a follow the
leader fashion. A second g				

milling close to the surface with frequent surfacing. Animals were seen to be interaction with one

another with some animals traveling in close pairs and some belly to belly swimming. No calves seen.

Thursday, March 5, 2009 Sighting $\#$ 3	
Initial sighting on Track	
Time: 10:24 WP#: 28 Lat: 34.12206 Long: -76.68	30634
Vertical Angle: <u>3</u> Horizontal Bearing in Degrees: <u>90</u> Sighting Cue:	Body
On/Off Effort: On Trackline: 8 Beaufort Sea State:	1
Observer: RJM Observer side: Left	
Actual Time and Position of Sighting	
Time: 10:26 WP#: 29 Lat: 34.12227 Long: -76.65	7842
	/ 25 / 25
Features used in Species ID: Alternating light, dark coloration along dorsal surface with	white at
tip of rostrum. Thin caudal peduncle before a narrow smaller fluke.	
Representative images used for Species ID:5149, 5151, 5165, 5176	
	5204
Calculated distance from Trackline: 0.2051 km	
Final Time and Position of Sighting	
Time: 10:29 WP#: 30 Lat: 34.12716 Long: -76.68	34693
Calculated Distance Traveled: 0.7931 km	
Behavior and Additional Comments	
A line of about 20 animals was sighted heading south across our trackline. Group was evenly	
and traveling slow and close to the surface where they would surface frequently. Animals sh	owed
little change in behavior during the sighting.	
No calves sighted	d
Thursday March 5, 2000 Sighting # 1	
Thursday, March 5, 2009 Sighting # 4	
Initial sighting on Track	73132
Initial sighting on Track Time: 10:33 WP#: 32 Lat: 34.04629 Long: -76.57	
Initial sighting on TrackTime:10:33WP#:32Lat:34.04629Long:-76.57Vertical Angle:3Horizontal Bearing in Degrees:120Sighting Cue:	Body
Initial sighting on Track Time: 10:33 WP#: 32 Lat: 34.04629 Long: -76.57 Vertical Angle: 3 Horizontal Bearing in Degrees: 120 Sighting Cue: On/Off Effort: On Trackline: 8 Beaufort Sea State:	
Initial sighting on TrackTime:10:33WP#:32Lat:34.04629Long:-76.57Vertical Angle:3Horizontal Bearing in Degrees:120Sighting Cue:On/Off Effort:OnTrackline:8Beaufort Sea State:Observer:PBNObserver side:Right	Body
Initial sighting on Track Time: 10:33 WP#: 32 Lat: 34.04629 Long: -76.57 Vertical Angle: 3 Horizontal Bearing in Degrees: 120 Sighting Cue: On/Off Effort: On Trackline: 8 Beaufort Sea State:	Body 1
Initial sighting on TrackTime:10:33WP#:32Lat:34.04629Long:-76.57Vertical Angle:3Horizontal Bearing in Degrees:120Sighting Cue:On/Off Effort:OnTrackline:8Beaufort Sea State:Observer:PBNObserver side:RightActual Time and Position of SightingTime:10:37WP#:33Lat:34.04613Long:	Body 1 8513
Initial sighting on Track Time: 10:33 WP#: 32 Lat: 34.04629 Long: -76.57 Vertical Angle: 3 Horizontal Bearing in Degrees: 120 Sighting Cue: On/Off Effort: On Trackline: 8 Beaufort Sea State:	Body 1 8513 2 / 2 / 2
Initial sighting on Track Time: 10:33 WP#: 32 Lat: 34.04629 Long: -76.57 Vertical Angle: 3 Horizontal Bearing in Degrees: 120 Sighting Cue: On/Off Effort: On Trackline: 8 Beaufort Sea State:	Body 1 8513 2 / 2 / 2
Initial sighting on Track Time: 10:33 WP#: 32 Lat: 34.04629 Long: -76.57 Vertical Angle: 3 Horizontal Bearing in Degrees: 120 Sighting Cue: On/Off Effort: On Trackline: 8 Beaufort Sea State:	Body 1 8513 2 / 2 / 2
Initial sighting on Track Time: 10:33 WP#: 32 Lat: 34.04629 Long: -76.57 Vertical Angle: 3 Horizontal Bearing in Degrees: 120 Sighting Cue: On/Off Effort: On Trackline: 8 Beaufort Sea State:	Body 1 8513 2 / 2 / 2
Initial sighting on Track Time: 10:33 WP#: 32 Lat: 34.04629 Long: -76.57 Vertical Angle: 3 Horizontal Bearing in Degrees: 120 Sighting Cue: On/Off Effort: On Trackline: 8 Beaufort Sea State:	Body 1 8513 2 / 2 / 2 Dorsal
Initial sighting on TrackTime:10:33WP#:32Lat:34.04629Long:-76.57Vertical Angle:3Horizontal Bearing in Degrees:120Sighting Cue:On/Off Effort:OnTrackline:8Beaufort Sea State:	Body 1 8513 2 / 2 / 2 Dorsal
Initial sighting on Track Time: 10:33 WP#: 32 Lat: 34.04629 Long: -76.57 Vertical Angle: 3 Horizontal Bearing in Degrees: 120 Sighting Cue: On/Off Effort: On Trackline: 8 Beaufort Sea State: 0 Observer: PBN Observer side: Right Right 10:37 VP#: 33 Lat: 34.04613 Long: -76.57 Species: Time and Position of Sighting Time: 10:37 WP#: 33 Lat: 34.04613 Long: -76.57 Species: Tursiops truncatus Numbers (Low/High/Best): 2 2 Features used in Species ID: Animals with bigger fluke and peduncles than Stenella sp. 2 fin was more forward on the body as well. Representative images used for Species ID: 5208, 5211, 5234, 5235 5205 to 5236 Spacer: 2 Photographer: PBN Frame numbers: 5205 to 5236 Spacer: 2 Calculated distance from Trackline: 1.106 km 1.106 km 3 3 3 3	Body 1 8513 2 / 2 / 2 Dorsal 5237
Initial sighting on TrackTime:10:33WP#:32Lat:34.04629Long:-76.57Vertical Angle:3Horizontal Bearing in Degrees:120Sighting Cue:On/Off Effort:OnTrackline:8Beaufort Sea State:	Body 1 8513 2 / 2 / 2 Dorsal 5237
Initial sighting on TrackTime:10:33WP#:32Lat:34.04629Long:-76.57Vertical Angle:3Horizontal Bearing in Degrees:120Sighting Cue:On/Off Effort:OnTrackline:8Beaufort Sea State:	Body 1 8513 2 / 2 / 2 Dorsal 5237
Initial sighting on TrackTime:10:33WP#:32Lat:34.04629Long:-76.57Vertical Angle:3Horizontal Bearing in Degrees:120Sighting Cue:On/Off Effort:OnTrackline:8Beaufort Sea State:	Body 1 8513 2 / 2 / 2 Dorsal 5237
Initial sighting on TrackTime:10:33WP#:32Lat:34.04629Long:-76.57Vertical Angle:3Horizontal Bearing in Degrees:120Sighting Cue:On/Off Effort:OnTrackline:8Beaufort Sea State:	Body 1 8513 2 / 2 / 2 Dorsal 5237
Initial sighting on TrackTime:10:33WP#:32Lat:34.04629Long:-76.57Vertical Angle:3Horizontal Bearing in Degrees:120Sighting Cue:On/Off Effort:OnTrackline:8Beaufort Sea State:	Body 1 8513 2 / 2 / 2 Dorsal 5237

Thursday, March 5, 2009 Sighting $\#$ 5	
Initial sighting on Track	
Time: 10:43 WP#: 37 Lat: 33.99067 Long: -76.5114	
C C	lody
On/Off Effort: On Trackline: 8 Beaufort Sea State:	1
Observer: PBN Observer side: Right	
Actual Time and Position of Sighting	
Time: 10:44 WP#: 38 Lat: 33.99223 Long: -76.52065	,
Species: Stenella frontalis Numbers (Low/High/Best): 8/8/	
Features used in Species ID: <u>Alternating light and dark pattern along dorsal surface of animabody</u> . White tip to rostrum, shoulder blaze terminates behind d fin. Clear presence of spotting p	
Representative images used for Species ID:5247, 5276-5279, 5281, 5283, 5302, 5304Photographer:PBNFrame numbers:5238 to 5305Spacer:5304	
Calculated distance from Trackline: 0.8703 km	0
Final Time and Position of SightingTime:10:50WP#:39Lat:33.99098Long:-76.51707	1
Time: 10:50 WP#: 39 Lat: 33.99098 Long: -76.51707 Calculated Distance Traveled: 0.3632 km 0.3632 km -76.51707	
Behavior and Additional Comments	
A total of 8 animals seen separated into two groups each traveling fast and causing large splashe	swhen
surfacing. Second group was more widely spaced than first. As the sighting continued each group	
began a more leisurely rate of travel with increased time near the surface.	up
No calves observed	
Thursday, March 5, 2009 Sighting # 6 Initial sighting on Track	
Time: 11:14 WP#: 46 Lat: 33.67231 Long: -76.21417	3
	Body
	2
Observer: RJM Observer side: Left	
Actual Time and Position of Sighting	
Time: 11:23 WP#: 47 Lat: 33.69118 Long: -76.21148	3
Species: <i>Tursiops truncatus</i> Numbers (Low/High/Best): 5 / 5 /	15
Features used in Species ID: Animals had robust thoracic region and a a shorter rostrum and	k
crease at junction with melon. High dark dorsal cape. Large set of flukes.	
Representative images used for Species ID:5382, 5401, 5428, 5430, 5431, 5432, 544	
Photographer: PBN Frame numbers: 5307 to 5472 Spacer: 547	5
Calculated distance from Trackline: 2.113 km	
Final Time and Position of Sighting	
Time: 11:24 WP#: 48 Lat: 33.6744 Long: -76.22378	3
Time: 11:24 WP#: 48 Lat: 33.6744 Long: -76.22378 Calculated Distance Traveled: 2.1 km 2.1 km -76.22378	3
0	3
Calculated Distance Traveled: 2.1 km	3
Calculated Distance Traveled: 2.1 km Behavior and Additional Comments Initial sighting of 2 animals traveling at moderate speed just below the surface with quick surfaci An additional 3 animals joined the original group after which the animals spent an increase amounts	3 3 ngs.
Calculated Distance Traveled: 2.1 km Behavior and Additional Comments Initial sighting of 2 animals traveling at moderate speed just below the surface with quick surfaci	3 3 ngs. unt of

Thursday, March 5, 2009 Sighting $\#$ 7	
Initial sighting on Track	
Time: 11:58 WP#: 66 Lat: 33.89674 Long: -76.64649	94
	Body
On/Off Effort: On Trackline: 6 Beaufort Sea State:	2
Observer: PBN Observer side: Right	
Actual Time and Position of Sighting	
Time: 11:59 WP#: 67 Lat: 33.89721 Long: -76.6539	8
Species: Stenella frontalis Numbers (Low/High/Best): 20/24	
Features used in Species ID: Animal with alternating light and dark color patterning along	dorsal
surface. White tips to the rostrum, narrow peduncle and medium sized flukes.	
Representative images used for Species ID: 5479, 5488, 5546	
Photographer: PBN Frame numbers: 5474 to 5568 Spacer: 556	59
Calculated distance from Trackline: 0.6929 km	
Final Time and Position of Sighting	
Time: 12:06 WP#: 68 Lat: 33.89888 Long: -76.6475	8
Calculated Distance Traveled: 0.6192 km	
Behavior and Additional Comments	
About 20 animals seen traveling slowly at the surface. Group condensed after circling began and	d then
split into 3 groups (6, 12, 4) which all continued to travel just below the surface. Largest group s	pent
increased time deep below the surface making them difficult to relocate - this may have been a	
avoidance behavior. No calves were observe	d
Thursday, March 5, 2009 Sighting # 8 Initial sighting on Track	
Time: 12:37 WP#: 79 Lat: 33.89318 Long: -76.7632	12
	Body
On/Off Effort: On Trackline: 6 Beaufort Sea State:	2
Observer: PBN Observer side: Right	
Actual Time and Position of Sighting	
Time: 12:38 WP#: 80 Lat: 33.90157 Long: -76.76402	22
Species: Stenella frontalis Numbers (Low/High/Best): 35 / 35	
Features used in Species ID: Animals with white tips to rostrum, alternating light and dark	
along body, and should blaze that terminates behind the dorsal fin.	battern
Representative images used for Species ID: 5590, 5592, 5599, 5600	battern
Photographer: PBN Frame numbers: 5576 to 5647 Spacer: 564	Dattern
Calculated distance from Trackline: 0.9359 km	
Final Time and Position of Sighting	
Time: 12:54 WP#: 81 Lat: 33.87423 Long: -76.7590	18
	18
Time: 12:54 WP#: 81 Lat: 33.87423 Long: -76.7590	18
Time: 12:54 WP#: 81 Lat: 33.87423 Long: -76.7590 Calculated Distance Traveled: 3.0 km 3.0 km Behavior and Additional Comments	18 3
Time: 12:54 WP#: 81 Lat: 33.87423 Long: -76.7590 Calculated Distance Traveled: 3.0 km 3.0 km Behavior and Additional Comments Large group of dolphins ~35 fanned out over a large area. Animals showed lots of milling activity	18 3 ty seen
Time: 12:54 WP#: 81 Lat: 33.87423 Long: -76.7590 Calculated Distance Traveled: 3.0 km 3.0 km Behavior and Additional Comments	18 3 ty seen

Thursday, March 5, 2009 ${ m Sighting}$ # 9	
Initial sighting on Track	
Time: 16:28 WP#: 116 Lat: 33.69154	Long:
Vertical Angle: <u>3</u> Horizontal Bearing in Degrees:	90 Sighting Cue: Body
On/Off Effort: On Trackline: 1	Beaufort Sea State: 1
Observer: PBN Observer side: Right	
Actual Time and Position of Sighting	
Time: 16:29 WP#: 117 Lat: 33.69901	Long: -77.030164
Species: Stenella frontalis Numbers (Low/High/Best): <u>30/30/30</u>
Features used in Species ID: Animals had shoulder blaze that	terminated behind the dorsal fin
and had spotting on both sides. Lots of tactile interactions within	group: rolling over, belly showing, ect.
	5655, 5657, 5693, 5722
Photographer: PBN Frame numbers: 5649 to 57	737 Spacer: 5738
Calculated distance from Trackline: 0.9073 km	
Final Time and Position of Sighting	
Time: 16:31 WP#: 118 Lat: 33.69822	Long:
Calculated Distance Traveled: 0.2 km	
Behavior and Additional Comments	
Multiple small groups of dolphins were seen scattered over 100-20	00m area. All animals milling at the
surface with lots of belly to belly swimming observed. A single sha	-
dolphins but no apparent interactions were observed.	
	No calves were observed
Friday, April 24, 2009 Sighting # 1 Initial sighting on Track	
Initial sighting on TrackTime:9:48WP#:9Lat:34.158381	Long:76.462273
Initial sighting on TrackTime:9:48WP#:9Lat:34.158381Vertical Angle:3Horizontal Bearing in Degrees:	0
Initial sighting on TrackTime:9:48WP#:9Lat:34.158381Vertical Angle:3Horizontal Bearing in Degrees:	0
Initial sighting on TrackTime:9:48WP#:9Lat:34.158381Vertical Angle:3Horizontal Bearing in Degrees:On/Off Effort:OnTrackline:10	90 Sighting Cue: Splash
Initial sighting on TrackTime:9:48WP#:9Lat:34.158381Vertical Angle:3Horizontal Bearing in Degrees:On/Off Effort:OnTrackline:10Observer:RJMObserver side:Right	90 Sighting Cue: Splash
Initial sighting on TrackTime:9:48WP#:9Lat:34.158381Vertical Angle:3Horizontal Bearing in Degrees:On/Off Effort:OnTrackline:10Observer:RJMObserver side:RightActual Time and Position of Sighting	90 Sighting Cue: Splash Beaufort Sea State: 1
Initial sighting on TrackTime:9:48WP#:9Lat:34.158381Vertical Angle:3Horizontal Bearing in Degrees:On/Off Effort:OnTrackline:10Observer:RJMObserver side:RightActual Time and Position of SightingTime:9:48WP#:10Lat:34.151427	90 Sighting Cue: Splash Beaufort Sea State: 1
Initial sighting on TrackTime:9:48WP#:9Lat:34.158381Vertical Angle:3Horizontal Bearing in Degrees:On/Off Effort:OnTrackline:10Observer:RJMObserver side:RightActual Time and Position of SightingTime:9:48WP#:10Lat:34.151427	90 Sighting Cue: Splash Beaufort Sea State: 1 Long: -76.468262 Low/High/Best): 50 / 60 / 55
Initial sighting on TrackTime:9:48WP#:9Lat:34.158381Vertical Angle:3Horizontal Bearing in Degrees:On/Off Effort:OnTrackline:10Observer:RJMObserver side:RightActual Time and Position of SightingTime:9:48WP#:10Lat:34.151427Species:Stenella frontalisNumbers (90 Sighting Cue: Splash Beaufort Sea State: 1 Long: -76.468262 Low/High/Best): 50 / 60 / 55
Initial sighting on Track Time: 9:48 WP#: 9 Lat: 34.158381 Vertical Angle: 3 Horizontal Bearing in Degrees: On/Off Effort: On Trackline: 10 Observer: RJM Observer side: Right Actual Time and Position of Sighting Time: 9:48 WP#: 10 Lat: 34.151427 Species: Stenella frontalis Numbers (Features used in Species ID: White rostrum tip, light flank bla Representative images used for Species ID: 57	90 Sighting Cue: Splash Beaufort Sea State: 1 Long: -76.468262 Low/High/Best): 50 / 60 / 55
Initial sighting on Track Time: 9:48 WP#: 9 Lat: 34.158381 Vertical Angle: 3 Horizontal Bearing in Degrees: On/Off Effort: On Trackline: 10 Observer: RJM Observer side: Right Actual Time and Position of Sighting Time: 9:48 WP#: 10 Lat: 34.151427 Species: Stenella frontalis Numbers (Features used in Species ID: White rostrum tip, light flank bla Mepresentative images used for Species ID: 57 Photographer: RJM Frame numbers: 5780 to 58	90 Sighting Cue: Splash Beaufort Sea State: 1 Long: -76.468262 Low/High/Best): 50 / 60 / 55 ze and obvious spotting pattern.
Initial sighting on Track Time: 9:48 WP#: 9 Lat: 34.158381 Vertical Angle: 3 Horizontal Bearing in Degrees: On/Off Effort: On Trackline: 10 Observer: RJM Observer side: Right Actual Time and Position of Sighting Time: 9:48 WP#: 10 Lat: 34.151427 Species: Stenella frontalis Numbers (Features used in Species ID: White rostrum tip, light flank bla Representative images used for Species ID: 57	90 Sighting Cue: Splash Beaufort Sea State: 1 Long: -76.468262 Low/High/Best): 50 / 60 / 55 ze and obvious spotting pattern.
Initial sighting on Track Time: 9:48 WP#: 9 Lat: 34.158381 Vertical Angle: 3 Horizontal Bearing in Degrees: On/Off Effort: On Trackline: 10 Observer: RJM Observer side: Right Actual Time and Position of Sighting Time: 9:48 WP#: 10 Lat: 34.151427 Species: Stenella frontalis Numbers (Features used in Species ID: White rostrum tip, light flank bla Mepresentative images used for Species ID: 57 Photographer: RJM Frame numbers: 5780 to 58	90 Sighting Cue: Splash Beaufort Sea State: 1 Long: -76.468262 Low/High/Best): 50 / 60 / 55 ze and obvious spotting pattern.
Initial sighting on Track Time: 9:48 WP#: 9 Lat: 34.158381 Vertical Angle: 3 Horizontal Bearing in Degrees: On/Off Effort: On Trackline: 10 Observer: RJM Observer side: Right Actual Time and Position of Sighting Time: 9:48 WP#: 10 Lat: 34.151427 Species: Stenella frontalis Numbers (Features used in Species ID: White rostrum tip, light flank bla Representative images used for Species ID: 57 Photographer: RJM Frame numbers: 5780 to 58 Calculated distance from Trackline: 0.9 km	90 Sighting Cue: Splash Beaufort Sea State: 1 Long: -76.468262 Low/High/Best): 50 / 60 / 55 ze and obvious spotting pattern.
Initial sighting on Track Time: 9:48 WP#: 9 Lat: 34.158381 Vertical Angle: 3 Horizontal Bearing in Degrees: On/Off Effort: On Trackline: 10 Observer: RJM Observer side: Right Actual Time and Position of Sighting Time: 9:48 WP#: 10 Lat: 34.151427 Species: Stenella frontalis Numbers (Features used in Species ID: White rostrum tip, light flank bla Mark WP#: 10 Species ID: 57 Photographer: RJM Frame numbers: 5780 to 58 Calculated distance from Trackline: 0.9 km Final Time and Position of Sighting 10	90 Sighting Cue: Splash Beaufort Sea State: 1 Long: -76.468262 Low/High/Best): 50 / 60 / 55 ze and obvious spotting pattern. 798, 5801, 5817, 5834-36 353 Spacer: 5854
Initial sighting on TrackTime:9:48WP#:9Lat:34.158381Vertical Angle:3Horizontal Bearing in Degrees:On/Off Effort:OnTrackline:10Observer:RJMObserver side:RightActual Time and Position of SightingTime:9:48WP#:10Lat:Species:Stenella frontalisNumbers (Features used in Species ID:White rostrum tip, light flank blaRepresentative images used for Species ID:57Photographer:RJMFrame numbers:5780 to 58Calculated distance from Trackline:0.9 kmFinal Time and Position of SightingTime:9:56WP#:11Lat:34.151094	90 Sighting Cue: Splash Beaufort Sea State: 1 Long: -76.468262 Low/High/Best): 50 / 60 / 55 ze and obvious spotting pattern. 798, 5801, 5817, 5834-36 353 Spacer: 5854
Initial sighting on TrackTime:9:48WP#:9Lat:34.158381Vertical Angle:3Horizontal Bearing in Degrees:On/Off Effort:OnTrackline:10Observer:RJMObserver side:RightActual Time and Position of SightingTime:9:48WP#:10Lat:Species:Stenella frontalisNumbers (Features used in Species ID:White rostrum tip, light flank blaRepresentative images used for Species ID:57Photographer:RJMFrame numbers:5780 to 58Calculated distance from Trackline:0.9 kmFinal Time and Position of SightingTime:9:56WP#:11Lat:34.151094Calculated Distance Traveled:0.5 kmBehavior and Additional Comments	90 Sighting Cue: Splash Beaufort Sea State: 1
Initial sighting on TrackTime:9:48WP#:9Lat:34.158381Vertical Angle:3Horizontal Bearing in Degrees:On/Off Effort:OnTrackline:10Observer:RJMObserver side:RightActual Time and Position of SightingTime:9:48WP#:10Lat:34.151427Species:Stenella frontalisNumbers (Features used in Species ID:White rostrum tip, light flank blaRepresentative images used for Species ID:57Photographer:RJMFrame numbers:5780 to 58Calculated distance from Trackline:0.9 kmFinal Time and Position of SightingTime:9:56WP#:11Lat:34.151094Calculated Distance Traveled:0.5 kmBehavior and Additional CommentsTwo (22 and 28 minimum) subgroups separated by 100m or so, an	90 Sighting Cue: Splash Beaufort Sea State: 1 Long: -76.468262 Low/High/Best): 50 / 60 / 55 ze and obvious spotting pattern. 798, 5801, 5817, 5834-36 353 Spacer: 5854 Long: -76.462907
Initial sighting on TrackTime:9:48WP#:9Lat:34.158381Vertical Angle:3Horizontal Bearing in Degrees:On/Off Effort:OnTrackline:10Observer:RJMObserver side:RightActual Time and Position of SightingTime:9:48WP#:10Lat:Species:Stenella frontalisNumbers (Features used in Species ID:White rostrum tip, light flank blaRepresentative images used for Species ID:57Photographer:RJMFrame numbers:5780 to 58Calculated distance from Trackline:0.9 kmFinal Time and Position of SightingTime:9:56WP#:11Lat:34.151094Calculated Distance Traveled:0.5 kmBehavior and Additional Comments	90 Sighting Cue: Splash Beaufort Sea State: 1 Long: -76.468262 Low/High/Best): 50 / 60 / 55 ze and obvious spotting pattern. 798, 5801, 5817, 5834-36 353 Spacer: 5854 Long: -76.462907

Friday, April 24, 2009 Sighting $\#$ 2
Initial sighting on Track
Time: 10:10 WP#: 18 Lat: 33.956824 Long: -76.198993
Vertical Angle: <u>3</u> Horizontal Bearing in Degrees: <u>120</u> Sighting Cue: <u>Splash</u>
On/Off Effort: On Trackline: 10 Beaufort Sea State: 1
Observer: PBN Observer side: Left
Actual Time and Position of Sighting
Time: 10:11 WP#: 19 Lat: 33.969252 Long: -76.195643
Species: <i>Tursiops truncatus</i> Numbers (Low/High/Best): 10/11/10
Features used in Species ID: Overall elongate body and head shape. Gray body coloration with
a light dorsal peduncle region.
Representative images used for Species ID:5858, 5859
Photographer: RJM Frame numbers: 5855-5873 Spacer: 5874
Calculated distance from Trackline: 1.4 km
Final Time and Position of Sighting
Time: 10:13 WP#: 20 Lat: 33.967295 Long: -76.195643
Calculated Distance Traveled: 0.2 km
Behavior and Additional Comments
Group dove after initial fly over. Small subgrous (e.g. singles, 3's or 4's), separated by 10's to 100's of
meters. Lots of subsurface swimming. Circled animals at between 750 and 1000ft with no avoidance
behavior observed.
No calves were observed
Evident April 24, 2000 Ω_{in}^{i} 1 time H_{in}^{i} 2
Friday, April 24, 2009 Sighting # 3
Initial sighting on Track
Initial sighting on Track Time: 10:21 WP#: 26 Lat: 33.871395 Long: -76.098462
Initial sighting on Track Time: 10:21 WP#: 26 Lat: 33.871395 Long: -76.098462 Vertical Angle: 1 Horizontal Bearing in Degrees: 90 Sighting Cue: Body
Initial sighting on TrackTime:10:21WP#:26Lat:33.871395Long:-76.098462Vertical Angle:1Horizontal Bearing in Degrees:90Sighting Cue:BodyOn/Off Effort:OnTrackline:10Beaufort Sea State:1
Initial sighting on TrackTime:10:21WP#:26Lat:33.871395Long:-76.098462Vertical Angle:1Horizontal Bearing in Degrees:90Sighting Cue:BodyOn/Off Effort:OnTrackline:10Beaufort Sea State:1Observer:PBNObserver side:Left
Initial sighting on Track Time: 10:21 WP#: 26 Lat: 33.871395 Long: -76.098462 Vertical Angle: 1 Horizontal Bearing in Degrees: 90 Sighting Cue: Body On/Off Effort: On Trackline: 10 Beaufort Sea State: 1 Observer: PBN Observer side: Left Left
Initial sighting on TrackTime:10:21WP#:26Lat:33.871395Long:-76.098462Vertical Angle:1Horizontal Bearing in Degrees:90Sighting Cue:BodyOn/Off Effort:OnTrackline:10Beaufort Sea State:1Observer:PBNObserver side:LeftImage: Colored State:1Actual Time and Position of SightingTime:10:23WP#:27Lat:33.871845Long:-76.097792
Initial sighting on TrackTime:10:21WP#:26Lat:33.871395Long:-76.098462Vertical Angle:1Horizontal Bearing in Degrees:90Sighting Cue:BodyOn/Off Effort:OnTrackline:10Beaufort Sea State:1Observer:PBNObserver side:LeftActual Time and Position of SightingTime:10:23WP#:27Lat:33.871845Long:-76.097792Species:Tursiops truncatusNumbers (Low/High/Best):9/9/10
Initial sighting on TrackTime:10:21WP#:26Lat:33.871395Long:-76.098462Vertical Angle:1Horizontal Bearing in Degrees:90Sighting Cue:BodyOn/Off Effort:OnTrackline:10Beaufort Sea State:1Observer:PBNObserver side:LeftImage: Colored State:1Actual Time and Position of SightingTime:10:23WP#:27Lat:33.871845Long:-76.097792
Initial sighting on Track Time: 10:21 WP#: 26 Lat: 33.871395 Long: -76.098462 Vertical Angle: 1 Horizontal Bearing in Degrees: 90 Sighting Cue: Body On/Off Effort: On Trackline: 10 Beaufort Sea State: 1 Observer: PBN Observer side: Left 1 Actual Time and Position of Sighting Time: 10:23 WP#: 27 Lat: 33.871845 Long: -76.097792 Species: Turnsiops truncatus Numbers (Low/High/Best): 9/9/10 Features used in Species ID: Dark dorsal cape and light dorsal peduncle region.
Initial sighting on TrackTime:10:21WP#:26Lat:33.871395Long:-76.098462Vertical Angle:1Horizontal Bearing in Degrees:90Sighting Cue:BodyOn/Off Effort:OnTrackline:10Beaufort Sea State:1Observer:PBNObserver side:LeftActual Time and Position of SightingTime:10:23WP#:27Lat:33.871845Long:-76.097792Species:Tursiops truncatusNumbers (Low/High/Best):9/9/10Features used in Species ID:Dark dorsal cape and light dorsal peduncle region.Persentative images used for Species ID:5886, 5887, 5892, 5897, 5914, 5915, 5916
Initial sighting on TrackTime:10:21WP#:26Lat:33.871395Long:-76.098462Vertical Angle:1Horizontal Bearing in Degrees:90Sighting Cue:BodyOn/Off Effort:OnTrackline:10Beaufort Sea State:1Observer:PBNObserver side:LeftActual Time and Position of SightingTime:10:23WP#:27Lat:33.871845Long:-76.097792Species:Tursiops truncatusNumbers (Low/High/Best):9/9/10Features used in Species ID:Dark dorsal cape and light dorsal peduncle region.Persentative images used for Species ID:5886, 5887, 5892, 5897, 5914, 5915, 5916
Initial sighting on TrackTime:10:21WP#:26Lat:33.871395Long:-76.098462Vertical Angle:1Horizontal Bearing in Degrees:90Sighting Cue:BodyOn/Off Effort:OnTrackline:10Beaufort Sea State:1Observer:PBNObserver side:LeftActual Time and Position of SightingTime:10:23WP#:27Lat:33.871845Long:-76.097792Species:Tursiops truncatusNumbers (Low/High/Best):9/9/109/9/10Features used in Species ID:Dark dorsal cape and light dorsal peduncle region.Photographer:RJMFrame numbers:5875 to 5920Spacer:5921Calculated distance from Trackline:0.08 km0.08 km0.08 km0.08 km
Initial sighting on TrackTime:10:21WP#:26Lat:33.871395Long:-76.098462Vertical Angle:1Horizontal Bearing in Degrees:90Sighting Cue:BodyOn/Off Effort:OnTrackline:10Beaufort Sea State:1Observer:PBNObserver side:LeftActual Time and Position of SightingTime:10:23WP#:27Lat:33.871845Long:-76.097792Species:Tursiops truncatusNumbers (Low/High/Best):9/9/109/9/10Features used in Species ID:Dark dorsal cape and light dorsal peduncle region.Representative images used for Species ID:5886, 5887, 5892, 5897, 5914, 5915, 5916Photographer:RJMFrame numbers:5875 to 5920Spacer:5921Calculated distance from Trackline:0.08 km59215921
Initial sighting on TrackTime:10:21WP#:26Lat:33.871395Long:-76.098462Vertical Angle:1Horizontal Bearing in Degrees:90Sighting Cue:BodyOn/Off Effort:OnTrackline:10Beaufort Sea State:1Observer:PBNObserver side:LeftActual Time and Position of SightingTime:10:23WP#:27Lat:33.871845Long:-76.097792Species:Tursiops truncatusNumbers (Low/High/Best):9/9/109/9/10Features used in Species ID:Dark dorsal cape and light dorsal peduncle region.Photographer:RJMFrame numbers:5875 to 5920Spacer:5921Calculated distance from Trackline:0.08 km0.08 km0.08 km0.08 km
Initial sighting on TrackTime:10:21WP#:26Lat:33.871395Long:-76.098462Vertical Angle:1Horizontal Bearing in Degrees:90Sighting Cue:BodyOn/Off Effort:OnTrackline:10Beaufort Sea State:1Observer:PBNObserver side:LeftActual Time and Position of SightingTime:10:23WP#:27Lat:33.871845Long:-76.097792Species:Tursiops truncatusNumbers (Low/High/Best):9/9/10Features used in Species ID:Dark dorsal cape and light dorsal peduncle region.Representative images used for Species ID:5886, 5887, 5892, 5897, 5914, 5915, 5916Photographer:RJMFrame numbers:5875 to 5920Spacer:5921Calculated distance from Trackline:0.08 kmFinal Time and Position of SightingTime:10:29WP#:28Lat:33.869757Long:-76.102108Calculated Distance Traveled:0.5 km
Initial sighting on TrackTime:10:21WP#:26Lat:33.871395Long:-76.098462Vertical Angle:1Horizontal Bearing in Degrees:90Sighting Cue:BodyOn/Off Effort:OnTrackline:10Beaufort Sea State:1Observer:PBNObserver side:LeftActual Time and Position of SightingTime:10:23WP#:27Lat:33.871845Long:-76.097792Species:FurncatusNumbers (Low/High/Best):9 / 9 / 10Features used in Species ID:Dark dorsal cape and light dorsal peduncle region.Representative images used for Species ID:5886, 5887, 5892, 5897, 5914, 5915, 5916Photographer:RJMFrame numbers:5875 to 5920Spacer:5921Calculated distance from Trackline:0.08 kmFinal Time and Position of SightingTime:10:29WP#:28Lat:33.869757Long:-76.102108Calculated Distance Traveled:0.5 km
Initial sighting on TrackTime:10:21WP#:26Lat:33.871395Long:-76.098462Vertical Angle:1Horizontal Bearing in Degrees:90Sighting Cue:BodyOn/Off Effort:OnTrackline:10Beaufort Sea State:1Observer:PBNObserver side:LeftActual Time and Position of SightingTime:10:23WP#:27Lat:33.871845Long:-76.097792Species:Tursiops truncatusNumbers (Low/High/Best):9 / 9 / 10Features used in Species ID:Dark dorsal cape and light dorsal peduncle region.Representative images used for Species ID:5886, 5887, 5892, 5897, 5914, 5915, 5916Photographer:RJMFrame numbers:5875 to 5920Spacer:5921Calculated distance from Trackline:0.08 kmFinal Time and Position of SightingTime:10:29WP#:28Lat:33.869757Long:-76.102108Calculated Distance Traveled:0.5 kmBehavior and Additional CommentsWhite dorsal peduncle area.Subgroups of 1 to 5, separated by 100's f meters.Slow travel. Animals
Initial sighting on TrackTime:10:21WP#:26Lat:33.871395Long:-76.098462Vertical Angle:1Horizontal Bearing in Degrees:90Sighting Cue:BodyOn/Off Effort:OnTrackline:10Beaufort Sea State:1Observer:PBNObserver side:LeftActual Time and Position of SightingTime:10:23WP#:27Lat:33.871845Long:-76.097792Species:FurncatusNumbers (Low/High/Best):9 / 9 / 10Features used in Species ID:Dark dorsal cape and light dorsal peduncle region.Representative images used for Species ID:5886, 5887, 5892, 5897, 5914, 5915, 5916Photographer:RJMFrame numbers:5875 to 5920Spacer:5921Calculated distance from Trackline:0.08 kmFinal Time and Position of SightingTime:10:29WP#:28Lat:33.869757Long:-76.102108Calculated Distance Traveled:0.5 km

Friday, April 24, 2009 Sighting $\#$ 4
Initial sighting on Track
Time: 10:40 WP#: 33 Lat: 33.883920 Long: -76.238329
Vertical Angle: 2 Horizontal Bearing in Degrees: 90 Sighting Cue: Body
On/Off Effort: On Trackline: 9 Beaufort Sea State: 1
Observer: RJM Observer side: Right
Actual Time and Position of Sighting
Time: 10:45 WP#: 34 Lat: 33.883920 Long: -76.255597
Species: Tursiops truncatus Numbers (Low/High/Best): 14/16/15
Features used in Species ID: Short rostrum, overall gray body coloration and a dark dorsal cape.
Representative images used for Species ID:5922, 5925, 5935, 5937, 5952
Photographer: RJM Frame numbers: 5922 to 5959 Spacer: 5960
Calculated distance from Trackline: 1.594 km
Final Time and Position of Sighting
Time: 10:52 WP#: 35 Lat: 33.888304 Long: 76.250269
Calculated Distance Traveled: 0.4612 km
Behavior and Additional Comments
Slow travel with not much time spent near the surface. Looks like bottlenose dolphins because of
animals long bodies and short beaks. Circled the animals between 750 and 1000 ft and they showed
no signs of avoidance.
Friday, April 24, 2009 Sighting $\#$ 5
Initial sighting on Track
Initial sighting on Track Time: 10:57 WP#: 39 Lat: 34.013492 Long: -76.408418
Initial sighting on Track Time: 10:57 WP#: 39 Lat: 34.013492 Long: -76.408418 Vertical Angle: 2 Horizontal Bearing in Degrees: 45 Sighting Cue: Body
Initial sighting on Track Time: 10:57 WP#: 39 Lat: 34.013492 Long: -76.408418 Vertical Angle: 2 Horizontal Bearing in Degrees: 45 Sighting Cue: Body On/Off Effort: On Trackline: 9 Beaufort Sea State: 1
Initial sighting on Track Time: 10:57 WP#: 39 Lat: 34.013492 Long: -76.408418 Vertical Angle: 2 Horizontal Bearing in Degrees: 45 Sighting Cue: Body
Initial sighting on Track Time: 10:57 WP#: 39 Lat: 34.013492 Long: -76.408418 Vertical Angle: 2 Horizontal Bearing in Degrees: 45 Sighting Cue: Body On/Off Effort: On Trackline: 9 Beaufort Sea State: 1
Initial sighting on Track Time: 10:57 WP#: 39 Lat: 34.013492 Long: -76.408418 Vertical Angle: 2 Horizontal Bearing in Degrees: 45 Sighting Cue: Body On/Off Effort: On Trackline: 9 Beaufort Sea State: 1 Observer: RJM Observer side: Right
Initial sighting on Track Time: 10:57 WP#: 39 Lat: 34.013492 Long: -76.408418 Vertical Angle: 2 Horizontal Bearing in Degrees: 45 Sighting Cue: Body On/Off Effort: On Trackline: 9 Beaufort Sea State: 1 Observer: RJM Observer side: Right Actual Time and Position of Sighting Time: 10:58 WP#: 40 Lat: 34.012365 Long: -76.406003 Species:Stenella frontalis Numbers (Low/High/Best): 70 / 90 / 80
Initial sighting on Track Time: 10:57 WP#: 39 Lat: 34.013492 Long: -76.408418 Vertical Angle: 2 Horizontal Bearing in Degrees: 45 Sighting Cue: Body On/Off Effort: On Trackline: 9 Beaufort Sea State: 1 Observer: RJM Observer side: Right Actual Time and Position of Sighting Time: 10:58 WP#: 40 Lat: 34.012365 Long: -76.406003 Species:Stenella frontalis Numbers (Low/High/Best): 70 / 90 / 80 Features used in Species ID: Light flank blaze, alternating light and dark dorsal coloration pattern
Initial sighting on Track Time: 10:57 WP#: 39 Lat: 34.013492 Long: -76.408418 Vertical Angle: 2 Horizontal Bearing in Degrees: 45 Sighting Cue: Body On/Off Effort: On Trackline: 9 Beaufort Sea State: 1 Observer: RJM Observer side: Right 1 Actual Time and Position of Sighting Time: 10:58 WP#: 40 Lat: 34.012365 Long: -76.406003 Species:Stenella frontalis Numbers (Low/High/Best): 70 / 90 / 80 Features used in Species ID: Light flank blaze, alternating light and dark dorsal coloration pattern Animals had obvious white tip to their rostrums State: 10 / 90 / 80
Initial sighting on Track Time: 10:57 WP#: 39 Lat: 34.013492 Long: -76.408418 Vertical Angle: 2 Horizontal Bearing in Degrees: 45 Sighting Cue: Body On/Off Effort: On Trackline: 9 Beaufort Sea State: 1 Observer: RJM Observer side: Right 1 Actual Time and Position of Sighting Time: 10:58 WP#: 40 Lat: 34.012365 Long: -76.406003 Species:Stenella frontalis Numbers (Low/High/Best): 70 / 90 / 80 Features used in Species ID: Light flank blaze, alternating light and dark dorsal coloration pattern Animals had obvious white tip to their rostrums 5961, 5981, 5983, 5998, 6003
Initial sighting on TrackTime:10:57WP#:39Lat:34.013492Long:-76.408418Vertical Angle:2Horizontal Bearing in Degrees:45Sighting Cue:BodyOn/Off Effort:OnTrackline:9Beaufort Sea State:1Observer:RJMObserver side:RightActual Time and Position of SightingTime:10:58WP#:40Lat:34.012365Long:-76.406003Species:Stenella frontalisNumbers (Low/High/Best):70 / 90 / 80Features used in Species ID:Light flank blaze, alternating light and dark dorsal coloration patternAnimals had obvious white tip to their rostrumsRepresentative images used for Species ID:5961, 5981, 5983, 5998, 6003Photographer:RJMFrame numbers:5961 to 6054Spacer:6055
Initial sighting on Track Time: 10:57 WP#: 39 Lat: 34.013492 Long: -76.408418 Vertical Angle: 2 Horizontal Bearing in Degrees: 45 Sighting Cue: Body On/Off Effort: On Trackline: 9 Beaufort Sea State: 1 Observer: RJM Observer side: Right 1 Actual Time and Position of Sighting Time: 10:58 WP#: 40 Lat: 34.012365 Long: -76.406003 Species:Stenella frontalis Numbers (Low/High/Best): 70 / 90 / 80 Features used in Species ID: Light flank blaze, alternating light and dark dorsal coloration pattern Animals had obvious white tip to their rostrums 5961, 5981, 5983, 5998, 6003
Initial sighting on TrackTime:10:57WP#:39Lat:34.013492Long:-76.408418Vertical Angle:2Horizontal Bearing in Degrees:45Sighting Cue:BodyOn/Off Effort:OnTrackline:9Beaufort Sea State:1Observer:RJMObserver side:RightActual Time and Position of SightingTime:10:58WP#:40Lat:34.012365Long:-76.406003Species:Stenella frontalisNumbers (Low/High/Best):70 / 90 / 80Features used in Species ID:Light flank blaze, alternating light and dark dorsal coloration patternAnimals had obvious white tip to their rostrumsRepresentative images used for Species ID:5961, 5981, 5983, 5998, 6003Photographer:RJMFrame numbers:5961 to 6054Spacer:6055
Initial sighting on Track Time: 10:57 WP#: 39 Lat: 34.013492 Long: -76.408418 Vertical Angle: 2 Horizontal Bearing in Degrees: 45 Sighting Cue: Body On/Off Effort: On Trackline: 9 Beaufort Sea State: 1 Observer: RJM Observer side: Right 1 Actual Time and Position of Sighting Time: 10:58 WP#: 40 Lat: 34.012365 Long: -76.406003 Species:Stenella frontalis Numbers (Low/High/Best): 70 / 90 / 80 Features used in Species ID: Light flank blaze, alternating light and dark dorsal coloration pattern Animals had obvious white tip to their rostrums Representative images used for Species ID: 5961, 5981, 5983, 5998, 6003 Photographer: RJM Frame numbers: 5961 to 6054 Spacer: 6055 Calculated distance from Trackline: 0.3 km 0.3 km 0.3 km
Initial sighting on Track Time: 10:57 WP#: 39 Lat: 34.013492 Long: -76.408418 Vertical Angle: 2 Horizontal Bearing in Degrees: 45 Sighting Cue: Body On/Off Effort: On Trackline: 9 Beaufort Sea State: 1 Observer: RJM Observer side: Right 1 Actual Time and Position of Sighting Time: 10:58 WP#: 40 Lat: 34.012365 Long: -76.406003 Species:Stenella frontalis Numbers (Low/High/Best): 70 / 90 / 80 Features used in Species ID: Light flank blaze, alternating light and dark dorsal coloration pattern Animals had obvious white tip to their rostrums Species Species ID: 5961, 5981, 5983, 5998, 6003 Photographer: RJM Frame numbers: 5961 to 6054 Spacer: 6055 Calculated distance from Trackline: 0.3 km M Spacer: 6055
Initial sighting on Track Time: 10:57 WP#: 39 Lat: 34.013492 Long: -76.408418 Vertical Angle: 2 Horizontal Bearing in Degrees: 45 Sighting Cue: Body On/Off Effort: On Trackline: 9 Beaufort Sea State: 1 Observer: RJM Observer side: Right 1 Actual Time and Position of Sighting Time: 10:58 WP#: 40 Lat: 34.012365 Long: -76.406003 Species:Stenella frontalis Numbers (Low/High/Best): 70 / 90 / 80 Features used in Species ID: Light flank blaze, alternating light and dark dorsal coloration pattern Animals had obvious white tip to their rostrums 1 5961, 5981, 5983, 5998, 6003 Photographer: RJM Frame numbers: 5961 to 6054 Spacer: 6055 Calculated distance from Trackline: 0.3 km 1 1 1 1 1 34.017488 Long: -76.408068
Initial sighting on TrackTime:10:57WP#:39Lat:34.013492Long:-76.408418Vertical Angle:2Horizontal Bearing in Degrees:45Sighting Cue:BodyOn/Off Effort:OnTrackline:9Beaufort Sea State:1Observer:RJMObserver side:RightActual Time and Position of SightingTime:10:58WP#:40Lat:34.012365Long:-76.406003Species:Stenella frontalisNumbers (Low/High/Best):70 / 90 / 80Features used in Species ID:Light flank blaze, alternating light and dark dorsal coloration patternAnimals had obvious white tip to their rostrumsRepresentative images used for Species ID:5961 to 6054Spacer:6055Calculated distance from Trackline:0.3 kmFinal Time and Position of SightingTime:11:06WP#:41Lat:34.017488Long:-76.408068Calculated Distance Traveled:0.6 km
Initial sighting on Track Time: 10:57 WP#: 39 Lat: 34.013492 Long: -76.408418 Vertical Angle: 2 Horizontal Bearing in Degrees: 45 Sighting Cue: Body On/Off Effort: On Trackline: 9 Beaufort Sea State: 1 Observer: RJM Observer side: Right 1 Actual Time and Position of Sighting Time: 10:58 WP#: 40 Lat: 34.012365 Long: -76.406003 Species: Stenella frontalis Numbers (Low/High/Best): 70 / 90 / 80 Features used in Species ID: Light flank blaze, alternating light and dark dorsal coloration pattern Animals had obvious white tip to their rostrums Representative images used for Species ID: 5961 to 6054 Spacer: 6055 Calculated distance from Trackline: 0.3 km Final Time and Position of Sighting Time: 11:06 WP#: 41 Lat: 34.017488 Long: -76.408068 Calculated Distance Traveled: 0.6 km M M M M M

Friday, April 24, 2009 Sighting $\#$ 6
Initial sighting on Track
Time: 11:21 WP#: 56 Lat: 34.123323 Long: -76.674774
Vertical Angle: <u>1</u> Horizontal Bearing in Degrees: <u>45</u> Sighting Cue: <u>Body</u>
On/Off Effort: On Trackline: 8 Beaufort Sea State: 1
Observer: PBN Observer side: Left
Actual Time and Position of Sighting
Time: 11:23 WP#: 57 Lat: 34.129500 Long: -76.679869
Species:Tursiops truncatusNumbers (Low/High/Best):2/2/2
Features used in Species ID: uniform gray body coloration with light gray on dorsal caudal
peduncle, broad flukes and a short rostrum.
Representative images used for Species ID: 6093, 6096, 6099, 6104, 6105
Photographer: RJM Frame numbers: 6056 to 6114 Spacer: 6115
Calculated distance from Trackline: 0.8317 km
Final Time and Position of Sighting
Time: 11:31 WP#: 61 Lat: 34.131094 Long: -76.681215
Calculated Distance Traveled: 0.2163 km
Behavior and Additional Comments
Fairly long dive times. Animals showed no signs of avoidance.
No calves were observed
Friday, April 24, 2009 Sighting # 7
Initial sighting on Track
Initial sighting on Track Time: 12:01 WP#: 74 Lat: 33.741955 Long: -76.314136
Initial sighting on TrackTime:12:01WP#:74Lat:33.741955Long:-76.314136Vertical Angle:2Horizontal Bearing in Degrees:90Sighting Cue:Body
Initial sighting on TrackTime:12:01WP#:74Lat:33.741955Long:-76.314136Vertical Angle:2Horizontal Bearing in Degrees:90Sighting Cue:BodyOn/Off Effort:OnTrackline:10Beaufort Sea State:3
Initial sighting on TrackTime:12:01WP#:74Lat:33.741955Long:-76.314136Vertical Angle:2Horizontal Bearing in Degrees:90Sighting Cue:BodyOn/Off Effort:OnTrackline:10Beaufort Sea State:3Observer:PBNObserver side:Left
Initial sighting on Track Time: 12:01 WP#: 74 Lat: 33.741955 Long: -76.314136 Vertical Angle: 2 Horizontal Bearing in Degrees: 90 Sighting Cue: Body On/Off Effort: On Trackline: 10 Beaufort Sea State: 3 Observer: PBN Observer side: Left Left
Initial sighting on TrackTime:12:01WP#:74Lat:33.741955Long:-76.314136Vertical Angle:2Horizontal Bearing in Degrees:90Sighting Cue:BodyOn/Off Effort:OnTrackline:10Beaufort Sea State:3Observer:PBNObserver side:LeftActual Time and Position of SightingTat:33.739365Long:-76.318960
Initial sighting on TrackTime:12:01WP#:74Lat:33.741955Long:-76.314136Vertical Angle:2Horizontal Bearing in Degrees:90Sighting Cue:BodyOn/Off Effort:OnTrackline:10Beaufort Sea State:3Observer:PBNObserver side:LeftActual Time and Position of SightingImage: State:1010Time:12:02WP#:75Lat:33.739365Long:-76.318960Species:Tursiops truncatusNumbers (Low/High/Best):30 / 38 / 3230 / 38 / 32
Initial sighting on TrackTime:12:01WP#:74Lat:33.741955Long:-76.314136Vertical Angle:2Horizontal Bearing in Degrees:90Sighting Cue:BodyOn/Off Effort:OnTrackline:10Beaufort Sea State:3Observer:PBNObserver side:LeftActual Time and Position of SightingTime:12:02WP#:75Lat:33.739365Long:-76.318960Species:Tursiops truncatusNumbers (Low/High/Best):30/38/32Seatures used in Species ID:Robust body shape, light gray peduncle, broad flukes, uniform light
Initial sighting on TrackTime:12:01WP#:74Lat:33.741955Long:-76.314136Vertical Angle:2Horizontal Bearing in Degrees:90Sighting Cue:BodyOn/Off Effort:OnTrackline:10Beaufort Sea State:3Observer:PBNObserver side:LeftActual Time and Position of SightingTime:12:02WP#:75Lat:33.739365Long:-76.318960Species:Tursiops truncatusNumbers (Low/High/Best):30 / 38 / 32Features used in Species ID:Robust body shape, light gray peduncle, broad flukes, uniform lightgray body with a lighter gray blaze terminating behind the dorsal fin.
Initial sighting on TrackTime:12:01WP#:74Lat:33.741955Long:-76.314136Vertical Angle:2Horizontal Bearing in Degrees:90Sighting Cue:BodyOn/Off Effort:OnTrackline:10Beaufort Sea State:3Observer:PBNObserver side:LeftActual Time and Position of SightingTime:12:02WP#:75Lat:33.739365Long:-76.318960Species:Tursiops truncatusNumbers (Low/High/Best):30 / 38 / 32Features used in Species ID:Robust body shape, light gray peduncle, broad flukes, uniform lightgray body with a lighter gray blaze terminating behind the dorsal fin.6125, 6142, 6149, 6168
Initial sighting on TrackTime:12:01WP#:74Lat:33.741955Long:-76.314136Vertical Angle:2Horizontal Bearing in Degrees:90Sighting Cue:BodyOn/Off Effort:OnTrackline:10Beaufort Sea State:3Observer:PBNObserver side:LeftActual Time and Position of SightingTime:12:02WP#:75Lat:33.739365Long:-76.318960Species:Tursiops truncatusNumbers (Low/High/Best):30 / 38 / 32Features used in Species ID:Robust body shape, light gray peduncle, broad flukes, uniform lightgray body with a lighter gray blaze terminating behind the dorsal fin.6125, 6142, 6149, 6168Photographer:RJMFrame numbers:6115 to 6189Spacer:6190
Initial sighting on TrackTime:12:01WP#:74Lat:33.741955Long:-76.314136Vertical Angle:2Horizontal Bearing in Degrees:90Sighting Cue:BodyOn/Off Effort:OnTrackline:10Beaufort Sea State:3Observer:PBNObserver side:LeftActual Time and Position of SightingTime:12:02WP#:75Lat:33.739365Long:-76.318960Species:Tursiops truncatusNumbers (Low/High/Best):30 / 38 / 32Seatures used in Species ID:Robust body shape, light gray peduncle, broad flukes, uniform lightgray body with a lighter gray blaze terminating behind the dorsal fin.6125, 6142, 6149, 6168Photographer:RJMFrame numbers:6115 to 6189Spacer:6190Calculated distance from Trackline:0.5309 km0.5309 km0.5309 km0.5309 km0.5309 km
Initial sighting on TrackTime:12:01WP#:74Lat:33.741955Long:-76.314136Vertical Angle:2Horizontal Bearing in Degrees:90Sighting Cue:BodyOn/Off Effort:OnTrackline:10Beaufort Sea State:3Observer:PBNObserver side:LeftActual Time and Position of SightingTime:12:02WP#:75Lat:33.739365Long:-76.318960Species:Tursiops truncatusNumbers (Low/High/Best):30 / 38 / 32Secures used in Species ID:Robust body shape, light gray peduncle, broad flukes, uniform lightgray body with a lighter gray blaze terminating behind the dorsal fin.Representative images used for Species ID:6125, 6142, 6149, 6168Photographer:RJMFrame numbers:6115 to 6189Spacer:6190Calculated distance from Trackline:0.5309 km5309 kmSpacer:6190
Initial sighting on TrackTime:12:01WP#:74Lat:33.741955Long:-76.314136Vertical Angle:2Horizontal Bearing in Degrees:90Sighting Cue:BodyOn/Off Effort:OnTrackline:10Beaufort Sea State:3Observer:PBNObserver side:LeftActual Time and Position of SightingTime:12:02WP#:75Lat:33.739365Long:-76.318960Species:Tursiops truncatusNumbers (Low/High/Best):30 / 38 / 32Features used in Species ID:Robust body shape, light gray peduncle, broad flukes, uniform lightgray body with a lighter gray blaze terminating behind the dorsal fin.Representative images used for Species ID:6125, 6142, 6149, 6168Photographer:RJMFrame numbers:6115 to 6189Spacer:6190Calculated distance from Trackline:0.5309 km6190Time:12:11WP#:76Lat:33.736547Long:-76.323966
Initial sighting on TrackTime:12:01WP#:74Lat:33.741955Long:-76.314136Vertical Angle:2Horizontal Bearing in Degrees:90Sighting Cue:BodyOn/Off Effort:OnTrackline:10Beaufort Sea State:3Observer:PBNObserver side:LeftActual Time and Position of SightingTime:12:02WP#:75Lat:33.739365Long:-76.318960Species:Tursiops truncatusNumbers (Low/High/Best):30 / 38 / 32Seatures used in Species ID:Robust body shape, light gray peduncle, broad flukes, uniform lightgray body with a lighter gray blaze terminating behind the dorsal fin.Representative images used for Species ID:6125, 6142, 6149, 6168Photographer:RJMFrame numbers:6115 to 6189Spacer:6190Calculated distance from Trackline:0.5309 km-76.323966Time:12:11WP#:76Lat:33.736547Long:-76.323966Calculated Distance Traveled:0.559 km </td
Initial sighting on TrackTime:12:01WP#:74Lat:33.741955Long:-76.314136Vertical Angle:2Horizontal Bearing in Degrees:90Sighting Cue:BodyOn/Off Effort:OnTrackline:10Beaufort Sea State:3Observer:PBNObserver side:LeftActual Time and Position of SightingTime:12:02WP#:75Lat:33.739365Long:-76.318960Species:Tursiops truncatusNumbers (Low/High/Best):30 / 38 / 32Features used in Species ID:Robust body shape, light gray peduncle, broad flukes, uniform lightgray body with a lighter gray blaze terminating behind the dorsal fin.Representative images used for Species ID:6125, 6142, 6149, 6168Photographer:RJMFrame numbers:6115 to 6189Spacer:6190Calculated distance from Trackline:0.5309 km-76.323966Time:12:11WP#:76Lat:33.736547Long:-76.323966Calculated Distance Traveled:0.559 km </td
Initial sighting on TrackTime:12:01WP#:74Lat:33.741955Long:-76.314136Vertical Angle:2Horizontal Bearing in Degrees:90Sighting Cue:BodyOn/Off Effort:OnTrackline:10Beaufort Sea State:3Observer:PBNObserver side:LeftActual Time and Position of SightingTime:12:02WP#:75Lat:33.739365Long:-76.318960Species:Tursiops truncatusNumbers (Low/High/Best):30 / 38 / 32Seatures used in Species ID:Robust body shape, light gray peduncle, broad flukes, uniform lightgray body with a lighter gray blaze terminating behind the dorsal fin.Representative images used for Species ID:6125, 6142, 6149, 6168Photographer:RJMFrame numbers:6115 to 6189Spacer:6190Calculated distance from Trackline:0.5309 km-76.323966Time:12:11WP#:76Lat:33.736547Long:-76.323966Calculated Distance Traveled:0.559 km </td
Initial sighting on TrackTime:12:01WP#:74Lat:33.741955Long:-76.314136Vertical Angle:2Horizontal Bearing in Degrees:90Sighting Cue:BodyOn/Off Effort:OnTrackline:10Beaufort Sea State:3Observer:PBNObserver side:LeftActual Time and Position of SightingTime:12:02WP#:75Lat:33.739365Long:-76.318960Species:Tursiops truncatusNumbers (Low/High/Best):30 / 38 / 32Features used in Species ID:Robust body shape, light gray peduncle, broad flukes, uniform lightgray body with a lighter gray blaze terminating behind the dorsal fin.Representative images used for Species ID:6125, 6142, 6149, 6168Photographer:RJMFrame numbers:6115 to 6189Spacer:6190Calculated distance from Trackline:0.5309 km-76.323966Time:12:11WP#:76Lat:33.736547Long:-76.323966Calculated Distance Traveled:0.559 km </td

I	-nuay, April	24, 2003 31	ghting # 8		
Initial sighting on	Track		0 0		
Time: <u>12:21</u> V	VP#: 82	Lat:	33.957016	Long:	-76.588721
Vertical Angle:	2 Hori	zontal Beari	ng in Degrees:	U	ng Cue: Splash
On/Off Effort:	n	Trackline:	7	Beaufort Sea	State: 1
Observer: PBN		Observer s	side: Left		
Actual Time and I	Position of	Sighting			
Time: 12:22 V	VP#: 83	Lat:	33.944397	Long:	-76.589046
Species:Stenella front	alis		Numbers (1	Low/High/Bes	t): <u>10/10/10</u>
Features used in Sp	ecies ID: <u>V</u>	Vhite rostrum	tip with an alterna	iting light and da	ark coloration along
the body					
Representative ima				9, 6200, 6216, 62	
Photographer: RJ		me numbers		64 Spac	er: 6265
Calculated distance	from Trac	kline:	1.4 km		
Final Time and Po					
	VP#: 84			Long:	-76.584471
Calculated Distance	e Traveled:		1.1 km		
Behavior and Add	itional Co	mments			
Two subgroups of five	animals eac	h traveling lei	surely at the surfac	e. Spotting dolp	phin coloration , but
overall body shape sin	nilar to Tursio	ops - determir	e ID from photog	raphs. No avoida	ance behavior
observed.					
				No calves	were observed
Initial sighting on		24, 2009 Si	ghting # 9		
0 0		Lat:	33.999281	Long	-76.644279
Vertical Angle:					ng Cue: Body
On/Off Effort: C			7	Beaufort Sea	
Observer: PBN		Observer s		Deddfort Sed	
Actual Time and I				_	
		0 0			
1 IIIIe: 12:32 V	VP#: 8/		22 00/122	Longi	76 49625
		Lat	33.996132 Numbers (1		-76.48635
Species:Stenella front	talis		Numbers (l	Low/High/Bes	t): 30 / 45 / 37
Species:Stenella front Features used in Sp	talis becies ID: A	Iternating da	Numbers (I rk and light dorsal	Low/High/Bes	t): 30 / 45 / 37
Species:Stenella front Features used in Sp rostrum tip, visible spo	talis pecies ID: <u>A</u> pts on lateral	Iternating dat surface of ani	Numbers (1 rk and light dorsal mals body.	Low/High/Bes color pattern, ob	t): <u>30 / 45 / 37</u> ovious white
Species:Stenella front Features used in Sp rostrum tip, visible spo Representative ima	talis pecies ID: <u>A</u> pts on lateral ges used fo	Iternating dat surface of ani	Numbers (I rk and light dorsal mals body. D:	Low/High/Bes color pattern, ob 6279, 6292, 63	30 / 45 / 37 ovious white 228
Species:Stenella front Features used in Sp rostrum tip, visible spo	talis becies ID: A bts on lateral ges used fo M Fra	Alternating dan surface of ani or Species II me numbers	Numbers (I rk and light dorsal mals body. D:	Low/High/Bes color pattern, ob 6279, 6292, 63	30 / 45 / 37 ovious white 228
Species:Stenella front Features used in Sp rostrum tip, visible spo Representative ima Photographer: Calculated distance	talis becies ID: <u>A</u> bts on lateral ges used fo <u>M</u> Fra from Trac	Alternating dan surface of ani or Species II me numbers kline:	Numbers (I rk and light dorsal mals body. D:	Low/High/Bes color pattern, ob 6279, 6292, 63	30 / 45 / 37 ovious white 228
Species:Stenella front Features used in Sp rostrum tip, visible spo Representative ima Photographer: Calculated distance Final Time and Po	talis becies ID: A bots on lateral ges used fo <u>M</u> Fra e from Trac osition of S	Alternating dan surface of ani or Species II me numbers skline: Sighting	Numbers (I rk and light dorsal mals body. D: : 6267 to 63 0.5349 km	Low/High/Bes color pattern, ob 6279, 6292, 63 41 Spac	t): 30 / 45 / 37 ovious white 228 cer: 6342
Species:Stenella front Features used in Sp rostrum tip, visible spo Representative ima Photographer: Calculated distance Final Time and Po Time:	talis becies ID: A becies ID: A becies on lateral ges used for M Fra from Trac bition of S WP#: 88	Alternating dan surface of ani or Species II me numbers skline: Sighting Lat:	Numbers (I rk and light dorsal mals body. D:	Low/High/Bes color pattern, ob 6279, 6292, 63 41 Spac	30 / 45 / 37 ovious white 228
Species:Stenella front Features used in Sp rostrum tip, visible spo Representative ima Photographer: Calculated distance Final Time and Po Time: Calculated Distance	talis becies ID: A bots on lateral ges used for <u>M</u> Fra from Trac osition of S VP#: <u>88</u> e Traveled:	Alternating dan surface of ani or Species II me numbers ekline: Sighting Lat:	Numbers (I rk and light dorsal mals body. D: : 6267 to 63 0.5349 km	Low/High/Bes color pattern, ob 6279, 6292, 63 41 Spac	t): 30 / 45 / 37 ovious white 228 cer: 6342
Species:Stenella front Features used in Sp rostrum tip, visible spo Representative ima Photographer: <u>RJ</u> Calculated distance Final Time and Po Time: <u>12:36</u> W Calculated Distance Behavior and Add	talis becies ID: <u>A</u> ots on lateral ges used for <u>M</u> Fra to from Trac osition of S VP#: <u>88</u> to Traveled: litional Co	Alternating dan surface of ani or Species II me numbers Ekline:	Numbers (I rk and light dorsal mals body. D:	Low/High/Bes color pattern, ob 6279, 6292, 63 41 Spac	t): <u>30 / 45 / 37</u> pvious white 28 cer: <u>6342</u> -76.649991
Species:Stenella front Features used in Sp rostrum tip, visible spo Representative ima Photographer: Calculated distance Final Time and Po Time:	talis becies ID: A ots on lateral ges used for M Fra from Trac osition of S VP#: 88 e Traveled: litional Co vith quick ch	Alternating dan surface of ani or Species II me numbers ekline:	Numbers (I rk and light dorsal mals body. D:	Low/High/Bes color pattern, ob 6279, 6292, 63 41 Spac Long: e, tight groups -	t): <u>30 / 45 / 37</u> pvious white 28 cer: <u>6342</u> -76.649991 part of group
Species:Stenella front Features used in Sp rostrum tip, visible spo Representative ima Photographer: <u>RJ</u> Calculated distance Final Time and Po Time: <u>12:36</u> W Calculated Distance Behavior and Add Fast moving animals w	talis becies ID: A ots on lateral ges used for M Fra from Trac osition of S VP#: 88 e Traveled: litional Co vith quick ch	Alternating dan surface of ani or Species II me numbers ekline:	Numbers (I rk and light dorsal mals body. D:	Low/High/Bes color pattern, ob 6279, 6292, 63 41 Spac Long: e, tight groups -	t): <u>30 / 45 / 37</u> pvious white 28 cer: <u>6342</u> -76.649991 part of group

Friday, April 24, 2009 Sighting $\#$ 10	
Initial sighting on Track	
Time: <u>12:39</u> WP#: <u>91</u> Lat: <u>34.067127</u>	Long:76.734985
Vertical Angle: <u>2</u> Horizontal Bearing in Degrees	: <u>90</u> Sighting Cue: Body
On/Off Effort: Trackline:7	Beaufort Sea State:1
Observer: PBN Observer side: Left	
Actual Time and Position of Sighting	
Time: 12:39 WP#: 92 Lat: 34.063458	Long: -76.741129
Species: Tursiops truncatus Numbers	(Low/High/Best): <u>9/9/9</u>
Features used in Species ID: Long, "stocky" but elongated de	olphins, gray with darker gray cape
short rostrum.	
	60, 6361, 6365, 6366, 6376
Photographer: <u>RJM</u> Frame numbers: <u>6343 to 6</u> Calculated distance from Trackline: <u>0.7 km</u>	5393 Spacer: 6394
Final Time and Position of Sighting	
Time: 12:45 WP#: 93 Lat: 34.063285	Long:76.734693
Calculated Distance Traveled: 0.03 km	
Behavior and Additional Comments	
Socializing, milling and non-directional movement to group. Two	
dolphin group at a distance of approximately 15-20 m. Circled an	imals between 750 and 1000 ft.
No avoidance reaction noted.	No calves were observed
	NO CAIVES WERE ODSERVED
Saturday April 25, 2009 Sighting # 1	
Saturday, April 25, 2009 Sighting # 1	
Initial sighting on Track	
Initial sighting on TrackTime:10:11WP#:18Lat:33.820696	Long:77.071278
Initial sighting on TrackTime:10:11WP#:18Lat:33.820696Vertical Angle:3Horizontal Bearing in Degrees	Long:77.071278 : Sighting Cue: Body
Initial sighting on TrackTime:10:11WP#:18Lat:33.820696Vertical Angle:3Horizontal Bearing in DegreesOn/Off Effort:OnTrackline:2	Long:
Initial sighting on TrackTime:10:11WP#:18Lat:33.820696Vertical Angle:3Horizontal Bearing in DegreesOn/Off Effort:OnTrackline:2Observer:RJMObserver side:Left	Long:77.071278 : Sighting Cue: Body
Initial sighting on Track Time: 10:11 WP#: 18 Lat: 33.820696 Vertical Angle: 3 Horizontal Bearing in Degrees On/Off Effort: On Trackline: 2 Observer: RJM Observer side: Left Actual Time and Position of Sighting	Long: <u>-77.071278</u> : <u>90</u> Sighting Cue: <u>Body</u> Beaufort Sea State: <u>2</u>
Initial sighting on TrackTime:10:11WP#:18Lat:33.820696Vertical Angle:3Horizontal Bearing in DegreesOn/Off Effort:OnTrackline:2Observer:RJMObserver side:LeftActual Time and Position of SightingTime:10:12WP#:19Lat:33.813468	Long: <u>-77.071278</u> : <u>90</u> Sighting Cue: <u>Body</u> Beaufort Sea State: <u>2</u> Long: <u>-77.070257</u>
Initial sighting on TrackTime:10:11WP#:18Lat:33.820696Vertical Angle:3Horizontal Bearing in DegreesOn/Off Effort:OnTrackline:2Observer:RJMObserver side:LeftActual Time and Position of SightingTime:10:12WP#:19Lat:33.813468Species:Stenella frontalisNumbers	Long: <u>-77.071278</u> : <u>90</u> Sighting Cue: <u>Body</u> Beaufort Sea State: <u>2</u> Long: <u>-77.070257</u> (Low/High/Best): <u>16/17/16</u>
Initial sighting on Track Time: 10:11 WP#: 18 Lat: 33.820696 Vertical Angle: 3 Horizontal Bearing in Degrees On/Off Effort: On Trackline: 2 Observer: RJM Observer side: Left Actual Time and Position of Sighting Time: 10:12 WP#: 19 Lat: 33.813468 Species: Stenella frontalis Numbers Features used in Species ID: White tip to rostrum with altern	Long: <u>-77.071278</u> <u>90</u> Sighting Cue: <u>Body</u> Beaufort Sea State: <u>2</u> Long: <u>-77.070257</u> (Low/High/Best): <u>16/17/16</u> hating light and dark body coloration.
Initial sighting on TrackTime:10:11WP#:18Lat:33.820696Vertical Angle:3Horizontal Bearing in DegreesOn/Off Effort:OnTrackline:2Observer:RJMObserver side:LeftActual Time and Position of SightingTime:10:12WP#:19Lat:Species:Stenella frontalisNumbersFeatures used in Species ID:White tip to rostrum with alternShoulder blaze ending before or at level of dorsal fin.Spotting participation	Long: <u>-77.071278</u> <u>90</u> Sighting Cue: <u>Body</u> Beaufort Sea State: <u>2</u> Long: <u>-77.070257</u> (Low/High/Best): <u>16/17/16</u> hating light and dark body coloration.
Initial sighting on TrackTime:10:11WP#:18Lat:33.820696Vertical Angle:3Horizontal Bearing in DegreesOn/Off Effort:OnTrackline:2Observer:RJMObserver side:LeftActual Time and Position of SightingTime:10:12WP#:19Lat:Species:Stenella frontalisNumbersFeatures used in Species ID:White tip to rostrum with alternShoulder blaze ending before or at level of dorsal fin.Spotting participation	Long: <u>-77.071278</u> 90 Sighting Cue: <u>Body</u> Beaufort Sea State: <u>2</u> Long: <u>-77.070257</u> (Low/High/Best): <u>16 / 17 / 16</u> hating light and dark body coloration. attern over some of the animals bodies. , 6415, 6418, 6436, 6438, 6454-6460
Initial sighting on TrackTime:10:11WP#:18Lat:33.820696Vertical Angle:3Horizontal Bearing in DegreesOn/Off Effort:OnTrackline:2Observer:RJMObserver side:LeftActual Time and Position of SightingTime:10:12WP#:19Lat:33.813468Species:Stenella frontalisNumbersFeatures used in Species ID:White tip to rostrum with alternShoulder blaze ending before or at level of dorsal fin.Spotting paraRepresentative images used for Species ID:6140, 6411	Long: <u>-77.071278</u> 90 Sighting Cue: <u>Body</u> Beaufort Sea State: <u>2</u> Long: <u>-77.070257</u> (Low/High/Best): <u>16 / 17 / 16</u> hating light and dark body coloration. attern over some of the animals bodies. , 6415, 6418, 6436, 6438, 6454-6460
Initial sighting on TrackTime:10:11WP#:18Lat:33.820696Vertical Angle:3Horizontal Bearing in DegreesOn/Off Effort:OnTrackline:2Observer:RJMObserver side:LeftActual Time and Position of SightingTime:10:12WP#:19Lat:Species:Stenella frontalisNumbersFeatures used in Species ID:White tip to rostrum with alternShoulder blaze ending before or at level of dorsal fin.Spotting paraRepresentative images used for Species ID:6140, 6411Photographer:PBNFrame numbers:6404 to 6Calculated distance from Trackline:0.8 km	Long: <u>-77.071278</u> 90 Sighting Cue: <u>Body</u> Beaufort Sea State: <u>2</u> Long: <u>-77.070257</u> (Low/High/Best): <u>16 / 17 / 16</u> hating light and dark body coloration. attern over some of the animals bodies. , 6415, 6418, 6436, 6438, 6454-6460
Initial sighting on Track Time: 10:11 WP#: 18 Lat: 33.820696 Vertical Angle: 3 Horizontal Bearing in Degrees On/Off Effort: On Trackline: 2 Observer: RJM Observer side: Left Actual Time and Position of Sighting Time: 10:12 WP#: 19 Lat: 33.813468 Species: Stenella frontalis Numbers Numbers Features used in Species ID: White tip to rostrum with altern Shoulder blaze ending before or at level of dorsal fin. Spotting pa Representative images used for Species ID: 6140, 6411 Photographer: PBN Frame numbers: 6404 to 6 Calculated distance from Trackline: 0.8 km Final Time and Position of Sighting Image: Image:	Long: <u>-77.071278</u> 90 Sighting Cue: <u>Body</u> Beaufort Sea State: <u>2</u> Long: <u>-77.070257</u> (Low/High/Best): <u>16 / 17 / 16</u> hating light and dark body coloration. attern over some of the animals bodies. , 6415, 6418, 6436, 6438, 6454-6460 6465 Spacer: <u>6466</u>
Initial sighting on TrackTime:10:11WP#:18Lat:33.820696Vertical Angle:3Horizontal Bearing in DegreesOn/Off Effort:OnTrackline:2Observer:RJMObserver side:LeftActual Time and Position of SightingTime:10:12WP#:19Lat:33.813468Species:Stenella frontalisNumbersFeatures used in Species ID:White tip to rostrum with alternShoulder blaze ending before or at level of dorsal fin.Spotting paRepresentative images used for Species ID:6140, 6411Photographer:PBNFrame numbers:6404 to 6Calculated distance from Trackline:0.8 kmFinal Time and Position of SightingTime:10:21WP#:20Lat:33.806721	Long: <u>-77.071278</u> 90 Sighting Cue: <u>Body</u> Beaufort Sea State: <u>2</u> Long: <u>-77.070257</u> (Low/High/Best): <u>16 / 17 / 16</u> hating light and dark body coloration. attern over some of the animals bodies. , 6415, 6418, 6436, 6438, 6454-6460
Initial sighting on TrackTime:10:11WP#:18Lat:33.820696Vertical Angle:3Horizontal Bearing in DegreesOn/Off Effort:OnTrackline:2Observer:RJMObserver side:LeftActual Time and Position of SightingTime:10:12WP#:19Lat:33.813468Species:Stenella frontalisNumbersFeatures used in Species ID:White tip to rostrum with alternShoulder blaze ending before or at level of dorsal fin.Spotting paRepresentative images used for Species ID:6140, 6411Photographer:PBNFrame numbers:6404 to 6Calculated distance from Trackline:0.8 kmTime:10:21WP#:20Lat:33.806721Calculated Distance Traveled:0.8 km	Long: <u>-77.071278</u> 90 Sighting Cue: <u>Body</u> Beaufort Sea State: <u>2</u> Long: <u>-77.070257</u> (Low/High/Best): <u>16 / 17 / 16</u> hating light and dark body coloration. attern over some of the animals bodies. , 6415, 6418, 6436, 6438, 6454-6460 6465 Spacer: <u>6466</u>
Initial sighting on TrackTime:10:11WP#:18Lat:33.820696Vertical Angle:3Horizontal Bearing in DegreesOn/Off Effort:OnTrackline:2Observer:RJMObserver side:LeftActual Time and Position of SightingTime:10:12WP#:19Lat:Species:Stenella frontalisNumbersFeatures used in Species ID:White tip to rostrum with alternShoulder blaze ending before or at level of dorsal fin.Spotting paRepresentative images used for Species ID:6140, 6411Photographer:PBNFrame numbers:6404 to 6Calculated distance from Trackline:0.8 kmFinal Time and Position of SightingTime:10:21WP#:20Lat:33.806721Calculated Distance Traveled:0.8 km	Long: <u>-77.071278</u> <u>90</u> Sighting Cue: <u>Body</u> Beaufort Sea State: <u>2</u> Long: <u>-77.070257</u> (Low/High/Best): <u>16/17/16</u> hating light and dark body coloration. <u>attern over some of the animals bodies.</u> <u>, 6415, 6418, 6436, 6438, 6454-6460</u> <u>6465</u> Spacer: <u>6466</u> Long: <u>-77.069029</u>
Initial sighting on TrackTime:10:11WP#:18Lat:33.820696Vertical Angle:3Horizontal Bearing in DegreesOn/Off Effort:OnTrackline:2Observer:RJMObserver side:LeftActual Time and Position of SightingTime:10:12WP#:19Lat:33.813468Species:Stenella frontalisNumbersFeatures used in Species ID:White tip to rostrum with alternShoulder blaze ending before or at level of dorsal fin.Spotting paRepresentative images used for Species ID:6140, 6411Photographer:PBNFrame numbers:6404 to 6Calculated distance from Trackline:0.8 kmFinal Time and Position of SightingTime:10:21WP#:20Lat:33.806721Calculated Distance Traveled:0.8 kmBehavior and Additional CommentsAnimals were in a dense group traveling slowly at the surface eith	Long: <u>-77.071278</u> <u>90</u> Sighting Cue: <u>Body</u> Beaufort Sea State: <u>2</u> <u>Long: -77.070257</u> (Low/High/Best): <u>16 / 17 / 16</u> <u>16 / 17 / 16</u> <u>17 / 16</u> <u>16 / 17 / 16</u> <u>17 / 16 / 17 / 16</u> <u>16 / 17 / 16</u> <u>17 / 16 / 17 / 16</u> <u>16 / 17 / 16</u> <u>16 / 17 / 16</u> <u>17 / 16 / 17 / 16</u> <u>16 / 17 / 16</u> <u>17 / 16 / 17 / 16</u> <u>17 / 17 / 16 / 17 / 16 <u>17 / 17 / 16 / 17 / 16 <u>17 / 17 / 16 / 17 / 16 / 17 / 16 <u>16 / 17 / 16 / 17 / 16 / 17 / 16 <u>17 / 17 / 16 / 17 / 17</u></u></u></u></u>
Initial sighting on TrackTime:10:11WP#:18Lat:33.820696Vertical Angle:3Horizontal Bearing in DegreesOn/Off Effort:OnTrackline:2Observer:RJMObserver side:LeftActual Time and Position of SightingTime:10:12WP#:19Lat:Species:Stenella frontalisNumbersFeatures used in Species ID:White tip to rostrum with alternShoulder blaze ending before or at level of dorsal fin.Spotting paRepresentative images used for Species ID:6140, 6411Photographer:PBNFrame numbers:6404 to 6Calculated distance from Trackline:0.8 kmFinal Time and Position of SightingTime:10:21WP#:20Lat:33.806721Calculated Distance Traveled:0.8 km	Long: <u>-77.071278</u> <u>90</u> Sighting Cue: <u>Body</u> Beaufort Sea State: <u>2</u> <u>Long: <u>-77.070257</u> (Low/High/Best): <u>16 / 17 / 16</u> hating light and dark body coloration. attern over some of the animals bodies. <u>6415, 6418, 6436, 6438, 6454-6460</u> <u>6465</u> Spacer: <u>6466</u> <u>Long: <u>-77.069029</u> her in a line or bunched closely reactions among animals. Body</u></u>

Т	uesday, May	y 12, 2009 S	Sighting # 1			
Initial sighting or			0 0			
Time: 11:23	WP#: 33	Lat:	33.80007	Long:	-77.17	7177
Vertical Angle:	3 Hor	izontal Bea	ring in Degrees:	90 Sigh	ting Cue:	Body
On/Off Effort:	On	Trackline	2: 1	Beaufort Se	a State: _	3
Observer: RJN	1	Observer	side: Left			
Actual Time and	Position of	f Sighting				
	WP#: 35	Lat:	33.80305	Long:	-77.16	646
Species:Unidentified				Low/High/Be		/ 27 / 26
Features used in S						dorsal fin.
Clear rostrum presen						
Representative ima		-		No images ta		None
Photographer: <u>P</u> Calculated distanc		ame numbe	rs: <u>No images ta</u> 0.6 km	spa	acer:	NOTE
			0.0 km			
Final Time and P		0				
	WP#: <u>36</u>		33.81485	Long:	-77.17	7013
Calculated Distance			1.4 km			
Behavior and Ad						
Animals difficult to re						
traveling side by side		-		-		
group with many tack						
spent most of their ti	me just unde	r the surface.	Group showed no	signs of avoida	nce. No cal	ves seen
Ть	wraday Ma	· 20 2000 C	Lichtin ~ # 1			
Initial sighting or		y 20, 2009 <u>5</u>	Sighting # 1			
	WP#: 9	Lat [.]	33.452093	Long:	-76.71	8627
Vertical Angle:					ting Cue:	
On/Off Effort:			e: 1	Beaufort Se	-	2
Observer: PBN			side: Right			
Actual Time and	Position o					
Time: 9:38			33 1/18227	Long	-76 72	4387
Species:Tursiops true		Lat		Low/High/Be		
Features used in S		Short rostrun	· · · · · · · · · · · · · · · · · · ·	•		
cape, broad-based do	• •					
Representative image						57
Photographer: P	-	-			acer: 737	
Calculated distanc	e from Tra	ckline:	0.7 km			
Final Time and P	osition of	Sighting				
	WP#: 11		33.446113	Long:	-76.73	0376
Calculated Distance			0.6 km			
Behavior and Ad				-		
Multiple sub groups p			orsal peduncle regi	ac		
manupic sub groups p	sorpoising q	arcity, light u	orbar pedancie regit			
				No calv	ves were obs	served

Initial sighting o		, way 20, 4	2009 Sigi	nting # 2			
	n Trac	k	-	-			
Time: <u>10:58</u>	WP#:	29	Lat:	33.818045	Long:	-76.81	1912
Vertical Angle:	2	Horizont	al Bearing	g in Degrees:	110 Sighti	ng Cue:	Body
On/Off Effort:	On	Tra	ackline: _	4	Beaufort Sea	State:	1
Observer: RE	H	Ob	server sic	le: Left			
Actual Time and	l Positio	on of Sigl	nting				
Time: 11:00	WP#:	30	Lat:	33.811291	Long:	-76.804	4148
Species:Stenella fro	ontalis			Numbers (I	Low/High/Bes	st):20 /	30/25
Features used in S							g light
and dark patterning							
Representative in					4, 7388, 7395, 73		
Photographer:					-19 Spa	cer:	7420
Calculated distan	ce from	Tracklin	e:	1.0 km			
Final Time and 1		0	0				
Time: <u>11:05</u>	WP#:	31	Lat:	33.812074	Long:	-76.80	0995
Calculated Distar	ice Trav	veled:	0.3	3 km			
Behavior and Ac	dition	al Comm	ents				
One tight group, mo	oving slov	wly, stayin <u>c</u>	, close to th	ne surface, little s	splashing or whi	te water.	
					No calves	were obse	erved
-							
			2009 Sigi	nting $\#$ 3			
Initial sighting o			Lati		T	76.44	0570
Time: <u>13:39</u>						-76.41	
Vertical Angle: On/Off Effort:				g in Degrees:	45 Sighti Beaufort Sea	ng Cue:	
				5	Deauton Sea		
	- 1 1			le loft		State:	Z
Observer: RE				le: Left	_	State:	۷
Actual Time and	l Positio	on of Sigl	nting			_	
Actual Time and Time: 13:40	l Positic WP#:	on of Sigl	nting	33.627112	Long:	-76.410	5079
Actual Time and Time: <u>13:40</u> Species: <i>Tursiops tru</i>	l Positio WP#:	on of Sigl	h ting Lat:	33.627112 Numbers (I	Long:Low/High/Bes	-76.416 st): <u>30</u> /	5079 ' 50 / 40
Actual Time and Time: <u>13:40</u> Species: <i>Tursiops tra</i> Features used in S	I Positio WP#: uncatus Species	on of Sigl 42 ID: <u>Broad</u>	h ting Lat: -based dor	33.627112 Numbers (I sal fin, obvious c	Long: Low/High/Bes rrease between	-76.41e st): <u>30</u> 7 melon and	5079 750 / 40 rostrum,
Actual Time and Time: <u>13:40</u> Species: <i>Tursiops tru</i> Features used in S short blunt rostrum,	I Positio WP#: <i>uncatus</i> Species , robust th	on of Sigl 42 ID: <u>Broad</u> horacic reg	hting Lat: -based dor ion, slate g	33.627112 Numbers (I sal fin, obvious c ray, wide flukes,	Long: Low/High/Bes rease between light-colored pe	-76.416 st): <u>30</u> / melon and eduncle are	5079 50 / 40 rostrum, ea.
Actual Time and Time: <u>13:40</u> Species: <i>Tursiops tra</i> Features used in S short blunt rostrum, Representative in	I Positio WP#: uncatus Species robust th nages us	an of Sigl 42 ID: Broad horacic reg sed for Sp	hting Lat: -based dor ion, slate g becies ID:	33.627112 Numbers (I sal fin, obvious c ray, wide flukes, 7449, 7	Long: Low/High/Bes rease between light-colored pe 7464, 7465, 7468	-76.416 st): <u>30 /</u> melon and eduncle are 8, 7479, 748	5079 750 / 40 rostrum, ea. 60
Actual Time and Time: <u>13:40</u> Species: <i>Tursiops tru</i> Features used in S short blunt rostrum, Representative in Photographer:	I Positic WP#: _ uncatus Species , robust tl nages us PBN	ID: Broad horacic reg sed for Sp Frame r	hting Lat:	33.627112 Numbers (I sal fin, obvious c ray, wide flukes, 7449, 7 7421 to 74	Long: Low/High/Bes rease between light-colored pe 7464, 7465, 7468	-76.416 st): <u>30 /</u> melon and eduncle are 8, 7479, 748	5079 50 / 40 rostrum, ea.
Actual Time and Time: <u>13:40</u> Species: <i>Tursiops tra</i> Features used in S short blunt rostrum, Representative in Photographer: <u></u> Calculated distan	I Positic WP#: _ uncatus Species robust th nages us PBN ce from	ID: <u>Broad</u> horacic reg sed for Sp Frame r Trackline	hting Lat: -based dor ion, slate g becies ID: numbers: e:	33.627112 Numbers (I sal fin, obvious c ray, wide flukes, 7449, 7	Long: Low/High/Bes rease between light-colored pe 7464, 7465, 7468	-76.416 st): <u>30 /</u> melon and eduncle are 8, 7479, 748	5079 750 / 40 rostrum, ea. 60
Actual Time and Time: <u>13:40</u> Species: <i>Tursiops tra</i> Features used in S short blunt rostrum, Representative in Photographer: <u></u> Calculated distan Final Time and	I Positic WP#:	ID: <u>Broad</u> horacic reg sed for Sp Frame r Trackline n of Sight	hting Lat:	33.627112 Numbers (I sal fin, obvious c ray, wide flukes, 7449, 7 7421 to 74 0.4 km	Long: Long: Low/High/Bes rease between light-colored pe 7464, 7465, 7468 84 Space	-76.416 at): <u>30</u> / melon and eduncle are 3, 7479, 748 cer:	5079 750 / 40 rostrum, 29a. 30 7485
Actual Time and Time: <u>13:40</u> Species: <i>Tursiops tra</i> Features used in S short blunt rostrum, Representative in Photographer: <u>Calculated distan</u> Final Time and I Time: <u>13:48</u>	I Positio WP#: uncatus Species robust th nages us PBN ce from Position WP#:	ID: <u>Broad</u> horacic reg sed for Sp Frame r Trackline n of Sight 43	hting Lat: -based dor ion, slate g becies ID: numbers: e: e: tat:	33.627112 Numbers (I sal fin, obvious c ray, wide flukes, 7449, 7 7421 to 74 0.4 km 33.627083	Long: Long: Low/High/Bes rease between light-colored pe 7464, 7465, 7468 84 Space	-76.416 st): <u>30 /</u> melon and eduncle are 8, 7479, 748	5079 750 / 40 rostrum, 29a. 30 7485
Actual Time and Time: <u>13:40</u> Species: <i>Tursiops tra</i> Features used in S short blunt rostrum, Representative in Photographer: <u>Calculated distan</u> Final Time and I Time: <u>13:48</u> Calculated Distan	I Positio WP#:	ID: Broad horacic reg sed for Sp Frame r Trackline of Sight 43 veled:	hting Lat: -based dor ion, slate g becies ID: numbers: e: ting Lat: 0.4	33.627112 Numbers (I sal fin, obvious c ray, wide flukes, 7449, 7 7421 to 74 0.4 km	Long: Long: Low/High/Bes rease between light-colored pe 7464, 7465, 7468 84 Space	-76.416 at): <u>30</u> / melon and eduncle are 3, 7479, 748 cer:	5079 750 / 40 rostrum, 29a. 30 7485
Actual Time and Time: <u>13:40</u> Species: <i>Tursiops tra</i> Features used in S short blunt rostrum, Representative in Photographer: <u>Calculated distan</u> Final Time and D Time: <u>13:48</u> Calculated Distan Behavior and Ad	I Positio WP#:	ID: Broad horacic reg sed for Sp Frame r Trackline of Sight 43 veled: al Comm	hting Lat: -based dor ion, slate g becies ID: numbers: e: tumbers: et Lat: 0.4 ents	33.627112 Numbers (I sal fin, obvious c ray, wide flukes, 7449, 7 7421 to 74 0.4 km 33.627083 4 km	Long: Low/High/Bes rease between i light-colored pe 7464, 7465, 7468 84 Space Long:	-76.416 st): <u>30 /</u> melon and eduncle are 8, 7479, 748 cer: -76.42	5079 750 / 40 rostrum, 2a. 70 7485 0899
Actual Time and Time: <u>13:40</u> Species: <i>Tursiops tra</i> Features used in S short blunt rostrum, Representative in Photographer: <u>Calculated distan</u> Final Time and I Time: <u>13:48</u> Calculated Distar Behavior and Act Eight to nine sub-gr	I Positic WP#:	ID: Broad horacic reg sed for Sp Frame r Trackline of Sight 43 veled: al Comm	hting Lat: -based dor ion, slate g becies ID: numbers: e: tumbers: et Lat: 0.4 ents	33.627112 Numbers (I sal fin, obvious c ray, wide flukes, 7449, 7 7421 to 74 0.4 km 33.627083 4 km	Long: Low/High/Bes rease between i light-colored pe 7464, 7465, 7468 84 Space Long:	-76.416 st): <u>30 /</u> melon and eduncle are 8, 7479, 748 cer: -76.42	5079 750 / 40 rostrum, ea. 00 7485 0899
Actual Time and Time: <u>13:40</u> Species: <i>Tursiops tra</i> Features used in S short blunt rostrum, Representative in Photographer: <u>Calculated distan</u> Final Time and D Time: <u>13:48</u> Calculated Distan Behavior and Ad	I Positic WP#:	ID: Broad horacic reg sed for Sp Frame r Trackline of Sight 43 veled: al Comm	hting Lat: -based dor ion, slate g becies ID: numbers: e: tumbers: et Lat: 0.4 ents	33.627112 Numbers (I sal fin, obvious c ray, wide flukes, 7449, 7 7421 to 74 0.4 km 33.627083 4 km	Long: Low/High/Bes rease between i light-colored pe 7464, 7465, 7468 84 Space Long:	-76.416 st): <u>30 /</u> melon and eduncle are 8, 7479, 748 cer: -76.42	5079 750 / 40 rostrum, ea. 00 7485 0899
Actual Time and Time: <u>13:40</u> Species: <i>Tursiops tra</i> Features used in S short blunt rostrum, Representative in Photographer: <u>Calculated distan</u> Final Time and I Time: <u>13:48</u> Calculated Distar Behavior and Act Eight to nine sub-gr	I Positic WP#:	ID: Broad horacic reg sed for Sp Frame r Trackline of Sight 43 veled: al Comm	hting Lat: -based dor ion, slate g becies ID: numbers: e: tumbers: et Lat: 0.4 ents	33.627112 Numbers (I sal fin, obvious c ray, wide flukes, 7449, 7 7421 to 74 0.4 km 33.627083 4 km	Long: Low: Low/High/Bes rease between i light-colored pe 7464, 7465, 7468 84 Space Long: Long: L	-76.416 st): <u>30 /</u> melon and eduncle are 8, 7479, 748 cer: -76.42	5079 750 / 40 rostrum, 2a. 30 7485 0899

Thursday, May 28, 2009 Sighting $\#$ 4
Initial sighting on Track
Time: 13:58 WP#: 47 Lat: 33.694522 Long: -76.388631
Vertical Angle: 2 Horizontal Bearing in Degrees: 45 Sighting Cue: Splash
On/Off Effort: On Trackline: 6 Beaufort Sea State: 1
Observer: REH Observer side: Left
Actual Time and Position of Sighting
Time: 14:00 WP#: 48 Lat: 33.690512 Long: -76.386340
Species: Tursiops truncatusNumbers (Low/High/Best):25 / 45 / 35
Features used in Species ID: Short rostrum, borad-based dorsal fin, light-colored caudal peduncle,
slate gray individuals with blaze terminating behind dorsal fin.
Representative images used for Species ID: 722, 7423, 7524, 7554
Photographer: PBN Frame numbers: 25 / 45 / 35 Spacer: 7558
Calculated distance from Trackline: 0.8 km
Final Time and Position of Sighting
Time: 14:06 WP#: 49 Lat: 33.690322 Long: -76.385158
Calculated Distance Traveled: 0.1 km
Behavior and Additional Comments
Multiple sub-groups of about 4-6 animals, porpoising quickly.
No calves were observed
Thursday, May 28, 2009 Sighting $\#$ 5
Thursday, May 28, 2009 Sighting # 5 Initial sighting on Track
6 6
Initial sighting on Track Time: 14:41 WP#: 57 Lat: 33.757755 Long: -76.330783
Initial sighting on Track Time: 14:41 WP#: 57 Lat: 33.757755 Long: -76.330783
Initial sighting on Track Time: 14:41 WP#: 57 Lat: 33.757755 Long: -76.330783 Vertical Angle: 3 Horizontal Bearing in Degrees: 90 Sighting Cue: Splash
Initial sighting on TrackTime:14:41WP#:57Lat:33.757755Long:-76.330783Vertical Angle:3Horizontal Bearing in Degrees:90Sighting Cue:SplashOn/Off Effort:OnTrackline:7Beaufort Sea State:2Observer:PBNObserver side:Right
Initial sighting on Track Time: 14:41 WP#: 57 Lat: 33.757755 Long: -76.330783 Vertical Angle: 3 Horizontal Bearing in Degrees: 90 Sighting Cue: Splash On/Off Effort: On Trackline: 7 Beaufort Sea State: 2 Observer: PBN Observer side: Right Actual Time and Position of Sighting Image: Sea State Sea State Sea State
Initial sighting on TrackTime:14:41WP#:57Lat:33.757755Long:-76.330783Vertical Angle:3Horizontal Bearing in Degrees:90Sighting Cue:SplashOn/Off Effort:OnTrackline:7Beaufort Sea State:2Observer:PBNObserver side:RightTime: 14:43WP#:58Lat:33.756924Long:-76.335357
Initial sighting on TrackTime:14:41WP#:57Lat:33.757755Long:-76.330783Vertical Angle:3Horizontal Bearing in Degrees:90Sighting Cue:SplashOn/Off Effort:OnTrackline:7Beaufort Sea State:2Observer:PBNObserver side:RightActual Time and Position of SightingInitial SightingInitial SightingTime:14:43WP#:58Lat:33.756924Long:-76.335357Species:Tursiops truncatusNumbers (Low/High/Best):8/12/10
Initial sighting on TrackTime:14:41WP#:57Lat:33.757755Long:-76.330783Vertical Angle:3Horizontal Bearing in Degrees:90Sighting Cue:SplashOn/Off Effort:OnTrackline:7Beaufort Sea State:2Observer:PBNObserver side:RightTime: 14:43WP#:58Lat:33.756924Long:-76.335357
Initial sighting on TrackTime:14:41WP#:57Lat:33.757755Long:-76.330783Vertical Angle:3Horizontal Bearing in Degrees:90Sighting Cue:SplashOn/Off Effort:OnTrackline:7Beaufort Sea State:2Observer:PBNObserver side:RightActual Time and Position of SightingTime:14:43WP#:58Lat:33.756924Long:-76.335357Species:Tursiops truncatusNumbers (Low/High/Best):8/12/10Features used in Species ID:Light colored peduncle, robust thoracic region, blunt rostrum, broadbased dorsal fin, well defined crease between melon and rostrum.
Initial sighting on TrackTime:14:41WP#:57Lat:33.757755Long:-76.330783Vertical Angle:3Horizontal Bearing in Degrees:90Sighting Cue:SplashOn/Off Effort:OnTrackline:7Beaufort Sea State:2Observer:PBNObserver side:RightActual Time and Position of SightingTime:14:43WP#:58Lat:33.756924Long:-76.335357Species:Tursiops truncatusNumbers (Low/High/Best):8/12/10Features used in Species ID:Light colored peduncle, robust thoracic region, blunt rostrum, broad
Initial sighting on TrackTime:14:41WP#:57Lat:33.757755Long:-76.330783Vertical Angle:3Horizontal Bearing in Degrees:90Sighting Cue:SplashOn/Off Effort:OnTrackline:7Beaufort Sea State:2Observer:PBNObserver side:RightActual Time and Position of SightingTime:14:43WP#:58Lat:33.756924Long:-76.335357Species:Tursiops truncatusNumbers (Low/High/Best):8 / 12 / 10Features used in Species ID:Light colored peduncle, robust thoracic region, blunt rostrum, broadbased dorsal fin, well defined crease between melon and rostrum.Representative images used for Species ID:7570, 7575, 7581, 7582, 7583
Initial sighting on TrackTime:14:41WP#:57Lat:33.757755Long:-76.330783Vertical Angle:3Horizontal Bearing in Degrees:90Sighting Cue:SplashOn/Off Effort:OnTrackline:7Beaufort Sea State:2Observer:PBNObserver side:RightActual Time and Position of SightingTime:14:43WP#:58Lat:33.756924Long:-76.335357Species:Tursiops truncatusNumbers (Low/High/Best):8 / 12 / 10Features used in Species ID:Light colored peduncle, robust thoracic region, blunt rostrum, broadbased dorsal fin, well defined crease between melon and rostrum.Representative images used for Species ID:7570, 7575, 7581, 7582, 7583Photographer:PBNFrame numbers:7559 to 7584Spacer:Calculated distance from Trackline:0.4 km
Initial sighting on TrackTime:14:41WP#:57Lat:33.757755Long:-76.330783Vertical Angle:3Horizontal Bearing in Degrees:90Sighting Cue:SplashOn/Off Effort:OnTrackline:7Beaufort Sea State:2Observer:PBNObserver side:RightActual Time and Position of SightingTime:14:43WP#:58Lat:33.756924Long:-76.335357Species:Tursiops truncatusNumbers (Low/High/Best):8 / 12 / 10Features used in Species ID:Light colored peduncle, robust thoracic region, blunt rostrum, broadbased dorsal fin, well defined crease between melon and rostrum.Representative images used for Species ID:7570, 7575, 7581, 7582, 7583Photographer:PBNFrame numbers:7559 to 7584Spacer:Photographer:PBNFrame numbers:0.4 kmFinal Time and Position of Sighting
Initial sighting on TrackTime:14:41WP#:57Lat:33.757755Long:-76.330783Vertical Angle:3Horizontal Bearing in Degrees:90Sighting Cue:SplashOn/Off Effort:OnTrackline:7Beaufort Sea State:2Observer:PBNObserver side:RightActual Time and Position of SightingTime:14:43WP#:58Lat:33.756924Long:-76.335357Species:Tursiops truncatusNumbers (Low/High/Best):8 / 12 / 10Features used in Species ID:Light colored peduncle, robust thoracic region, blunt rostrum, broadbased dorsal fin, well defined crease between melon and rostrum.Representative images used for Species ID:7570, 7575, 7581, 7582, 7583Photographer:PBNFrame numbers:7559 to 7584Spacer:Final Time and Position of SightingTime:14:53WP#:59Lat:33.751734Long:-76.341588
Initial sighting on TrackTime:14:41WP#:57Lat:33.757755Long:-76.330783Vertical Angle:3Horizontal Bearing in Degrees:90Sighting Cue:SplashOn/Off Effort:OnTrackline:7Beaufort Sea State:2Observer:PBNObserver side:RightActual Time and Position of SightingTime:14:43WP#:58Lat:33.756924Long:-76.335357Species:Turisiops truncatusNumbers (Low/High/Best):8 / 12 / 10Features used in Species ID:Light colored peduncle, robust thoracic region, blunt rostrum, broadbased dorsal fin, well defined crease between melon and rostrum.Representative images used for Species ID:7570, 7575, 7581, 7582, 7583Photographer:PBNFrame numbers:7559 to 7584Spacer:Final Time and Position of SightingTime:14:53WP#:59Lat:33.751734Long:-76.341588Calculated Distance Traveled:0.8 km
Initial sighting on TrackTime:14:41WP#:57Lat:33.757755Long:-76.330783Vertical Angle:3Horizontal Bearing in Degrees:90Sighting Cue:SplashOn/Off Effort:OnTrackline:7Beaufort Sea State:2Observer:PBNObserver side:RightActual Time and Position of SightingTime:14:43WP#:58Lat:33.756924Long:-76.335357Species:Tursiops truncatusNumbers (Low/High/Best):8/12/10Features used in Species ID:Light colored peduncle, robust thoracic region, blunt rostrum, broadbased dorsal fin, well defined crease between melon and rostrum.Representative images used for Species ID:7570, 7575, 7581, 7582, 7583Photographer:PBNFrame numbers:7559 to 7584Spacer:Final Time and Position of SightingTime:14:53WP#:59Lat:33.751734Long:-76.341588Calculated Distance Traveled:0.8 kmBehavior and Additional Comments
Initial sighting on TrackTime:14:41WP#:57Lat:33.757755Long:-76.330783Vertical Angle:3Horizontal Bearing in Degrees:90Sighting Cue:SplashOn/Off Effort:OnTrackline:7Beaufort Sea State:2Observer:PBNObserver side:RightActual Time and Position of SightingTime:14:43WP#:58Lat:33.756924Long:-76.335357Species:Tursiops truncatusNumbers (Low/High/Best):8/12/10Features used in Species ID:Light colored peduncle, robust thoracic region, blunt rostrum, broadbased dorsal fin, well defined crease between melon and rostrum.Representative images used for Species ID:7570, 7575, 7581, 7582, 7583Photographer:PBNFrame numbers:7559 to 7584Spacer:Time:14:53WP#:59Lat:33.751734Long:-76.341588Calculated Distance Traveled:0.8 kmBehavior and Additional CommentsTwo sub-groups, one with two animals and one with 8-10, both groups swimming quickly. One animal
Initial sighting on TrackTime:14:41WP#:57Lat:33.757755Long:-76.330783Vertical Angle:3Horizontal Bearing in Degrees:90Sighting Cue:SplashOn/Off Effort:OnTrackline:7Beaufort Sea State:2Observer:PBNObserver side:RightActual Time and Position of SightingTime:14:43WP#:58Lat:33.756924Long:-76.335357Species:Tursiops truncatusNumbers (Low/High/Best):8/12/10Features used in Species ID:Light colored peduncle, robust thoracic region, blunt rostrum, broadbased dorsal fin, well defined crease between melon and rostrum.Representative images used for Species ID:7570, 7575, 7581, 7582, 7583Photographer:PBNFrame numbers:7559 to 7584Spacer:Final Time and Position of SightingTime:14:53WP#:59Lat:33.751734Long:-76.341588Calculated Distance Traveled:0.8 kmBehavior and Additional Comments

30 May 2009 Sighting $\#$ 1
Initial sighting on Track
Time: 14:19 WP#: 37 Lat: 33.703545 Long: -76.255636
Vertical Angle: 2 Horizontal Bearing in Degrees: 90 Sighting Cue: Body
On/Off Effort: On Trackline: 7 Beaufort Sea State: 1
Observer: RJM Observer side: Right
Actual Time and Position of Sighting
Time: 14:29 WP#: 39 Lat: 33.711527 Long: -76.255299
Species:Tursiops truncatus Numbers (Low/High/Best): 3/4/4
Features used in Species ID: Animals displayed robust body, dark dorsal cape, blaze trailing
behind dorsal fin, compact rostrum, white coloration on caudal peduncle
Representative images used for Species ID: 7609, 7602-7624, 7652, 7654, 7655, 7657
Photographer: RJM Frame numbers: 7606-7657 Spacer: 7658
Calculated distance from Trackline: 0.9 km
Final Time and Position of Sighting
Time: 14:44 WP#: 40 Lat: 33.722278 Long: -76.257567
Calculated Distance Traveled: 1.2 km
Behavior and Additional Comments
Individuals were spaced widely apart and traveling at 'normal' speeds.
Nie estres users absorried
No calves were observed.
30 May 2009 Sighting $\#$ 2
30 May 2009 Sighting # 2
Initial sighting on Track
Initial sighting on Track Time: 15:02 WP#: 46 Lat: 34.080650 Long: -76.750043
Initial sighting on TrackTime:15:02WP#:46Lat:34.080650Long:-76.750043Vertical Angle:2Horizontal Bearing in Degrees:60Sighting Cue:Body
Initial sighting on TrackTime:15:02WP#:46Lat:34.080650Long:-76.750043Vertical Angle:2Horizontal Bearing in Degrees:60Sighting Cue:Body
Initial sighting on Track Time: 15:02 WP#: 46 Lat: 34.080650 Long: -76.750043 Vertical Angle: 2 Horizontal Bearing in Degrees: 60 Sighting Cue: Body On/Off Effort: On Trackline: 7 Beaufort Sea State: 1 Observer: RJM Observer side: Right
Initial sighting on Track Time: 15:02 WP#: 46 Lat: 34.080650 Long: -76.750043 Vertical Angle: 2 Horizontal Bearing in Degrees: 60 Sighting Cue: Body On/Off Effort: On Trackline: 7 Beaufort Sea State: 1 Observer: RJM Observer side: Right
Initial sighting on TrackTime:15:02WP#:46Lat:34.080650Long:-76.750043Vertical Angle:2Horizontal Bearing in Degrees:60Sighting Cue:BodyOn/Off Effort:OnTrackline:7Beaufort Sea State:1Observer:RJMObserver side:RightActual Time and Position of SightingTime:15:10WP#:47Lat:34.075319Long:-76.745905
Initial sighting on Track Time: 15:02 WP#: 46 Lat: 34.080650 Long: -76.750043 Vertical Angle: 2 Horizontal Bearing in Degrees: 60 Sighting Cue: Body On/Off Effort: On Trackline: 7 Beaufort Sea State: 1 Observer: RJM Observer side: Right
Initial sighting on TrackTime:15:02WP#:46Lat:34.080650Long:-76.750043Vertical Angle:2Horizontal Bearing in Degrees:60Sighting Cue:BodyOn/Off Effort:OnTrackline:7Beaufort Sea State:1Observer:RJMObserver side:RightTime: 15:10WP#:47Lat:34.075319Long:-76.745905Species:Unidentified DelphinidNumbers (Low/High/Best):1/1/1
Initial sighting on TrackTime:15:02WP#:46Lat:34.080650Long:-76.750043Vertical Angle:2Horizontal Bearing in Degrees:60Sighting Cue:BodyOn/Off Effort:OnTrackline:7Beaufort Sea State:1Observer:RJMObserver side:RightActual Time and Position of SightingTime:15:10WP#:47Lat:34.075319Long:-76.745905Species:Unidentified DelphinidNumbers (Low/High/Best):1/1/1Features used in Species ID:Due to evasive behavior of animals and short time of encounter,
Initial sighting on TrackTime:15:02WP#:46Lat:34.080650Long:-76.750043Vertical Angle:2Horizontal Bearing in Degrees:60Sighting Cue:BodyOn/Off Effort:OnTrackline:7Beaufort Sea State:1Observer:RJMObserver side:RightActual Time and Position of SightingTime:15:10WP#:47Lat:34.075319Long:-76.745905Species:Unidentified DelphinidNumbers (Low/High/Best):1/1/1Features used in Species ID:Due to evasive behavior of animals and short time of encounter,species-identifying images were not obtained
Initial sighting on TrackTime:15:02WP#:46Lat:34.080650Long:-76.750043Vertical Angle:2Horizontal Bearing in Degrees:60Sighting Cue:BodyOn/Off Effort:OnTrackline:7Beaufort Sea State:1Observer:RJMObserver side:RightActual Time and Position of SightingTime:15:10WP#:47Lat:34.075319Long:-76.745905Species:Unidentified DelphinidNumbers (Low/High/Best):1/1/1Features used in Species ID:Due to evasive behavior of animals and short time of encounter,species-identifying images were not obtainedRepresentative images used for Species ID:7677
Initial sighting on TrackTime:15:02WP#:46Lat:34.080650Long:-76.750043Vertical Angle:2Horizontal Bearing in Degrees:60Sighting Cue:BodyOn/Off Effort:OnTrackline:7Beaufort Sea State:1Observer:RJMObserver side:RightActual Time and Position of SightingTime:15:10WP#:47Lat:34.075319Long:-76.745905Species:Unidentified DelphinidNumbers (Low/High/Best):1/1/1Features used in Species ID:Due to evasive behavior of animals and short time of encounter,species-identifying images were not obtainedRepresentative images used for Species ID:7677Photographer:RJMFrame numbers:7659-7678Spacer:7679
Initial sighting on TrackTime:15:02WP#:46Lat:34.080650Long:-76.750043Vertical Angle:2Horizontal Bearing in Degrees:60Sighting Cue:BodyOn/Off Effort:OnTrackline:7Beaufort Sea State:1Observer:RJMObserver side:RightActual Time and Position of SightingTime:15:10WP#:47Lat:34.075319Long:-76.745905Species:Unidentified DelphinidNumbers (Low/High/Best):1/1/1Features used in Species ID:Due to evasive behavior of animals and short time of encounter,species-identifying images were not obtainedRepresentative images used for Species ID:7677Photographer:RJMFrame numbers:7659-7678Spacer:7679Calculated distance from Trackline:0.8 km
Initial sighting on Track Time: 15:02 WP#: 46 Lat: 34.080650 Long: -76.750043 Vertical Angle: 2 Horizontal Bearing in Degrees: 60 Sighting Cue: Body On/Off Effort: On Trackline: 7 Beaufort Sea State: 1 Observer: RJM Observer side: Right 1 Actual Time and Position of Sighting Time: 15:10 WP#: 47 Lat: 34.075319 Long: -76.745905 Species: Unidentified Delphinid Numbers (Low/High/Best): 1/1/1 Features used in Species ID: Due to evasive behavior of animals and short time of encounter, species-identifying images were not obtained Representative images used for Species ID: 7677 Photographer: RJM Frame numbers: 7659-7678 Spacer: 7679 Calculated distance from Trackline: 0.8 km M M State: 7679
Initial sighting on TrackTime:15:02WP#:46Lat:34.080650Long:-76.750043Vertical Angle:2Horizontal Bearing in Degrees:60Sighting Cue:BodyOn/Off Effort:OnTrackline:7Beaufort Sea State:1Observer:RJMObserver side:RightActual Time and Position of SightingTime:15:10WP#:47Lat:34.075319Long:-76.745905Species:Unidentified DelphinidNumbers (Low/High/Best):1/1/1Features used in Species ID:Due to evasive behavior of animals and short time of encounter,species-identifying images were not obtainedRepresentative images used for Species ID:7677Photographer:RJMFrame numbers:7659-7678Spacer:7679Calculated distance from Trackline:0.8 kmFinal Time and Position of SightingTime:15:18WP#:48Lat:34.063018Long:-76.747865Calculated Distance Traveled:1.4 km </td
Initial sighting on TrackTime:15:02WP#:46Lat:34.080650Long:-76.750043Vertical Angle:2Horizontal Bearing in Degrees:60Sighting Cue:BodyOn/Off Effort:OnTrackline:7Beaufort Sea State:1Observer:RJMObserver side:RightActual Time and Position of SightingTime:15:10WP#:47Lat:34.075319Long:-76.745905Species:Unidentified DelphinidNumbers (Low/High/Best):1/1/1Features used in Species ID:Due to evasive behavior of animals and short time of encounter,species-identifying images were not obtainedRepresentative images used for Species ID:7677Photographer:RJMFrame numbers:7659-7678Spacer:7679Calculated distance from Trackline:0.8 kmTime:15:18WP#:48Lat:34.063018Long:-76.747865Behavior and Additional Comments
Initial sighting on TrackTime:15:02WP#:46Lat:34.080650Long:-76.750043Vertical Angle:2Horizontal Bearing in Degrees:60Sighting Cue:BodyOn/Off Effort:OnTrackline:7Beaufort Sea State:1Observer:RJMObserver side:RightActual Time and Position of SightingTime:15:10WP#:47Lat:34.075319Long:-76.745905Species:Unidentified DelphinidNumbers (Low/High/Best):1/1/1Features used in Species ID:Due to evasive behavior of animals and short time of encounter,species-identifying images were not obtainedRepresentative images used for Species ID:7677Photographer:RJMFrame numbers:7659-7678Spacer:7679Calculated distance from Trackline:0.8 kmFinal Time and Position of SightingTime:15:18WP#:48Lat:34.063018Long:-76.747865Calculated Distance Traveled:1.4 km </td

No calves were observed.

Saturday, May 30, 2009 Sighting $\#$ 3
Initial sighting on Track
Time: 15:31 WP#: 53 Lat: 33.878143 Long: -76.615686
Vertical Angle: <u>1</u> Horizontal Bearing in Degrees: <u>50</u> Sighting Cue: <u>Body</u>
On/Off Effort: On Trackline: 6 Beaufort Sea State: 1
Observer: HJF Observer side: Left
Actual Time and Position of Sighting
Time: 15:36 WP#: 54 Lat: 33.885123 Long: -76.611188
Species:Tursiops truncatus Numbers (Low/High/Best): 3/3/3
Features used in Species ID: Animals displayed a blunt rostrum, robust dorsal fin, and a shoulder
blaze trailing behind dorsal fin
Representative images used for Species ID:
Photographer: RJM Frame numbers: 7680 - 7702 Spacer: 7703
Calculated distance from Trackline: 0.9 km
Final Time and Position of Sighting
Time: 15:42 WP#: 55 Lat: 33.893453 Long: -76.614049
Calculated Distance Traveled: 1.0 km
Behavior and Additional Comments
Three individuals were traveling side by side.
No calves were observed.
31 May 2009 Sighting # 1 Initial sighting on Track
31 May 2009 Sighting # 1 Initial sighting on Track Time: 9:46 WP#: 22 Lat: 33.986694 Long: -76.497497
31 May 2009 Sighting # 1 Initial sighting on Track Time: 9:46 WP#: 22 Lat: 33.986694 Long: -76.497497 Vertical Angle: 3 Horizontal Bearing in Degrees: 100 Sighting Cue: Splash
31 May 2009 Sighting # 1 Initial sighting on Track Time: 9:46 WP#: 22 Lat: 33.986694 Long: -76.497497 Vertical Angle: 3 Horizontal Bearing in Degrees: 100 Sighting Cue: Splash On/Off Effort: On Trackline: 8 Beaufort Sea State: 2
31 May 2009 Sighting # 1 Initial sighting on Track Time: 9:46 WP#: 22 Lat: 33.986694 Long: -76.497497 Vertical Angle: 3 Horizontal Bearing in Degrees: 100 Sighting Cue: Splash
31 May 2009 Sighting # 1 Initial sighting on Track Time: 9:46 WP#: 22 Lat: 33.986694 Long: -76.497497 Vertical Angle: 3 Horizontal Bearing in Degrees: 100 Sighting Cue: Splash On/Off Effort: On Trackline: 8 Beaufort Sea State: 2 Observer: REH Observer side: Right
31 May 2009 Sighting # 1 Initial sighting on Track Time: 9:46 WP#: 22 Lat: 33.986694 Long: -76.497497 Vertical Angle: 3 Horizontal Bearing in Degrees: 100 Sighting Cue: Splash On/Off Effort: On Trackline: 8 Beaufort Sea State: 2 Observer: REH Observer side: Right Actual Time and Position of Sighting Time: 9:47 WP#: 23 Lat: 33.984991 Long: -76.505104
31 May 2009 Sighting # 1 Initial sighting on Track Time: 9:46 WP#: 22 Lat: 33.986694 Long: -76.497497 Vertical Angle: 3 Horizontal Bearing in Degrees: 100 Sighting Cue: Splash On/Off Effort: On Trackline: 8 Beaufort Sea State: 2 Observer: REH Observer side: Right Actual Time and Position of Sighting Time: 9:47 WP#: 23 Lat: 33.984991 Long: -76.505104 Species: Tursiops truncatus Numbers (Low/High/Best): 10/10/10
31 May 2009 Sighting # 1 Initial sighting on Track Time: 9:46 WP#: 22 Lat: 33.986694 Long: -76.497497 Vertical Angle: 3 Horizontal Bearing in Degrees: 100 Sighting Cue: Splash On/Off Effort: On Trackline: 8 Beaufort Sea State: 2 Observer: REH Observer side: Right 2 Actual Time and Position of Sighting Time: 9:47 WP#: 23 Lat: 33.984991 Long: -76.505104 Species: Tursiops truncatus Numbers (Low/High/Best): 10/10/10 Features used in Species ID: Short rostrum, broad-based dorsal fin, uniform gray coloration, broad
31 May 2009 Sighting # 1 Initial sighting on Track Time: 9:46 WP#: 22 Lat: 33.986694 Long: -76.497497 Vertical Angle: 3 Horizontal Bearing in Degrees: 100 Sighting Cue: Splash On/Off Effort: On Trackline: 8 Beaufort Sea State: 2 Observer: REH Observer side: Right Actual Time and Position of Sighting Time: 9:47 WP#: 23 Lat: 33.984991 Long: -76.505104 Species: Tursiops truncatus Numbers (Low/High/Best): 10/10/10 Features used in Species ID: Short rostrum, broad-based dorsal fin, uniform gray coloration, broad flukes, light-colored peduncles Short rostrum, broad-based dorsal fin, uniform gray coloration, broad
31 May 2009 Sighting # 1 Initial sighting on Track Time: 9:46 WP#: 22 Lat: 33.986694 Long: -76.497497 Vertical Angle: 3 Horizontal Bearing in Degrees: 100 Sighting Cue: Splash On/Off Effort: On Trackline: 8 Beaufort Sea State: 2 Observer: REH Observer side: Right Actual Time and Position of Sighting Time: 9:47 WP#: 23 Lat: 33.984991 Long: -76.505104 Species: Tursiops truncatus Numbers (Low/High/Best): 10/10/10 Features used in Species ID: Short rostrum, broad-based dorsal fin, uniform gray coloration, broad flukes, light-colored peduncles Representative images used for Species ID: 7712,7727,7730,7748,7753,7795,7798,7813,15,16
31 May 2009 Sighting # 1 Initial sighting on Track Time: 9:46 WP#: 22 Lat: 33.986694 Long: -76.497497 Vertical Angle: 3 Horizontal Bearing in Degrees: 100 Sighting Cue: Splash On/Off Effort: On Trackline: 8 Beaufort Sea State: 2 Observer: REH Observer side: Right 1 Actual Time and Position of Sighting Time: 9:47 WP#: 23 Lat: 33.984991 Long: -76.505104 Species: Tursiops truncatus Numbers (Low/High/Best): 10/10/10 Features used in Species ID: Short rostrum, broad-based dorsal fin, uniform gray coloration, broad flukes, light-colored peduncles Representative images used for Species ID: 7712,7727,7730,7748,7753,7795,7798,7813,15,16 Photographer: REH Frame numbers: 7704 - 7817 Spacer: 7818 and 7819
31 May 2009 Sighting # 1 Initial sighting on Track Time: 9:46 WP#: 22 Lat: 33.986694 Long: -76.497497 Vertical Angle: 3 Horizontal Bearing in Degrees: 100 Sighting Cue: Splash On/Off Effort: On Trackline: 8 Beaufort Sea State: 2 Observer: REH Observer side: Right 2 Actual Time and Position of Sighting Time: 9:47 WP#: 23 Lat: 33.984991 Long: -76.505104 Species: Tursiops truncatus Numbers (Low/High/Best): 10/10/10 Features used in Species ID: Short rostrum, broad-based dorsal fin, uniform gray coloration, broad flukes, light-colored peduncles Representative images used for Species ID: 7712,7727,7730,7748,7753,7795,7798,7813,15,16 Photographer: REH Frame numbers: 7704 - 7817 Spacer: 7818 and 7819 Calculated distance from Trackline: 0.7 km 0.7 km 0.7 km
31 May 2009 Sighting # 1 Initial sighting on Track Time: 9:46 WP#: 22 Lat: 33.986694 Long: -76.497497 Vertical Angle: 3 Horizontal Bearing in Degrees: 100 Sighting Cue: Splash On/Off Effort: On Trackline: 8 Beaufort Sea State: 2 Observer: REH Observer side: Right Actual Time and Position of Sighting Time: 9:47 WP#: 23 Lat: 33.984991 Long: -76.505104 Species: Tursiops truncatus Numbers (Low/High/Best): 10/10/10 Features used in Species ID: Short rostrum, broad-based dorsal fin, uniform gray coloration, broad flukes, light-colored peduncles Representative images used for Species ID: 7712,7727,7730,7748,7753,7795,7798,7813,15,16 Photographer: REH Frame numbers: 7704 - 7817 Spacer: 7818 and 7819 Calculated distance from Trackline: 0.7 km 0.7 km 0.7 km
31 May 2009 Sighting # 1 Initial sighting on Track Time: 9:46 WP#: 22 Lat: 33.986694 Long: 76.497497 Vertical Angle: 3 Horizontal Bearing in Degrees: 100 Sighting Cue: Splash On/Off Effort: On Trackline: 8 Beaufort Sea State: 2 Observer: REH Observer side: Right Actual Time and Position of Sighting Time: 9:47 WP#: 23 Lat: 33.984991 Long: -76.505104 Species: Tursiops truncatus Numbers (Low/High/Best): 10/10/10 Features used in Species ID: Short rostrum, broad-based dorsal fin, uniform gray coloration, broad flukes, light-colored peduncles Representative images used for Species ID: 7712,7727,7730,7748,7753,7795,7798,7813,15,16 Photographer: REH Frame numbers: 7704 - 7817 Spacer: 7818 and 7819 Calculated distance from Trackline: 0.7 km 0.7 km 10/14 WP#: 24 Lat: 33.963670 Long: -76.518260
31 May 2009 Sighting # 1 Initial sighting on Track Time: 9:46 WP#: 22 Lat: 33.986694 Long: -76.497497 Vertical Angle: 3 Horizontal Bearing in Degrees: 100 Sighting Cue: Splash On/Off Effort: On Trackline: 8 Beaufort Sea State: 2 Observer: REH Observer side: Right Right Actual Time and Position of Sighting Time: 9:47 WP#: 23 Lat: 33.984991 Long: -76.505104 Species: Tursiops truncatus Numbers (Low/High/Best): 10/10/10 Features used in Species ID: Short rostrum, broad-based dorsal fin, uniform gray coloration, broad flukes, light-colored peduncles Representative images used for Species ID: 7712,7727,7730,7748,7753,7795,7798,7813,15,16 Photographer: REH Frame numbers: 7704 - 7817 Calculated distance from Trackline: 0.7 km Final Time and Position of Sighting 10.7 km Time: 10:14 WP#: 24 Lat: 33.963670 Long: -76.518260 Calculated Dista
31 May 2009 Sighting # 1 Initial sighting on Track Time: 9:46 WP#: 22 Lat: 33.986694 Long: -76.497497 Vertical Angle: 3 Horizontal Bearing in Degrees: 100 Sighting Cue: Splash On/Off Effort: On Trackline: 8 Beaufort Sea State: 2 Observer: REH Observer side: Right Actual Time and Position of Sighting Time: 9:47 WP#: 23 Lat: 33.984991 Long: -76.505104 Species: Tursiops truncatus Numbers (Low/High/Best): 10/10/10 Features used in Species ID: Short rostrum, broad-based dorsal fin, uniform gray coloration, broad fukes, light-colored peduncles Numbers (Low/High/Best): 10/10/10 Representative images used for Species ID: 7712,7727,7730,7748,7753,7795,7798,7813,15,16 Photographer: REH Frame numbers: 7704 - 7817 Spacer: 7818 and 7819 Calculated distance from Trackline: 0.7 km 0.7 km Final Time and Position of Sighting Time: 10:14 WP#:
31 May 2009 Sighting # 1 Initial sighting on Track Time: 9:46 WP#: 22 Lat: 33.986694 Long: -76.497497 Vertical Angle: 3 Horizontal Bearing in Degrees: 100 Sighting Cue: Splash On/Off Effort: On Trackline: 8 Beaufort Sea State: 2 Observer: REH Observer side: Right Actual Time and Position of Sighting Time: 9:47 WP#: 23 Lat: 33.984991 Long: -76.505104 Species: Tursiops truncatus Numbers (Low/High/Best): 10/10/10 Features used in Species ID: Short rostrum, broad-based dorsal fin, uniform gray coloration, broad flukes, light-colored peduncles Representative images used for Species ID: 7712,7727,7730,7748,7753,7795,7798,7813,15,16 Photographer: REH Frame numbers: 7704 - 7817 Spacer: 7818 and 7819 Calculated distance from Trackline: 0.7 km 0.7 km 0.7 km 0.7 km Behavior and Additional Comments Group loosely packed, traveling at a moderate rate of speed, fairly good size, light-colored p
31 May 2009 Sighting # 1 Initial sighting on Track Time: 9:46 WP#: 22 Lat: 33.986694 Long: -76.497497 Vertical Angle: 3 Horizontal Bearing in Degrees: 100 Sighting Cue: Splash On/Off Effort: On Trackline: 8 Beaufort Sea State: 2 Observer: REH Observer side: Right Actual Time and Position of Sighting Time: 9:47 WP#: 23 Lat: 33.984991 Long: -76.505104 Species: Tursiops truncatus Numbers (Low/High/Best): 10/10/10 Features used in Species ID: Short rostrum, broad-based dorsal fin, uniform gray coloration, broad fukes, light-colored peduncles Numbers (Low/High/Best): 10/10/10 Representative images used for Species ID: 7712,7727,7730,7748,7753,7795,7798,7813,15,16 Photographer: REH Frame numbers: 7704 - 7817 Spacer: 7818 and 7819 Calculated distance from Trackline: 0.7 km 0.7 km Final Time and Position of Sighting Time: 10:14 WP#:

Sunday, May 31, 2009 ${ m Sig}$	hting # 2
Initial sighting on Track	-
Time: 11:07 WP#: 41 Lat:	33.698041 Long: -76.646557
Vertical Angle: <u>3</u> Horizontal Bearing	ng in Degrees: <u>100</u> Sighting Cue: Splash
On/Off Effort: On Trackline:	4 Beaufort Sea State: 2
Observer: REH Observer si	de: Right
Actual Time and Position of Sighting	
Time: 11:08 WP#: 42 Lat:	33.694609 Long: -76.657794
Species:Tursiops truncatus	Numbers (Low/High/Best): <u>8/10/9</u>
	proad-based dorsal fin, uniform gray coloration with
a shoulder blaze trailing behind dorsal fin, light-co	
Representative images used for Species ID	
Photographer: <u>REH</u> Frame numbers:	1
Calculated distance from Trackline:	1.1 km
Final Time and Position of Sighting	
Time: <u>11:36</u> WP#: <u>43</u> Lat:	33.715870 Long: <u>-76.657162</u>
Calculated Distance Traveled: 2	.4 km
Behavior and Additional Comments	
Two or three sub-groups of animals initially seen,	after circling more animals joined the group which
then fanned out into pairs or single animals, spen	ding time below the surface but surfacing frequently,
traveling slowly.	
	No calves were observed.
31 May 2009 Sig Initial sighting on Track	
31 May 2009 Sig Initial sighting on Track Time: <u>11:43</u> WP#: <u>45</u> Lat:	hting # 3 33.594028 Long: -76.530503
31 May 2009 Sig Initial sighting on Track Time: <u>11:43</u> WP#: <u>45</u> Lat: Vertical Angle: <u>3</u> Horizontal Bearing	Shting # 3 33.594028 Long: -76.530503 ng in Degrees: 100 Sighting Cue: Splash
31 May 2009 Sig Initial sighting on Track Time: <u>11:43</u> WP#: <u>45</u> Lat: <u></u> Vertical Angle: <u>3</u> Horizontal Bearin On/Off Effort: <u>On</u> Trackline:	Shting # 3 33.594028 Long:
31 May 2009 Sig Initial sighting on Track Time: <u>11:43</u> WP#: <u>45</u> Lat: Vertical Angle: <u>3</u> Horizontal Bearing	Shting # 3 33.594028 Long:
31 May 2009 Sig Initial sighting on Track Time: <u>11:43</u> WP#: <u>45</u> Lat: <u></u> Vertical Angle: <u>3</u> Horizontal Bearin On/Off Effort: <u>On</u> Trackline:	Shting # 3 33.594028 Long:
31 May 2009 Sig Initial sighting on Track Time: <u>11:43</u> WP#: <u>45</u> Lat: Vertical Angle: <u>3</u> Horizontal Bearin On/Off Effort: <u>On</u> Trackline: Observer: <u>REH</u> Observer signal	33.594028 Long:
31 May 2009 Sig Initial sighting on Track Time: <u>11:43</u> WP#: <u>45</u> Lat: <u></u> Vertical Angle: <u>3</u> Horizontal Bearin On/Off Effort: <u>On</u> Trackline: <u></u> Observer: <u>REH</u> Observer si Actual Time and Position of Sighting	33.594028 Long:
31 May 2009 Sig Initial sighting on Track Time: 11:43 WP#: 45 Lat:	33.594028 Long: -76.530503 ng in Degrees: 100 Sighting Cue: Splash 4 Beaufort Sea State: 1 ide: Right 33.590568 Long: -76.505697 Numbers (Low/High/Best): 12/18/15
31 May 2009 Sig Initial sighting on Track Time: 11:43 WP#: 45 Lat:	Shting # 3 33.594028 Long: -76.530503 ng in Degrees: 100 Sighting Cue: Splash 4 Beaufort Sea State: 1 ide: Right 33.590568 Long: -76.505697 Numbers (Low/High/Best): 12/18/15 eduncle, short rostrum, uniform gray coloration, ulder blaze terminating behind dorsal fin
31 May 2009 Sig Initial sighting on Track Time: 11:43 WP#: 45 Lat:	Shting # 3 33.594028 Long:
31 May 2009 Sig Initial sighting on Track Time: 11:43 WP#: 45 Lat:	thing # 3 33.594028 Long: -76.530503 ng in Degrees: 100 Sighting Cue: Splash 4 Beaufort Sea State: 1 ide: Right 1 33.590568 Long: -76.505697 Numbers (Low/High/Best): 12/18/15 eduncle, short rostrum, uniform gray coloration, ulder blaze terminating behind dorsal fin : 7839, 7896, 7899, 7921, 7922, 7923, 7933, 7935 7887 - 7935 Spacer: 7936
31 May 2009 Sig Initial sighting on Track Time: 11:43 WP#: 45 Lat:	thing # 333.594028Long: -76.530503ng in Degrees:1004Beaufort Sea State:4Beaufort Sea State:11ide:Right33.590568Long: -76.505697Numbers (Low/High/Best):12/18/15eduncle, short rostrum, uniform gray coloration,ulder blaze terminating behind dorsal fin:7839, 7896, 7899, 7921, 7922, 7923, 7933, 7935
31 May 2009 Sig Initial sighting on Track Time: 11:43 WP#: 45 Lat:	thing # 3 33.594028 Long: -76.530503 ng in Degrees: 100 Sighting Cue: Splash 4 Beaufort Sea State: 1 ide: Right 1 33.590568 Long: -76.505697 Numbers (Low/High/Best): 12/18/15 eduncle, short rostrum, uniform gray coloration, ulder blaze terminating behind dorsal fin : 7839, 7896, 7899, 7921, 7922, 7923, 7933, 7935 7887 - 7935 Spacer: 7936
31 May 2009 Sig Initial sighting on Track Time: 11:43 WP#: 45 Lat:	thing # 3 33.594028 Long: -76.530503 ng in Degrees: 100 Sighting Cue: Splash 4 Beaufort Sea State: 1 ide: Right 1 33.590568 Long: -76.505697 Numbers (Low/High/Best): 12/18/15 eduncle, short rostrum, uniform gray coloration, ulder blaze terminating behind dorsal fin : 7839, 7896, 7899, 7921, 7922, 7923, 7933, 7935 7887 - 7935 Spacer: 7936
31 May 2009 Sig Initial sighting on Track Time: 11:43 WP#: 45 Lat:	33.594028 Long: -76.530503 ng in Degrees: 100 Sighting Cue: Splash 4 Beaufort Sea State: 1 33.590568 Long: -76.505697 Numbers (Low/High/Best): 12/18/15 eduncle, short rostrum, uniform gray coloration, ulder blaze terminating behind dorsal fin : 7839, 7896, 7899, 7921, 7922, 7923, 7933, 7935 7887 - 7935 Spacer: 7936 2.3 km
31 May 2009 Sig Initial sighting on Track Time: 11:43 WP#: 45 Lat:	33.594028 Long: -76.530503 ng in Degrees: 100 Sighting Cue: Splash 4 Beaufort Sea State: 1 ide: Right 1 33.590568 Long: -76.505697 Numbers (Low/High/Best): 12/18/15 eduncle, short rostrum, uniform gray coloration, 1 ulder blaze terminating behind dorsal fin 1 : 7839, 7896, 7899, 7921, 7922, 7923, 7933, 7935 7887 - 7935 Spacer: 7936 2.3 km 33.590568 Long: -76.505697
31 May 2009 Sig Initial sighting on Track Time: 11:43 WP#: 45 Lat:	33.594028 Long: -76.530503 ng in Degrees: 100 Sighting Cue: Splash 4 Beaufort Sea State: 1 ide: Right 1 33.590568 Long: -76.505697 Numbers (Low/High/Best): 12/18/15 eduncle, short rostrum, uniform gray coloration, 1 ulder blaze terminating behind dorsal fin 1 : 7839, 7896, 7899, 7921, 7922, 7923, 7933, 7935 7887 - 7935 Spacer: 7936 2.3 km 33.590568 Long: -76.505697
31 May 2009 Sig Initial sighting on Track Time: 11:43 WP#: 45 Lat:	thing # 333.594028Long:
31 May 2009 Sig Initial sighting on Track Time: 11:43 WP#: 45 Lat:	thing # 333.594028Long:

Monday, June 1, 2009 Sigh	ting # 1	
Initial sighting on Track	-	
Time: 10:02 WP#: 6 Lat:	33.821909 Long: -76.687	911
Vertical Angle: <u>1</u> Horizontal Bearing	5	Body
On/Off Effort: On Trackline:	5 Beaufort Sea State:	2
Observer: PBN Observer side	Right	
Actual Time and Position of Sighting		
Time: 10:05 WP#: 7 Lat:	33.821909 Long: -76.687	911
Species: Tursiops truncatus		/3/3
Features used in Species ID: Stubby rostrum, re		n,
light caudal peduncle area		
Representative images used for Species ID:	7953, 7962	
Photographer: <u>PBN</u> Frame numbers: _	Spaces:	971
Calculated distance from Trackline:	0.9 km	
Final Time and Position of Sighting		
Time: N/A WP#: N/A Lat:	N/A Long: N/A	L Contraction of the second se
Calculated Distance Traveled: NA	A	
Behavior and Additional Comments		
Animals were originally traveling leisurely, but then	displayed possible avoidance behaviors, b	ecoming
more evasive, and diving as we circled over them. E	vasive behavior continued throughout sigh	nting and
animals were not relocated for a final position.		
	No calves were obse	rved.
Monday, June 1, 2009 Sigh	ting # 2	
Initial sighting on Track		
Time: 10:52 WP#: 17 Lat:	34.055790 Long: -76.723	429
Vertical Angle: 2 Horizontal Bearing		Body
On/Off Effort: Trackline:		1
Observer: <u>WEM</u> Observer side	e: Right	
Actual Time and Position of Sighting		
Time: 10:57 WP#: 18 Lat:	34.064991 Long: -76.736	528
Species:Stenella frontalis	$N_{\rm I} = 1$ (I /II' 1/D ()	/3/3
Features used in Species ID: White rostrum tip	lighter blaze below dorsal fin, fusiform bo	dy
shape with rapidly - narrowing peduncle		
Representative images used for Species ID:	8014, 8015, 8020, 8025	
Photographer: <u>PBN</u> Frame numbers: _	••••••••	041
Calculated distance from Trackline:	1.6 km	
Final Time and Position of Sighting		
Time: <u>11:02</u> WP#: <u>19</u> Lat:	34.06864 Long: -76.721	988
Calculated Distance Traveled: 1.4	km	
Behavior and Additional Comments		
Animals were traveling leisurely at the surface, and	aking nearly vertical dives from the surface	e.
	Calves were observed	

	Monday	/, June 1, 20	⁰⁹ Sight	ing # 3			
Initial sighting o	n Trac	k	-	-			
Time: <u>11:03</u>			at:	34.045533	Long:	-76.709	9924
Vertical Angle:	2	Horizontal	Bearing	in Degrees:	0	ing Cue:	
On/Off Effort:	On	Track	cline:	7	Beaufort Sea	a State:	1
Observer: PB	N	Obse	rver side	Right			
Actual Time and	Positi	on of Sighti	ng				
Time: 11:05			-	34053559	Long:	-76.718	3352
Species:Stenella fro	-				Low/High/Be		6/8/7
Features used in S	Species	ID: White ro	strum, bla	ze below dorsa	al fin, alternatin	g light and o	dark
bands starting at ros							
Representative im	ages us	sed for Spec	ies ID:		8043, 8056, 8	072	
Photographer:	PBN	Frame nu	mbers:	8042 - 809	91 Spa	icer: 8	3092
Calculated distand	ce from	Trackline:		1.2 km			
Final Time and I	Positior	ı of Sightin	g				
Time: 11:06		-	-	34.049906	Long:	-76.714	4795
Calculated Distan	-						
Behavior and Ad					-		
Two distinct groups				of 4 animals ar	nd the second w	vith at least	2
individuals.	00501700	a, one with a l	Inninani			intil at icast	
					No calve	s were obse	rved
					ito carre		
Initial sighting o		/, June 1, 20 k	09 Sight	ing # 4			
	n Trac	K	U	ing # 4 33.957429		-76.453	
Initial sighting of Time: <u>11:39</u> Vertical Angle:	n Trac WP#:	k 34 L	.at:	33.957429	Long: 90 Sight	-76.453 ing Cue: _	3764 Body
Initial sighting of Time: <u>11:39</u> Vertical Angle: <u></u> On/Off Effort:	n Trac WP#: 3 On	k <u>34</u> L Horizontal Tracl	at: Bearing cline:	33.957429 in Degrees:8	Long:	-76.453 ing Cue: _	3764 Body
Initial sighting of Time: <u>11:39</u> Vertical Angle:	n Trac WP#: 3 On	k <u>34</u> L Horizontal Tracl	at: Bearing cline:	33.957429 in Degrees:	Long: 90 Sight	-76.453 ing Cue: _	3764 Body
Initial sighting of Time: <u>11:39</u> Vertical Angle: <u></u> On/Off Effort:	n Trac WP#: 3 On N	k <u>34</u> L Horizontal Tracl Obse	at: Bearing cline: erver side	33.957429 in Degrees:8	Long: 90 Sight	-76.453 ing Cue: _	3764 Body
Initial sighting of Time: <u>11:39</u> Vertical Angle: <u></u> On/Off Effort: <u></u> Observer: <u>PB</u> Actual Time and	n Trac WP#: <u>3</u> On N Positie	k 34 L Horizontal Track Obse on of Sighti	at: Bearing kline: rver side	33.957429 in Degrees: 8 :: Right	Long: 90 Sight Beaufort Sea	-76.453 ing Cue: _	3764 Body 2
Initial sighting of Time: 11:39 Vertical Angle: On/Off Effort: Observer: PB Actual Time and Time: Time: 11:42 Species: Tursiops true	n Trac WP#:] 3 On N Positio WP#:]	k 34 L Horizontal Track Obse on of Sighti 35 L	at: Bearing cline: erver side ang at:	33.957429 in Degrees: 8 :: Right 33.964068 Numbers (I	Long: 90 Sight Beaufort Sea Long: Low/High/Be	-76.453 ing Cue: _ a State: -76.450 st):2	3764 Body 2 0177
Initial sighting of Time: 11:39 Vertical Angle: On/Off Effort: Observer: PB Actual Time and Time: Time: 11:42 Species: Tursiops true Features used in S Sectored in S	n Trac WP#: <u>3</u> On N Positie WP#: Species	k <u>34</u> L Horizontal Track Obse on of Sighti <u>35</u> L ID: <u>Wide flu</u>	at: Bearing cline: rver side ng at: ke, short r	33.957429 in Degrees: 8 :: Right 33.964068 Numbers (I ostrum, light ca	Long: 90 Sight Beaufort Sea Long: Low/High/Be	-76.453 ing Cue: _ a State: -76.450 st):2	3764 Body 2 0177
Initial sighting of Time: 11:39 Vertical Angle: On/Off Effort: Observer: PB Actual Time and Time: Time: 11:42 Species: Tursiops tru Features used in S S blowhole, well-defin S	n Trac WP#: <u>3</u> On N Positio WP#: Species ed creas	k 34 L Horizontal Track Obse on of Sighti 35 L ID: Wide flut e between m	at: Bearing cline: rver side ng at: ke, short re elon and r	33.957429 in Degrees: 8 :: Right 33.964068 Numbers (I ostrum, light ca	Long: _ 90 Sight Beaufort Sea Long: Low/High/Be audal peduncle	-76.453 ing Cue: _ a State: -76.450 st):2 , dark cape of	3764 Body 2 0177
Initial sighting of Time: 11:39 Vertical Angle: On/Off Effort: Observer: PB Actual Time and Time: Time: 11:42 Species: Tursiops true Features used in S Slowhole, well-defin Representative im	n Trac WP#:] <u>3</u> On N Position WP#:] uncatus Species ed creas nages us	k <u>34</u> L Horizontal Track Obse on of Sighti <u>35</u> L ID: Wide flu e between mosed for Spec	at: Bearing cline: orver side at: at: ke, short ro elon and r vies ID: _	33.957429 in Degrees: 8 :: Right 33.964068 Numbers (I ostrum, light ca ostrum	Long: 90 Sight Beaufort Sea Long: Low/High/Be audal peduncle 8129, 8131 - 8	-76.453 ing Cue: _ a State: -76.450 st): dark cape of 3133	3764 Body 2 0177 2/2/2 close to
Initial sighting of Time: 11:39 Vertical Angle: On/Off Effort: Observer: PB Actual Time and Time: Time: 11:42 Species: Tursiops true Features used in Setures used in Setures Setures used in Setures blowhole, well-defin Representative im Photographer:	n Trac WP#: <u>3</u> On N Positie WP#: Species ed creas nages us PBN	k <u>34</u> L Horizontal Track Obse on of Sighti <u>35</u> L ID: <u>Wide flut</u> <u>e between me</u> sed for Spec Frame nut	at: Bearing cline: orver side at: at: ke, short ro elon and r vies ID: _	33.957429 in Degrees: 8 :: Right 33.964068 Numbers (I pstrum, light ca ostrum 8093 - 813	Long: 90 Sight Beaufort Sea Long: Low/High/Be audal peduncle 8129, 8131 - 8	-76.453 ing Cue: _ a State: -76.450 st): dark cape of 3133	3764 Body 2 0177
Initial sighting of Time: 11:39 Vertical Angle: On/Off Effort: Observer: PB Actual Time and Time: Time: 11:42 Species: Tursiops true Features used in S Slowhole, well-defin Representative im	n Trac WP#: <u>3</u> On N Positie WP#: Species ed creas nages us PBN	k <u>34</u> L Horizontal Track Obse on of Sighti <u>35</u> L ID: <u>Wide flut</u> <u>e between me</u> sed for Spec Frame nut	at: Bearing cline: orver side at: at: ke, short ro elon and r vies ID: _	33.957429 in Degrees: 8 :: Right 33.964068 Numbers (I ostrum, light ca ostrum	Long: 90 Sight Beaufort Sea Long: Low/High/Be audal peduncle 8129, 8131 - 8	-76.453 ing Cue: _ a State: -76.450 st): dark cape of 3133	3764 Body 2 0177 2/2/2 close to
Initial sighting of Time: 11:39 Vertical Angle: On/Off Effort: Observer: PB Actual Time and Time: Time: 11:42 Species: Tursiops true Features used in Setures used in Setures Setures used in Setures blowhole, well-defin Representative im Photographer:	n Trac WP#: <u>3</u> On N Positie WP#: <u>Incatus</u> Species ed creas nages us PBN ce from	k <u>34</u> L Horizontal Track Obse on of Sighti <u>35</u> L ID: Wide flut e between maged sed for Spec Frame num Trackline:	at: Bearing cline: rever side ang at: elon and r clies ID: _ mbers:	33.957429 in Degrees: 8 :: Right 33.964068 Numbers (I pstrum, light ca ostrum 8093 - 813	Long: 90 Sight Beaufort Sea Long: Low/High/Be audal peduncle 8129, 8131 - 8	-76.453 ing Cue: _ a State: -76.450 st): dark cape of 3133	3764 Body 2 0177 2/2/2 close to
Initial sighting of Time: 11:39 Vertical Angle: On/Off Effort: Observer: PB Actual Time and Time: 11:42 Species: Tursiops true Features used in Se blowhole, well-defin Representative im Photographer: For Calculated distance	n Trac WP#: <u>3</u> On N Positie WP#: <u>Incatus</u> Species ed creas nages us PBN ce from	k <u>34</u> L Horizontal Track Obse on of Sighti <u>35</u> L ID: Wide flul e between me sed for Spec Frame nun Trackline: n of Sightin	at: Bearing cline: rever side ang at: elon and r clies ID: _ mbers:	33.957429 in Degrees: 8 :: Right 33.964068 Numbers (I pstrum, light ca ostrum 8093 - 813	Long: 90 Sight Beaufort Sea Long: Low/High/Be audal peduncle 8129, 8131 - 8 88 Spa	-76.453 ing Cue: _ a State: -76.450 st): dark cape of 3133	3764 Body 2 0177 2/2/2 close to 3139
Initial sighting of Time: <u>11:39</u> Vertical Angle: <u>0</u> On/Off Effort: <u>PB</u> Actual Time and Time: <u>11:42</u> Species: <i>Tursiops tru</i> Features used in S blowhole, well-defin Representative im Photographer: <u>f</u> Calculated distance Final Time and I	n Trac WP#:] On N Position WP#:] Incatus Species ed creas Dec from Position WP#:]	k <u>34</u> L Horizontal Track Obse on of Sighti <u>35</u> L ID: Wide flut e between me sed for Spect Frame num Trackline: <u>36</u> L	at: Bearing cline: rver side ing at: ke, short r elon and r ries ID: _ mbers: g	33.957429 in Degrees: 8 Right 33.964068 Numbers (I ostrum, light ca ostrum 8093 - 813 0.8 km 33.966795	Long: 90 Sight Beaufort Sea Long: Low/High/Be audal peduncle 8129, 8131 - 8 88 Spa	-76.453 ing Cue: _ a State: -76.450 st):2 , dark cape of 3133 icer:8	3764 Body 2 0177 2/2/2 close to 3139
Initial sighting of Time: 11:39 Vertical Angle: On/Off Effort: Observer: PB Actual Time and Time: 11:42 Species: Tursiops true Features used in S blowhole, well-defin Representative im Photographer:	n Trac WP#: <u>3</u> On N Position WP#: <u>1</u> Uncatus Species ed creas hages us pecies ed creas hages us PBN ce from Position WP#: ce Trav	k <u>34</u> L Horizontal Track Obse on of Sighti <u>35</u> L ID: <u>Wide flul</u> <u>e between me</u> sed for Spec Frame nun Trackline: n of Sightin <u>36</u> L veled:	at: Bearing cline: rver side ing at: elon and r elon and r bies ID: mbers: g at: 0.5	33.957429 in Degrees: 8 Right 33.964068 Numbers (I ostrum, light ca ostrum 8093 - 813 0.8 km 33.966795	Long: 90 Sight Beaufort Sea Long: Low/High/Be audal peduncle 8129, 8131 - 8 88 Spa	-76.453 ing Cue: _ a State: -76.450 st):2 , dark cape of 3133 icer:8	3764 Body 2 0177 2/2/2 close to 3139
Initial sighting of Time: 11:39 Vertical Angle:	n Trac WP#: <u>3</u> On N Position WP#: Decies ed creas nages us PBN ce from Position WP#: ce Trav	k <u>34</u> L Horizontal Track Obse on of Sighti <u>35</u> L ID: Wide flu e between me sed for Spec Frame num Trackline: <u>10</u> of Sightin <u>36</u> L veled:	at: Bearing cline: rever side ang .at: bies ID: _ mbers: g .at: 0.5	33.957429 in Degrees: 8 Right 33.964068 Numbers (I 0.8 km 33.966795 cm	Long: 90 Sight Beaufort Sea Low/High/Be audal peduncle 8129, 8131 - 8 88 Spa Long:	-76.453 ing Cue: a State: -76.450 st):2 , dark cape of 3133 icer:8 -76.449	3764 Body 2 0177 2/2/2 close to 3139 5969
Initial sighting of Time: 11:39 Vertical Angle: On/Off Effort: Observer: PB Actual Time and Time: Time: 11:42 Species: Tursiops true Features used in S Section S blowhole, well-defin Representative im Photographer: Calculated distance Final Time and I Time: 11:47 Calculated Distan Behavior and Ad	n Trac WP#: <u>3</u> On N Position WP#: Decies ed creas nages us PBN ce from Position WP#: ce Trav	k <u>34</u> L Horizontal Track Obse on of Sighti <u>35</u> L ID: Wide flu e between me sed for Spec Frame num Trackline: <u>10</u> of Sightin <u>36</u> L veled:	at: Bearing cline: rever side ang .at: bies ID: _ mbers: g .at: 0.5	33.957429 in Degrees: 8 Right 33.964068 Numbers (I 0.8 km 33.966795 cm	Long: 90 Sight Beaufort Sea Low/High/Be audal peduncle 8129, 8131 - 8 88 Spa Long:	-76.453 ing Cue: a State: -76.450 st):2 , dark cape of 3133 icer:8 -76.449	3764 Body 2 0177 2/2/2 close to 3139 5969
Initial sighting of Time: 11:39 Vertical Angle: On/Off Effort: Observer: PB Actual Time and Time: Time: 11:42 Species: Tursiops true Features used in S Section S blowhole, well-defin Representative im Photographer: Calculated distance Final Time and I Time: 11:47 Calculated Distan Behavior and Ad	n Trac WP#: <u>3</u> On N Position WP#: Decies ed creas nages us PBN ce from Position WP#: ce Trav	k <u>34</u> L Horizontal Track Obse on of Sighti <u>35</u> L ID: Wide flu e between me sed for Spec Frame num Trackline: <u>10</u> of Sightin <u>36</u> L veled:	at: Bearing cline: rever side ang .at: bies ID: _ mbers: g .at: 0.5	33.957429 in Degrees: 8 Right 33.964068 Numbers (I 0.8 km 33.966795 cm	Long: 90 Sight Beaufort Sea Low/High/Be audal peduncle 8129, 8131 - 8 88 Spa Long:	-76.453 ing Cue: a State: -76.450 st):2 , dark cape of 3133 icer:8 -76.449	3764 Body 2 0177 2/2/2 close to 3139 5969

Monday, June 1, 2009 Sighting $\#$ 5
Initial sighting on Track
Time: 12:25 WP#: 48 Lat: 33.927656 Long: -76.17715
Vertical Angle: <u>1</u> Horizontal Bearing in Degrees: <u>90</u> Sighting Cue: <u>Body</u>
On/Off Effort: Trackline:8 Beaufort Sea State:2
Observer: HJF Observer side: Left
Actual Time and Position of Sighting
Time: 12:27 WP#: 49 Lat: 33.927627 Long: -76.170854
Species:Tursiops truncatusNumbers (Low/High/Best):26/30/28
Features used in Species ID: Light caudal peduncle, light blaze terminating at the caudal margin
of dorsal fin, robust body, short rostrum, gray coloration with darker gray cape
Representative images used for Species ID:8143, 8167 - 8171, 8214, 8223, 8259Photographer:PBNFrame numbers:8140-8321Spacer:8322
Photographer: PBN Frame numbers: 8140-8321 Spacer: 8322 Calculated distance from Trackline: 0.6 km 0.6 km 0.6 km 0.6 km
Final Time and Position of Sighting
Time: 12:33 WP#: 50 Lat: 33.932266 Long: -76.1703559
Calculated Distance Traveled: 0.4 km
Behavior and Additional Comments
Distinct subgroups with a few outlying individuals were observed. The two main groups, separated by
approximately 200m, consisted of one group with at least 17 individuals, while another coupe of
approximately 6 individuals were displaying many simultaneous aerial behaviors.
No calves were observed
Monday June 1 2009 Sighting $\#$ 6
Monday, June 1, 2009 Sighting # 6
Initial sighting on Track
Initial sighting on Track Time: 15:44 WP#: 76 Lat: 33.764760 Long: -76.996388
Initial sighting on TrackTime:15:44WP#:76Lat:33.764760Long:-76.996388Vertical Angle:3Horizontal Bearing in Degrees:60Sighting Cue:Body
Initial sighting on TrackTime:15:44WP#:76Lat:33.764760Long:-76.996388Vertical Angle:3Horizontal Bearing in Degrees:60Sighting Cue:BodyOn/Off Effort:OnTrackline:1Beaufort Sea State:1
Initial sighting on TrackTime:15:44WP#:76Lat:33.764760Long:-76.996388Vertical Angle:3Horizontal Bearing in Degrees:60Sighting Cue:BodyOn/Off Effort:OnTrackline:1Beaufort Sea State:1Observer:RJMObserver side:Left
Initial sighting on Track Time: 15:44 WP#: 76 Lat: 33.764760 Long: -76.996388 Vertical Angle: 3 Horizontal Bearing in Degrees: 60 Sighting Cue: Body On/Off Effort: On Trackline: 1 Beaufort Sea State: 1 Observer: RJM Observer side: Left Left
Initial sighting on TrackTime:15:44WP#:76Lat:33.764760Long:-76.996388Vertical Angle:3Horizontal Bearing in Degrees:60Sighting Cue:BodyOn/Off Effort:OnTrackline:1Beaufort Sea State:1Observer:RJMObserver side:LeftTime: 15:47WP#:77Lat:33.665030Long:-76.986169
Initial sighting on TrackTime:15:44WP#:76Lat:33.764760Long:-76.996388Vertical Angle:3Horizontal Bearing in Degrees:60Sighting Cue:BodyOn/Off Effort:OnTrackline:1Beaufort Sea State:1Observer:RJMObserver side:LeftActual Time and Position of SightingTime:15:47WP#:77Lat:33.665030Long:-76.986169Species:Stenella frontalisNumbers (Low/High/Best):13/15/13
Initial sighting on TrackTime:15:44WP#:76Lat:33.764760Long:-76.996388Vertical Angle:3Horizontal Bearing in Degrees:60Sighting Cue:BodyOn/Off Effort:OnTrackline:1Beaufort Sea State:1Observer:RJMObserver side:LeftTime: 15:47WP#:77Lat:33.665030Long:-76.986169
Initial sighting on TrackTime:15:44WP#:76Lat:33.764760Long:-76.996388Vertical Angle:3Horizontal Bearing in Degrees:60Sighting Cue:BodyOn/Off Effort:OnTrackline:1Beaufort Sea State:1Observer:RJMObserver side:LeftActual Time and Position of SightingTime:15:47WP#:77Lat:33.665030Long:-76.986169Species:Stenella frontalisNumbers (Low/High/Best):13/15/13Features used in Species ID:Alternating bands of light and dark, white rostrum tip, light blaze
Initial sighting on TrackTime:15:44WP#:76Lat:33.764760Long:-76.996388Vertical Angle:3Horizontal Bearing in Degrees:60Sighting Cue:BodyOn/Off Effort:OnTrackline:1Beaufort Sea State:1Observer:RJMObserver side:LeftActual Time and Position of SightingTime:15:47WP#:77Lat:33.665030Long:-76.986169Species:Stenella frontalisNumbers (Low/High/Best):13/15/13Features used in Species ID:Alternating bands of light and dark, white rostrum tip, light blazebelow dorsal fin </td
Initial sighting on TrackTime:15:44WP#:76Lat:33.764760Long:-76.996388Vertical Angle:3Horizontal Bearing in Degrees:60Sighting Cue:BodyOn/Off Effort:OnTrackline:1Beaufort Sea State:1Observer:RJMObserver side:LeftActual Time and Position of SightingTime:15:47WP#:77Lat:33.665030Long:-76.986169Species:Stenella frontalisNumbers (Low/High/Best):13/15/13Features used in Species ID:Alternating bands of light and dark, white rostrum tip, light blazebelow dorsal finRepresentative images used for Species ID:8338, 8369, 8382
Initial sighting on TrackTime:15:44WP#:76Lat:33.764760Long:-76.996388Vertical Angle:3Horizontal Bearing in Degrees:60Sighting Cue:BodyOn/Off Effort:OnTrackline:1Beaufort Sea State:1Observer:RJMObserver side:LeftActual Time and Position of SightingTime:15:47WP#:77Lat:33.665030Long:-76.986169Species:Stenella frontalisNumbers (Low/High/Best):13/15/13Features used in Species ID:Alternating bands of light and dark, white rostrum tip, light blazebelow dorsal finRepresentative images used for Species ID:8338, 8369, 8382Photographer:REHFrame numbers:8326 - 8396Spacer:8397 - 8399
Initial sighting on TrackTime:15:44WP#:76Lat:33.764760Long:-76.996388Vertical Angle:3Horizontal Bearing in Degrees:60Sighting Cue:BodyOn/Off Effort:OnTrackline:1Beaufort Sea State:1Observer:RJMObserver side:LeftActual Time and Position of SightingTime:15:47WP#:77Lat:33.665030Long:-76.986169Species:Stenella frontalisNumbers (Low/High/Best):13/15/13Features used in Species ID:Alternating bands of light and dark, white rostrum tip, light blazebelow dorsal finRepresentative images used for Species ID:8338, 8369, 8382Photographer:REHFrame numbers:8326 - 8396Spacer:8397 - 8399Calculated distance from Trackline:0.8 km
Initial sighting on Track Time: 15:44 WP#: 76 Lat: 33.764760 Long: -76.996388 Vertical Angle: 3 Horizontal Bearing in Degrees: 60 Sighting Cue: Body On/Off Effort: On Trackline: 1 Beaufort Sea State: 1 Observer: RJM Observer side: Left Actual Time and Position of Sighting Time: 15:47 WP#: 77 Lat: 33.665030 Long: -76.986169 Species: Stenella frontalis Numbers (Low/High/Best): 13/15/13 Features used in Species ID: Alternating bands of light and dark, white rostrum tip, light blaze below dorsal fin Representative images used for Species ID: 8338, 8369, 8382 Photographer: REH Frame numbers: 8326 - 8396 Spacer: 8397 - 8399 Calculated distance from Trackline: 0.8 km 0.8 km M
Initial sighting on TrackTime:15:44WP#:76Lat:33.764760Long:-76.996388Vertical Angle:3Horizontal Bearing in Degrees:60Sighting Cue:BodyOn/Off Effort:OnTrackline:1Beaufort Sea State:1Observer:RJMObserver side:LeftActual Time and Position of SightingTime:15:47WP#:77Lat:33.665030Long:-76.986169Species:Stenella frontalisNumbers (Low/High/Best):13/15/13Features used in Species ID:Alternating bands of light and dark, white rostrum tip, light blazebelow dorsal finRepresentative images used for Species ID:8338, 8369, 8382Photographer:REHFrame numbers:8326 - 8396Spacer:8397 - 8399Calculated distance from Trackline:0.8 kmFinal Time and Position of SightingTime:16:16WP#:78Lat:33.663027Long:-76.990255Calculated Distance Traveled:0.4 km0.4 km0.4 km0.4 km
Initial sighting on TrackTime:15:44WP#:76Lat:33.764760Long:-76.996388Vertical Angle:3Horizontal Bearing in Degrees:60Sighting Cue:BodyOn/Off Effort:OnTrackline:1Beaufort Sea State:1Observer:RJMObserver side:LeftActual Time and Position of SightingTime:15:47WP#:77Lat:33.665030Long:-76.986169Species:Stenella frontalisNumbers (Low/High/Best):13/15/13Features used in Species ID:Alternating bands of light and dark, white rostrum tip, light blazebelow dorsal finRepresentative images used for Species ID:8326-8396Spacer:8397-8399Calculated distance from Trackline:0.8 kmFinal Time and Position of SightingTime:16:16WP#:78Lat:33.663027Long:-76.990255Calculated Distance Traveled:0.4 kmBehavior and Additional Comments
Initial sighting on Track Time: 15:44 WP#: 76 Lat: 33.764760 Long: -76.996388 Vertical Angle: 3 Horizontal Bearing in Degrees: 60 Sighting Cue: Body On/Off Effort: On Trackline: 1 Beaufort Sea State: 1 Observer: RJM Observer side: Left Actual Time and Position of Sighting Time: 15:47 WP#: 77 Lat: 33.665030 Long: -76.986169 Species: Stenella frontalis Numbers (Low/High/Best): 13/15/13 Features used in Species ID: Alternating bands of light and dark, white rostrum tip, light blaze below dorsal fin Representative images used for Species ID: 8338, 8369, 8382 Photographer: REH Frame numbers: 8326 - 8396 Spacer: 8397 - 8399 Calculated distance from Trackline: 0.8 km M Enditional Comments Calculated Distance Traveled: 0.4 km Behavior and Additional Comments Group of approximately 13 in fairly close proximity hanging at surface with slow to moderate rate of
Initial sighting on TrackTime:15:44WP#:76Lat:33.764760Long:-76.996388Vertical Angle:3Horizontal Bearing in Degrees:60Sighting Cue:BodyOn/Off Effort:OnTrackline:1Beaufort Sea State:1Observer:RJMObserver side:LeftActual Time and Position of SightingTime:15:47WP#:77Lat:33.665030Long:-76.986169Species:Stenella frontalisNumbers (Low/High/Best):13/15/13Features used in Species ID:Alternating bands of light and dark, white rostrum tip, light blazebelow dorsal finRepresentative images used for Species ID:8326-8396Spacer:8397-8399Calculated distance from Trackline:0.8 kmFinal Time and Position of SightingTime:16:16WP#:78Lat:33.663027Long:-76.990255Calculated Distance Traveled:0.4 kmBehavior and Additional Comments

Tuesday, June 2, 2009 ${ m Sight}$	ing # 7
Initial sighting on Track	-
Time: 16:41 WP#: 83 Lat:	33.436162 Long: -76.700086
Vertical Angle: 2 Horizontal Bearing	8
On/Off Effort: On Trackline:	<u>1</u> Beaufort Sea State: <u>1</u>
Observer: REH Observer side	
Actual Time and Position of Sighting	·
	33.437666 Long: -76.695101
Time: <u>16:42</u> WP#: <u>84</u> Lat: <u>Species: Tursiops truncatus</u>	0
	Numbers (Low/High/Best): 35/40/35
Features used in Species ID: Short rostrum, dark peduncle	ter gray cape, while nuces, light-colored caudal
	9/17 9/29 9552
Representative images used for Species ID: _	8417, 8428, 8552 8400 8587 Stracom 8589 and 8590
Photographer: <u>REH</u> Frame numbers:	8400 - 8587 Spacer: 8588 and 8589
Calculated distance from Trackline:	0.5 km
Final Time and Position of Sighting	
Time: 17:03 WP#: 85 Lat:	33.463124 Long: -76.682449
Calculated Distance Traveled: 3.0 k	(m
Behavior and Additional Comments	
3-4 subgroups hanging at surface splashing with littl	e directional travel. Each group with between
10-15 animals, belly showing and interaction with so	
	No calves were observed.
Monday, June 1, 2009 Sight Initial sighting on Track	ing # 8
Time: <u>17:14</u> WP#: <u>87</u> Lat:	33.661438 Long: -76.992118
Vertical Angle: 1 Horizontal Bearing	in Degrees: 90 Sighting Cue: Body
On/Off Effort: On Trackline:	1 Beaufort Sea State: 1
Observer: REH Observer side	: Right
Actual Time and Position of Sighting	
	33.665030 Long: -76.986169
Species:Unidentified Delphinid	Numbers (Low/High/Best): 10/12/11
Features used in Species ID: Although images v	
were observed: white rostrum tip, light blaze below (
Representative images used for Species ID:	8601
Photographer: REH Frame numbers:	8590 - 8622 Spacer: 8623 and 8624
Calculated distance from Trackline:	0.7 km
Final Time and Position of Sighting	
	33.663027 Long: -76.990255
	U
Behavior and Additional Comments	
First sighted as 3 individuals well spaced below track	
surface, 10+ animals upon circling. Based on charact	eristics observed, species was likely Stenella
	eristics observed, species was likely Stenella

	Tuesda	y, June 2	, 2009 SI <u>g</u>	hting # 1			
Initial sighting (on Trac	k	U	C			
Time: 9:41	WP#:	8	Lat:	33.829613	Long:	-76.699	9445
Vertical Angle:			ntal Bearin	g in Degrees:	0	ting Cue:	Body
On/Off Effort:			rackline:		Beaufort Se	•	1
Observer: R.	JM	C	bserver si	de: Left			
Actual Time an	d Positi	on of Si	ghting				
Time: 9:43	WP#:	9	Lat:	33.824363	Long:	-76.702	2676
Species:Tursiops ti	runcatus			Numbers (I	Low/High/Be	est): 7	//9/8
Features used in	Species	ID: Unif	orm gray co	loration, light-co	lored peduncle	e, broad fluk	es
Representative in	nages u	sed for S	Species ID:	862	7, 8638, 8642, 8	8653, 8658	
Photographer:	HJF	Frame	numbers:		59 Spa	acer: 8660	and 8661
Calculated distar	nce from	ı Trackli	ne:	0.7 km			
Final Time and	Positio	n of Sigl	hting				
Time: 10:04		10	0	33.819708	Long:	-76.70	8385
Calculated Dista				7 km			
Behavior and A			nents		-		
Loose groups trave				nes or two's. Ani	mals very elusi	ve traveling	mainly
well below the surfa							
being elusive.							
					No calve	es were obse	erved.
	Tuesday		~ •				
Initial sighting o			, 2009 Sig	hting # 2			
Initial sighting (Time: <u>11:01</u>	on Trac		, 2009 Sig. Lat:	hting # 2 33.79862	Long:	-77.04	353
	on Trac WP#:	k 26	Lat:	33.79862		-77.04 ting Cue: _	-353 Body
Time: 11:01	on Trac WP#: 3	k 26 Horizoi	Lat:	33.79862 g in Degrees:		ting Cue:	
Time: <u>11:01</u> Vertical Angle: _ On/Off Effort: _	On Trac WP#: 3 On	k 26 Horizon T	Lat:	33.79862 g in Degrees: 2	110 Sight	ting Cue:	Body
Time: <u>11:01</u> Vertical Angle: <u></u> On/Off Effort: <u></u> Observer: <u>H</u>	on Trac WP#: <u>3</u> On IJF	k 26 Horizon T C	Lat:	33.79862 g in Degrees: 2	110 Sight	ting Cue:	Body
Time: <u>11:01</u> Vertical Angle: On/Off Effort: <u></u> Observer: <u>H</u> Actual Time and	on Trac WP#: <u>3</u> On UF d Position	k <u>26</u> Horizon T C on of Sig	Lat:	33.79862 g in Degrees: 2 de: Right	110 Sight Beaufort Se	ting Cue: _ a State:	Body 1
Time: <u>11:01</u> Vertical Angle: _	WP#: 3 On UF d Positie WP#:	k <u>26</u> Horizon T C on of Sig	Lat:	33.79862 g in Degrees: 2 de: Right 33.79092	110 Sight Beaufort Se	ting Cue: _ a State:	Body 1
Time: <u>11:01</u> Vertical Angle: <u></u> On/Off Effort: <u></u> Observer: <u>H</u> Actual Time and Time: <u>11:03</u> Species: <i>Stenella fr</i>	Den Trac WP#: <u>3</u> On UJF d Positie WP#: ontalis	k 26 Horizon T C on of Si 27	Lat:	33.79862 g in Degrees: 2 de: <u>Right</u> 33.79092 Numbers (I	110 Sight Beaufort Se Long:	ting Cue: a State: -77.04 est):3	Body 1 461 8/6/5
Time: <u>11:01</u> Vertical Angle: On/Off Effort: <u></u> Observer: <u>H</u> Actual Time and Time: <u>11:03</u>	WP#: 3 On UF d Positie WP#: 5 pecies	k 26 Horizon T C on of Si 27 ID: Whit	Lat: ntal Bearin rackline: _ Dbserver sig ghting Lat: te-tipped ros	33.79862 g in Degrees: 2 de: <u>Right</u> 33.79092 Numbers (I strum, dramatic	110 Sight Beaufort Se Long: Low/High/Be	-77.04 est): 3 loration bet	Body 1 461 8/6/5
Time: <u>11:01</u> Vertical Angle: <u></u> On/Off Effort: <u></u> Observer: <u>H</u> Actual Time and Time: <u>11:03</u> Species: <i>Stenella fr</i> Features used in smaller, more unifo Representative in	on Trac WP#: <u>3</u> On IJF d Positi WP#: jontalis Species rmly colo mages us	k 26 Horizon T C on of Si 27 ID: Whit red animation sed for S	Lat:	33.79862 g in Degrees: 2 de: Right 33.79092 Numbers (I strum, dramatic of animal with spo	110 Sight Beaufort Se Long: Low/High/Be	-77.04 est):	Body 1 461 8/6/5
Time: <u>11:01</u> Vertical Angle: <u>0</u> On/Off Effort: <u>0</u> Observer: <u>H</u> Actual Time an Time: <u>11:03</u> Species: <i>Stenella fr</i> Features used in smaller, more unifo Representative in Photographer: <u></u>	on Trac WP#: <u>3</u> On IJF d Positi WP#: ontalis Species rmly colo mages us HJF	k 26 Horizon T C on of Sig 27 ID: Whither sed for S Frame	Lat:	33.79862 g in Degrees: 2 de: <u>Right</u> 33.79092 Numbers (I strum, dramatic of animal with spo 870 8662 - 87	110 Sight Beaufort Se Long: Low/High/Be difference in co tting and distir 05c, 8712c, 871	-77.04 est):	Body 1 461 8/6/5
Time: <u>11:01</u> Vertical Angle: <u>0</u> On/Off Effort: <u>0</u> Observer: <u>H</u> Actual Time an Time: <u>11:03</u> Species: <i>Stenella fr</i> Features used in smaller, more unifo Representative in Photographer: <u></u>	on Trac WP#: <u>3</u> On IJF d Positi WP#: ontalis Species rmly colo mages us HJF	k 26 Horizon T C on of Sig 27 ID: Whither sed for S Frame	Lat:	33.79862 g in Degrees: 2 de: Right 33.79092 Numbers (I strum, dramatic of animal with spo	110 Sight Beaufort Se Long: Low/High/Be difference in co tting and distir 05c, 8712c, 871	-77.04 est):	Body 1 461 3/6/5 ween
Time: <u>11:01</u> Vertical Angle: <u></u> On/Off Effort: <u></u> Observer: <u>H</u> Actual Time and Time: <u>11:03</u> Species: <i>Stenella fr</i> Features used in <u>smaller, more unifo</u> Representative in Photographer: <u>Calculated distar</u>	on Trac WP#: <u>3</u> On IJF d Positi WP#: jontalis Species rmly colo mages us HJF nce from	k 26 Horizon T C on of Si 27 ID: Whith red animation sed for S Frame Trackli	Lat:	33.79862 g in Degrees: 2 de: <u>Right</u> 33.79092 Numbers (I strum, dramatic of animal with spo 870 8662 - 87	110 Sight Beaufort Se Long: Low/High/Be difference in co tting and distir 05c, 8712c, 871	-77.04 est):	Body 1 461 3/6/5 ween
Time: <u>11:01</u> Vertical Angle: <u></u> On/Off Effort: <u></u> Observer: <u>H</u> Actual Time and Time: <u>11:03</u> Species: <i>Stenella fr</i> Features used in smaller, more unifo Representative in Photographer: <u></u> Calculated distar Final Time and	on Trac WP#: <u>3</u> On IJF d Positi WP#: jontalis Species rmly colo mages us HJF nce from	k <u>26</u> Horizon T C on of Si 27 ID: <u>Whither</u> red animation sed for S Frame Tracklin n of Sigl	Lat:	33.79862 g in Degrees: 2 de: <u>Right</u> 33.79092 Numbers (I strum, dramatic of animal with spo 870 8662 - 87	110 Sight Beaufort Se Long: Long:	-77.04 a State:	Body 1 461 8/6/5 ween 3716
Time: <u>11:01</u> Vertical Angle: <u>0</u> On/Off Effort: <u>0</u> Observer: <u>H</u> Actual Time an Time: <u>11:03</u> Species: <i>Stenella fr</i> Features used in smaller, more unifo Representative in Photographer: <u></u>	on Trac WP#: <u>3</u> On IJF d Positie WP#: ontalis Species rmly colo mages us HJF nce from Position WP#:	k 26 Horizon T C on of Sig 27 ID: Whith red animation sed for S Frame Trackli n of Sigl 28	Lat:	33.79862 g in Degrees: 2 de: Right 33.79092 Numbers (I strum, dramatic of animal with spo 8662 - 87 0.9 km	110 Sight Beaufort Se Long: Long:	-77.04 est):	Body 1 461 8/6/5 ween 3716
Time: <u>11:01</u> Vertical Angle: <u>0</u> On/Off Effort: <u></u> Observer: <u>H</u> Actual Time and Time: <u>11:03</u> Species: <i>Stenella fr</i> Features used in smaller, more unifo Representative in Photographer: <u></u> Calculated distar Final Time and Time: <u>11:21</u> Calculated Dista	on Trac WP#: <u>3</u> On UJF d Position WP#: ontalis Species rmly colo mages us HJF nce from Position WP#: nce Trav	k 26 Horizon T C on of Sig 27 ID: Whith red animation sed for S Frame a Trackli n of Sigl 28 veled:	Lat:	<u>33.79862</u> g in Degrees: <u>2</u> de: <u>Right</u> <u>33.79092</u> Numbers (I strum, dramatic of animal with spo <u>870</u> 8662 - 877 0.9 km <u>33.78057</u>	110 Sight Beaufort Se Long: Long:	-77.04 a State:	Body 1 461 8/6/5 ween 3716
Time: <u>11:01</u> Vertical Angle: <u>0</u> On/Off Effort: <u></u> Observer: <u>H</u> Actual Time and Time: <u>11:03</u> Species: <i>Stenella fr</i> Features used in smaller, more unifo Representative in Photographer: <u></u> Calculated distar Final Time and Time: <u>11:21</u> Calculated Dista Behavior and A	on Trac WP#: <u>3</u> On UJF d Position WP#: Species rmly colo mages us HJF nce from WP#: nce from WP#: nce Trav	k 26 Horizon T C on of Sig 27 ID: Whith red animates frame Trackli n of Sigl 28 veled:	Lat:	33.79862 g in Degrees: 2 de: <u>Right</u> 33.79092 Numbers (I strum, dramatic of animal with spo 8662 - 87 0.9 km 33.78057 2 km	110 Sight Beaufort Se Long: Low/High/Be difference in co tting and distir 05c, 8712c, 871 15 Spa	ting Cue: _ a State:	Body 1 461 3/6/5 ween 3716 3863
Time: <u>11:01</u> Vertical Angle: <u></u> On/Off Effort: <u></u> Observer: <u>H</u> Actual Time and Time: <u>11:03</u> Species: <i>Stenella fr</i> Features used in smaller, more unifo Representative in Photographer: <u></u> Calculated distar Final Time and Time: <u>11:21</u> Calculated Dista Behavior and A Initial group of 5 or	on Trac WP#: <u>3</u> On UF d Positie WP#: ontalis Species rmly colo mages us HJF nce from Position WP#: nce Trav ddition	k 26 Horizon T C on of Sig 27 ID: Whith red anima sed for S Frame Trackli n of Sigl 28 veled:	Lat:	33.79862 g in Degrees: 2 de: <u>Right</u> 33.79092 Numbers (I strum, dramatic of animal with spo 8662 - 87 0.9 km 33.78057 2 km	110 Sight Beaufort Se Long: Low/High/Be difference in co tting and distir 05c, 8712c, 871 15 Spa	ting Cue: _ a State:	Body 1 461 3/6/5 ween 3716 3863
Time: <u>11:01</u> Vertical Angle: <u></u> On/Off Effort: <u></u> Observer: <u>H</u> Actual Time and Time: <u>11:03</u> Species: <i>Stenella fr</i> Features used in smaller, more unifo Representative in Photographer: <u></u> Calculated distar Final Time and Time: <u>11:21</u>	on Trac WP#: <u>3</u> On UF d Positie WP#: ontalis Species rmly colo mages us HJF nce from Position WP#: nce Trav ddition	k 26 Horizon T C on of Sig 27 ID: Whith red anima sed for S Frame Trackli n of Sigl 28 veled:	Lat:	33.79862 g in Degrees: 2 de: <u>Right</u> 33.79092 Numbers (I strum, dramatic of animal with spo 8662 - 87 0.9 km 33.78057 2 km	110 Sight Beaufort Se Long: Low/High/Be difference in co tting and distir 05c, 8712c, 871 15 Spa	ting Cue: _ a State:	Body 1 461 3/6/5 ween 3716 3863

Tuesday, June 2, 2009 Sighting $\#$ 3							
Initial sighting on Track							
Time: 11:35	WP#:	30	Lat:	33.48153	Long:	-76.63095	
Vertical Angle:	1	Horizo	ntal Bear	ring in Degrees:	90 Sighting	Cue: Body	
On/Off Effort:	On]	Frackline	: 1	Beaufort Sea St	ate: 1	
Observer:	HJF	(Observer	side: Right			
Actual Time a	nd Positi	on of Si	ighting				
Time: 11:36	WP#:	31	Lat:	33.47349	Long:	-76.63398	
Species:Tursiops	truncatus			Numbers (L	ow/High/Best):	20 / 28 / 25	
Features used in	n Species	ID: Sho	rt rostrum	n, robust body appea	rance, light-colore	d peduncle,	
broad flukes, narr	ow blaze t	hat termi	nates behi	ind the dorsal fin.			
Representative	images u	sed for	Species I	D: 8723c, 8724c,	8725c, 8733c, 8761	c, 8764c, 8766c	
Photographer:	HJF	Frame	e numbei	rs: 8717 to 877	'1 Spacer	8772	
Calculated dista	ance fron	n Trackl	ine:	0.9 km			
Final Time and	d Positio	n of Sig	hting				
Time: 11:44	WP#:	32	Lat:	33.46859	Long:	-76.63349	
Calculated Distance Traveled: 0.5 km							
Behavior and Additional Comments							
Multiple smaller groups of 2 to 4 animals traveling slowly and surfacing frequently. initially only a few							
animals seen while circling group size grew to 25 animals.							
					Calves were	e observed	

Appendix E

Notes on the Sighting Summary Sheet

The Sighting Summary, adapted from the Sighting Data Sheet used in the field (Fig. 3), integrates data gathered in the field with results from lab analyses to provide a full summary of each marine mammal sighting. A Sighting Summary was completed for all sightings, including sightings made while off-effort during transits between survey legs, as well as sighting cues which where never relocated.

The Sighting Summary sheet is broken into four sections; "Initial Sighting on Track", "Time and Position of Sighting", "Final Time and Position of Sighting", and "Behavior and Additional Comments". Each section and sub headings will be detailed below.

Initial Sighting on Track

Time: The time the break track GPS way-point was taken

WP#: GPS way-point number of the break track

Lat/Long: The latitude and longitude associated with the break track way-point

Track Line: The track line surveyed when the sighting was made

On/Off Effort: Whether the sighting was made during an active survey track line (i.e. On effort) or during transit BETWEEN track lines (i.e. off effort). Sightings made during off effort transit to and from the range are NOT included in the sighting summaries.

Sighting Cue: Whether the initial sighting was a splash, a breach or body part.

Vertical Angle: Vertical "angle" between 1 and 4, the lower edge of view ("1") to the horizon ("4"). A subjective and relative measure of how far away from the track line the initial sighting occurred.

Horizontal Bearing in Degrees: The horizontal degrees from front to back (0 to 180) at which the sighting occurred.

Observer: Three lettered initial of the observer who made the sighting

Observer Side: On which side of the plane in the direction of travel the sighting occurred.

<u>Time and Position of Sighting</u>

Time: The time the GPS way-point was taken while relocating animals and circling above

WP#: GPS way-point number of the sighting

Lat/Long: The latitude and longitude associated with the way point obtained while circling over animals Beaufort Sea State: The sea state observed during the sighting

Species: Scientific binomial name of the marine mammal species involved in the sighting. When species identity could not be established unequivocally, the next higher taxonomic level to which identity could be established was used. If a cetacean was identified as a dolphin but images obtained during the encounter were not sufficient to establish species ID, the designation "unidentified delphinid" or "*T. truncatus/S. frontalis*" was used. The next higher level used was unidentified cetacean. If a large body was observed but

Appendix E

it could not be established whether a cetacean, fish/shark or turtle was involved in the sighting, the designation "unidentified marine vertebrate" was used.

Criteria used to identify species: Which species specific diagnostic features were used in classifying a sighting to species.

Best images used for species ID: The images obtained during the sighting that best displayed the features used to establish species.

Numbers (Low/ High/ Best): Low, high, and best estimate of number of animals involved in the sighting. **Calves observed?** Whether any calves were observed during the encounter. A conservative measure was used, in that only animals roughly half the size of the associated larger animal (the presumed mother) were designated as calves.

Calculated Distance from Track Line: The distance between the break track way-point and the initial sighting way-point. For more information on how distance was calculated and errors inherent in this method, refer to the "Methods" section.

Photographer: Three lettered initials of observer seated in the right camera seat.

Card #: Memory card on which the photos from the particular sighting was made.

Frame Numbers: Starting and ending frame number

Spacer: Image used to separate sighting to clarify when one sighting ends and the next begins. Image typically of interior of plane or a 45 degree angle shot of the horizon.

Final Time and Position of Sighting

Time: WP#: Lat: Long: Calculated Distance traveled: → see section above

Behavior and Additional Comments

Any behavioral notes obtained during the sighting (*e.g.* group formation, relative travel speed, feeding events or presumed copulation attempts, presence of other cetaceans or sharks in or around the animal(s) in the sighting, interaction with inanimate objects such marine debris). This section also includes notes on altitude of the survey plane during the encounter as well as any indications (or lack thereof) of the animal(s) reacting evasively to the presence of the plane.

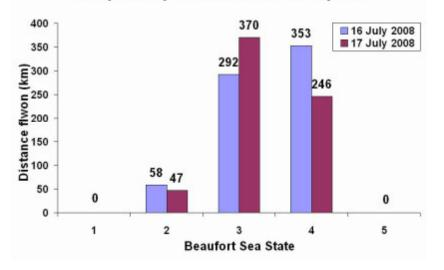
Appendix F

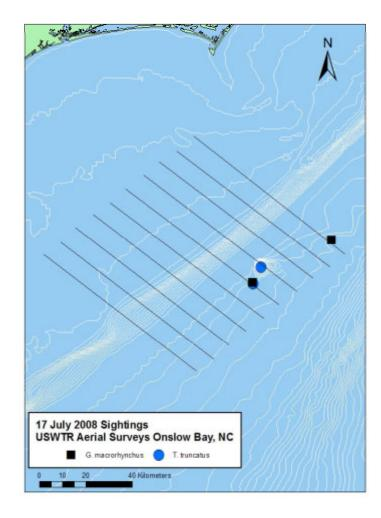
			Date:
	USWTR Daily Plane Lo	g Sheet	
Pilot in Command:	Second in Command:		
Observers:			
Plane:			
Time take off:		HOBBS Start:	
Land for lunch:			
Track Lines and Direction (e.g.	N to S) Flown:		
Take off after lunch:	_	HOBBS Stop:	
Land:		HOBBS Total:	
Track Lines and Direction (e.g.	N to S) Flown:		
Overall weather:			
	General Observation	ons	

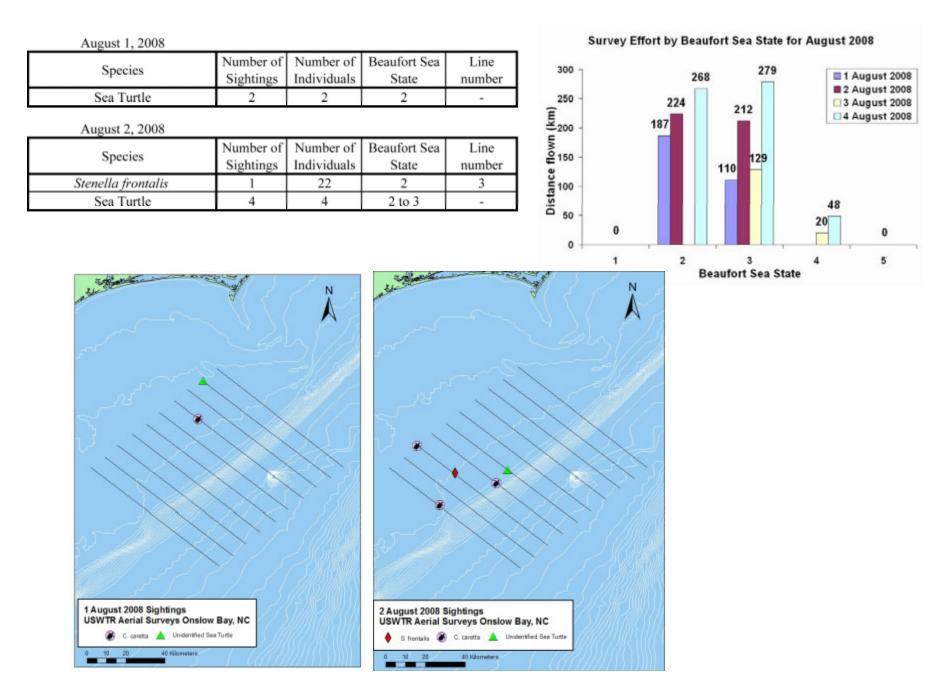
July 17. 2008

Species	Number of		Beaufort Sea	Line
Species	Sightings	Individuals	State	number
Globicephala macrorhynchus	1	18	2	10
Globicephala macrorhynchus	1	12	1	6
Tursiops truncatus	1	30	1	7
Tursiops truncatus	1	12	1	6

Survey Effort by Beaufort Sea State for July 2008

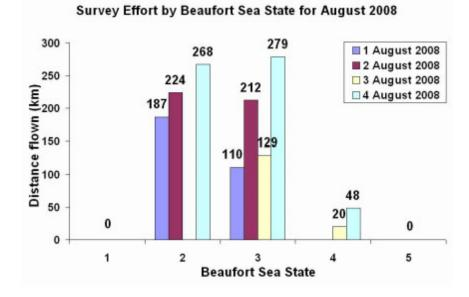


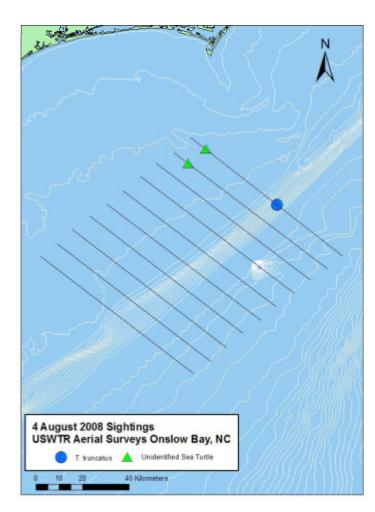




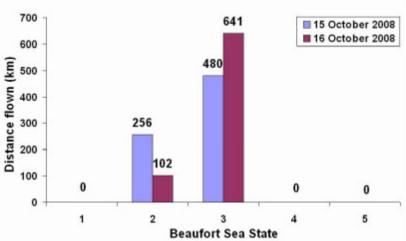
August 4, 2008

Species	Number of Sightings	Number of Individuals	Beaufort Sea State	Line number
Tursiops truncatus	1	9	2	10
Sea Turtle	2	2	2	-

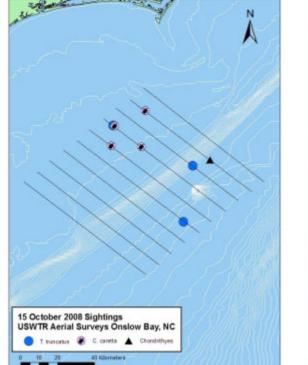


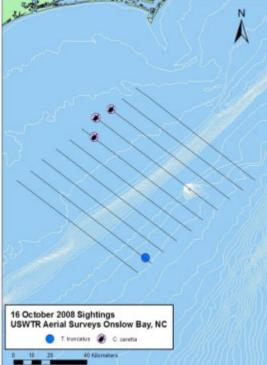


Species	Number of Sightings	Number of Individuals	Beaufort Sea State	Line number		
Tursiops truncatus	1	25	3	5		
Tursiops truncatus	1	3	2	7		
Tursiops truncatus	1	19	3	8		
Sea Turtle	4	5	2 to 3	-		
Chondrichthyes	1	1	2	9		
October 16, 2008						
Species	Number of	Number of	Beaufort Sea	Line		
Species						
Species	Sightings	Individuals	State	number		
Species Tursiops truncatus			State 2	number 2		



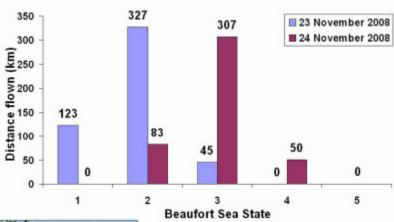
Survey Effort by Beaufort Sea State for October 2008

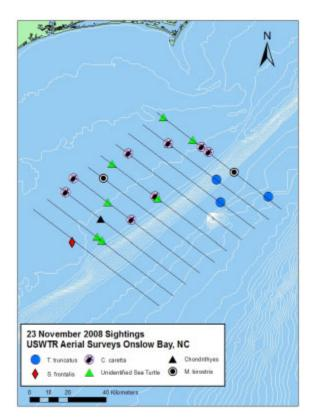


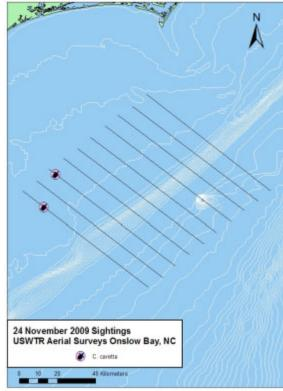


November 23, 2008				
Species	Number of Sightings	Number of Individuals	Beaufort Sea State	Line number
Tursiops truncatus	1	45	2	10
Tursiops truncatus	1	13	2	10
Tursiops truncatus	1	21	2	8
Stenella frontalis	1	30	2	1
Sea Turtle	16	17	1 to 2	-
Manta birostris	2	3	1 to 2	-
Chondrichthyes	1	1	1	
November 24, 2008				
Species	Number of Sightings	Number of Individuals	Beaufort Sea State	Line number
Sea Turtle	2	2	2	-

Survey Effort by Beaufort Sea State for November

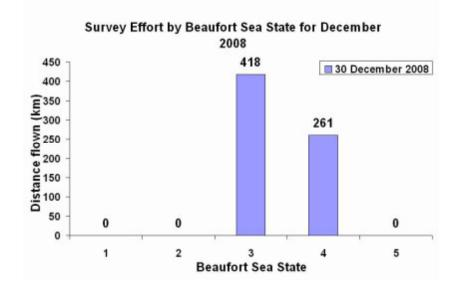


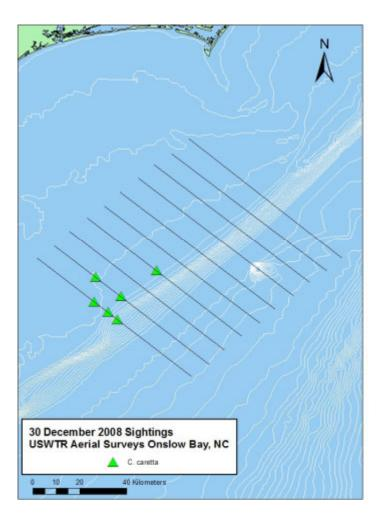




December 30, 2008

Species		Number of Individuals	Beaufort Sea State	Line number
Sea Turtle	6	6	3	-

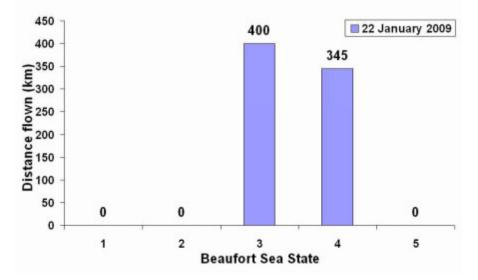


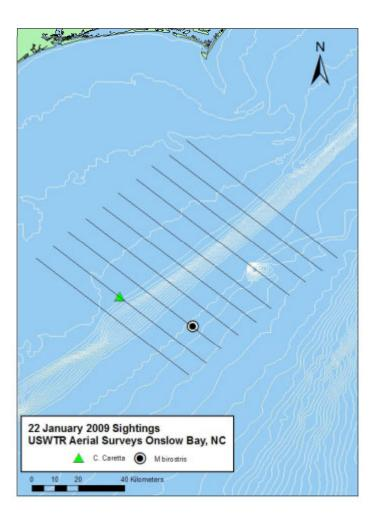


January 22, 2009

Species		Number of Individuals	Beaufort Sea State	Line number
Sea Turtle	1	2	3	
Manta birostris	1	2	3	-

Survey Effort by Beaufort Sea State for January 2009



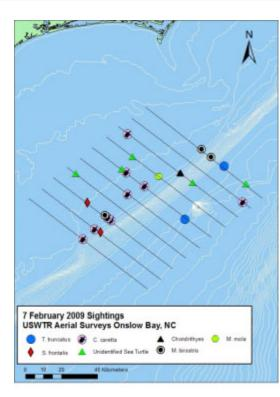


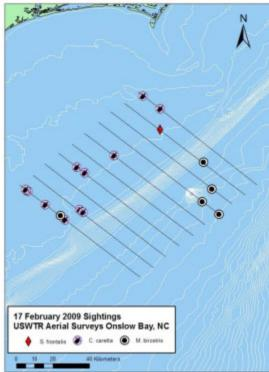
February 7, 2009

Species	Number of Sightings	Number of Individuals	Beaufort Sea State	Line number
Tursiops truncatus	1	50	3	6
Tursiops truncatus	1	30	3	10
Stenella frontalis	1	40	3	3
Stenella frontalis	1	90	3	2
Sea Turtle	13	16	2 to 3	-
Manta birostris	3	4	3	-
Chondrichthyes	2	2	2	-
Mola mola	1	1	3	-

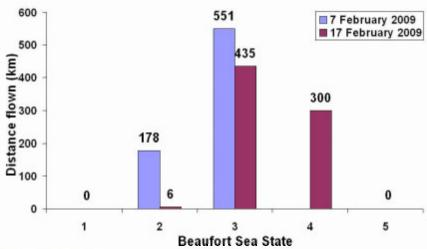
February 17, 2009

Species	Number of Sightings	Number of Individuals	Beaufort Sea State	Line number
Stenella frontalis	1	30	3	9
Sea Turtle	12	12	3 to 4	-
Manta birostris	5	8	3 to 4	-



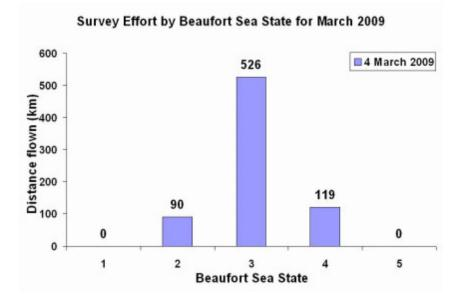


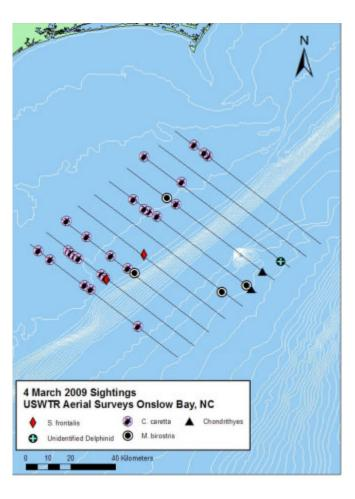
Survey Effort by Beafort Sea State for February 2009



March 4, 2009	Μ	arcl	h 4.	. 20	09
---------------	---	------	------	------	----

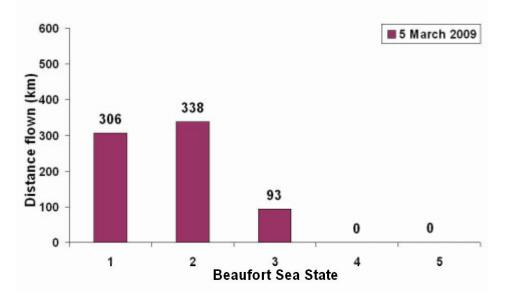
Species	Number of Sightings	Number of Individuals	Beaufort Sea State	Line number
Stenella frontalis	1	15	3	4
Stenella frontalis	1	100	2	2
Unidentified Delphinid	1	3	4	8
Sea Turtle	25	28	2 to 3	
Manta birostris	4	4	3	-
Chondrichthyes	2	2	3 to 4	-

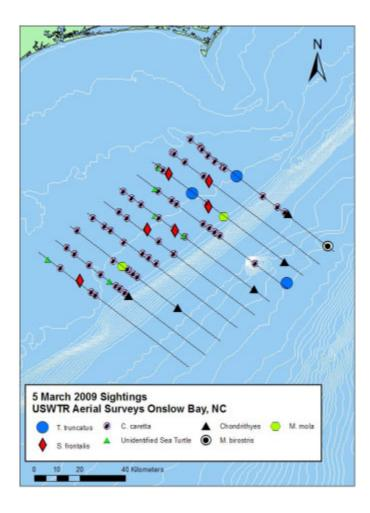




Species	Number of Sightings	Number of Individuals	Beaufort Sea State	Line number
Tursiops truncatus	1	4	1	10
Tursiops truncatus	1	2	1	8
Tursiops truncatus	1	5	2	7
Stenella frontalis	1	20	1	9
Stenella frontalis	1	25	1	8
Stenella frontalis	1	8	2	8
Stenella frontalis	1	24	2	6
Stenella frontalis	1	35	2	5
Stenella frontalis	1	30	1	1
Sea Turtle	67	77	1 to 2	-
Manta birostris	1	1	3	-
Chondrichthyes	5	9	1 to 3	-
Mola mola	2	2	1	-

Survey Effort by Beaufort Sea State for March 2009



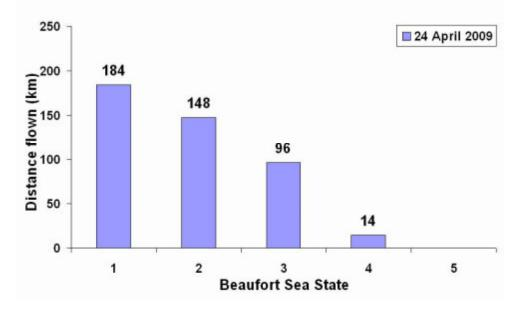


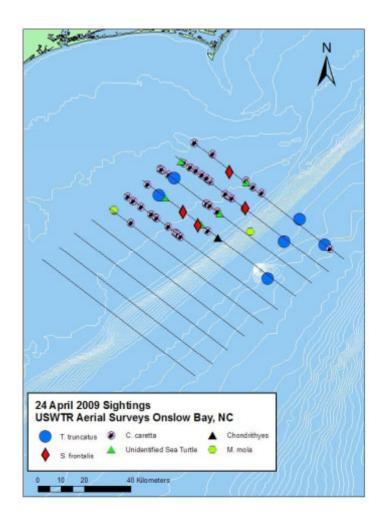
March 5, 2009

Species	Number of Sightings	Number of Individuals	Beaufort Sea State	Line number
Tursiops truncatus	1	10	1	10
Tursiops truncatus	1	10	1	10
Tursiops truncatus	1	15	1	9
Tursiops truncatus	1	2	1	8
Tursiops truncatus	1	32	3	7
Tursiops truncatus	1	9	1	7
Stenella frontalis	1	10	1	7
Stenella frontalis	1	55	1	10
Stenella frontalis	1	80	1	9
Stenella frontalis	1	37	1	7
Sea Turtle	48	57	1 to 2	-
Chondrichthyes	1	1	1	-
Mola mola	2	2	1 to 2	-

April 24, 2009

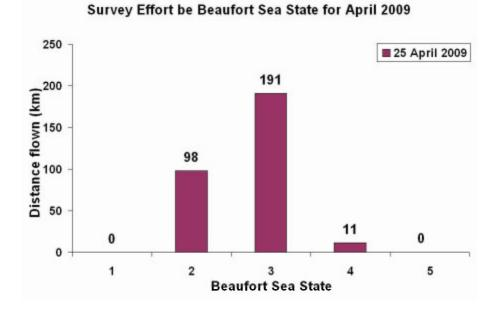


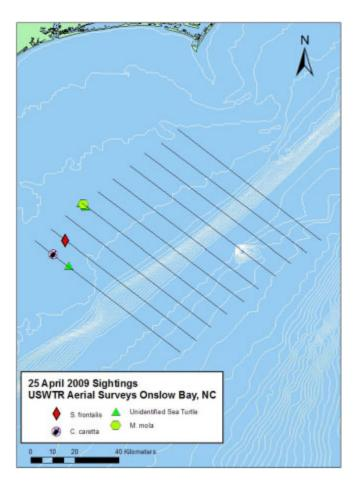




April 25, 2009

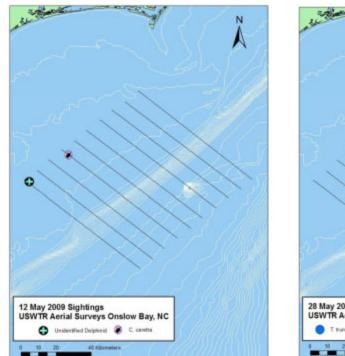
Species		Number of Individuals	Beaufort Sea State	Line number
Stenella frontalis	1	16	2	2
Sea Turtle	4	4	2	-
Mola mola	1	1	2	-

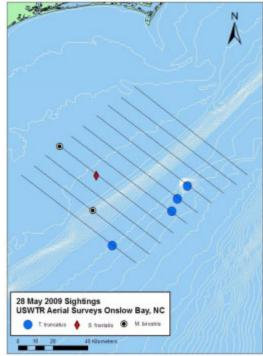




May 12, 2009			_		
Species	Number of Sightings	Number of Number of Beaufort Sea Sightings Individuals State		Line number	
Unidentified Delphinid	1	26	3	1	
Sea Turtle	1	1	3	-	
May 28, 2009					
Species	Number of Sightings	Number of Individuals	Beaufort Sea State	Line number	
Tursiops truncatus	1	60	2	1	
Tursiops truncatus	1	40	2	5	
Tursiops truncatus	1	35	1	6	
Tursiops truncatus	1	10	2	7	
Stenella frontalis	1	25	1	4	
Manta birostris	2	2	1 to 2	-	

■ 12 May 2009 ■ 28 May 2009 Distance flown (km) 00 00 000 00 000 Beaufort Sea State





Survey Effort by Beaufort Sea State for May 2009

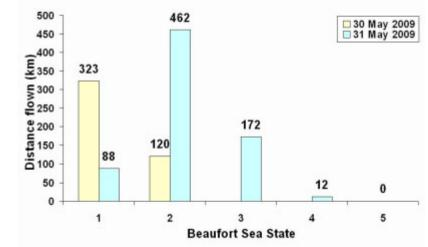
May 30, 2009

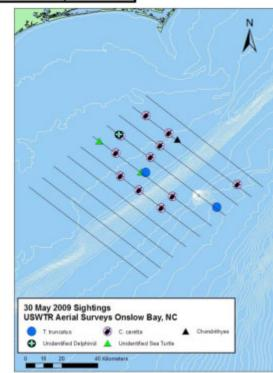
Species	Number of Sightings	Number of Individuals	Beaufort Sea State	Line number
Tursiops truncatus	1	4	1	7
Tursiops truncatus	1	3	1	6
Unidentified Delphinid	1	1	1	7
Sea Turtle	13	13	1 to 2	-
Chondrichthyes	1	1	2	-

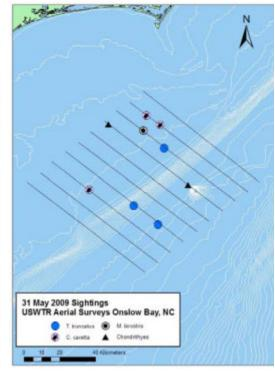
May 31, 2009

Species	Number of	Number of	Beaufort Sea	Line
Species	Sightings	Individuals	State	number
Tursiops truncatus	1	10	2	8
Tursiops truncatus	1	9	2	4
Tursiops truncatus	1	15	2	4
Sea Turtle	3	3	2	-
Chondrichthyes	1	1	1 to 2	-
Manta birostris	1	1	2	-

Survey Effort by Beaufort Sea State for May 2009

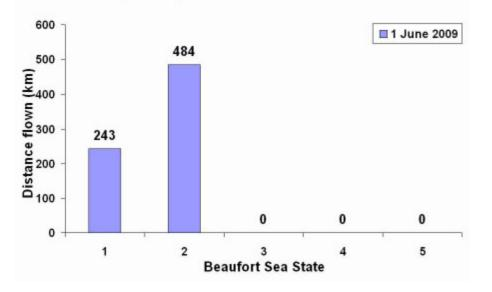


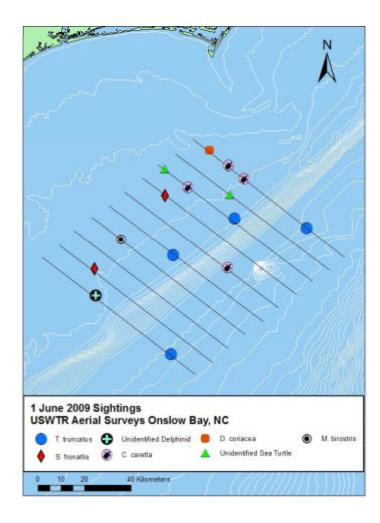




June 1, 2009				
Species		Number of	Beaufort Sea	Line
-	Sightings	Individuals	State	number
Tursiops truncatus	1	3	2	5
Tursiops truncatus	1	2	2	8
Tursiops truncatus	1	28	2	8
Tursiops truncatus	1	35	1	1
Stenella frontalis	1	7	1	7
Stenella frontalis	1	13	1	2
Unidentified Delphinid	1	11	2	1
Sea Turtle	7	7	1 to 2	-
Manta birostris	1	1	1	-

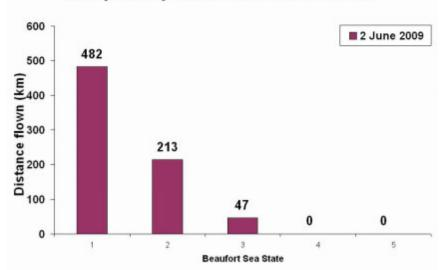


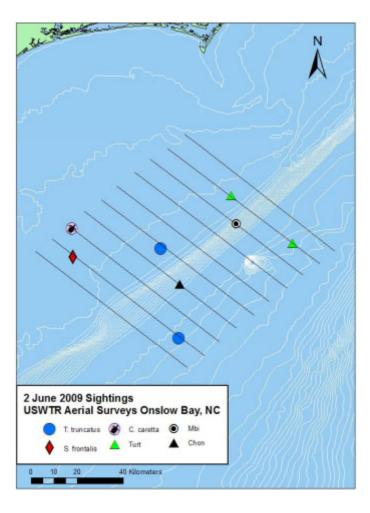




June 2, 2009

Species	Number of Sightings	Number of Individuals	Beaufort Sea State	Line number
Tursiops truncatus	1	8	1	5
Tursiops truncatus	1	25	1	2
Stenella frontalis	1	5	1	2
Sea Turtle	3	3	1 to 2	-
Chondrichthyes	1	1	1	
Manta birostris	1	1	1	-





Survey Effort by Beaufort Sea State for June 2009

VESSEL-BASED SURVEYS AND PASSIVE ACOUSTIC MONITORING OF THE PROPOSED UNDER SEA WARFARE TRAINING RANGE (USWTR) IN ONSLOW BAY, NORTH CAROLINA JULY 2008 THROUGH JUNE 2009



Andrew Read Dave Johnston Kim Urian Danielle Waples Lynne Williams Lesley Thorne Anna-Marie Laura Jennifer Dunn Julia Burrows

Duke University Marine Laboratory 135 Duke Marine Lab Road Beaufort, NC 28516

Submitted to: The Department of the Navy Norfolk, VA

Methodology

Study Area

The study area consists of a box approximately 37% larger than the proposed USWTR; the USWTR area itself is 25 nm (46 km) long and 20 nm (37 km) wide (approximately from NW to SE; Fig. 1). We survey ten 40 nm (74 km) long transect lines oriented parallel to the short axis of the USWTR boundaries and perpendicular to the prevailing bathymetric and oceanographic features influencing the study area. The transect lines are spaced approximately 5 nm (9.3 km) apart. This design yields a total of 400 nm (741 km) of track line available for surveys and all ten transect lines were surveyed by both aerial and shipboard platforms.

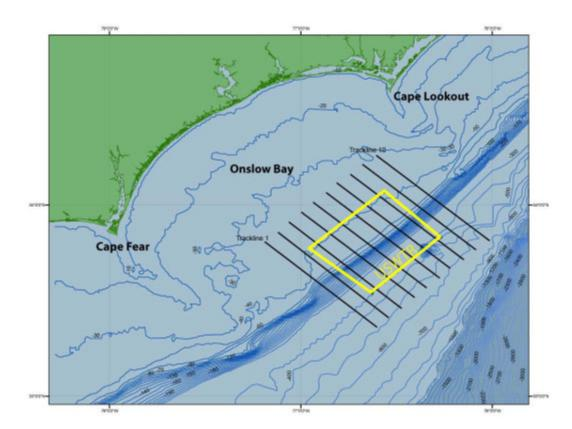


Figure 1. Map of the study area, the proposed Undersea Warfare Training Range (USWTR; yellow box) and bathymetry of Onslow Bay.

Vessel Survey Data Collection

Visual Surveys

Vessel-based survey platforms provide a greater probability of sighting deep-diving species than aerial surveys (Barlow and Gisiner 2006). Shipboard observers are also more likely to be able to confirm species identity, particularly for animals that are difficult to distinguish from the air. Additionally, vessel-based platforms allow for biopsy sampling and photographic identification.

To ensure maximum detection rates, we employed a traditional visual survey approach, supplemented by passive acoustic monitoring using a towed hydrophone array.



Figure 2. Aerial photogrpahs of the F/V *Sensation* (a) and the R/V *Cetus* (b).

Visual surveys for cetaceans and other marine megafauna were conducted from two survey platforms: the F/V *Sensation* (Fig. 2a), a 16m offshore fishing vessel and the R/V *Cetus* (Fig. 2b), a modified 12 m offshore fishing vessel.

Observations were made from the flying bridge (5.0m and 4.2m above waterline for the *Sensation* and *Cetus*, respectively) by naked eye and 7x50 binoculars. At the start of Year One a classroom training exercise was held for all marine mammal observers at the Duke University Marine Laboratory in

Beaufort, NC on April 24th, 2007.

The workshop was led by Ms. Erin LaBrecque, who received training from the Centre for Research into Ecological and Environmental Modeling (CREEM) group at the University of St. Andrews, Scotland, and who has extensive experience as a NOAA shipboard observer. Observers were instructed in line transect theory, field methods, data collection protocols, and species identification. Training of new observers in Year Two continued on an asneeded basis.

Two observers (port and starboard) scanned constantly from straight ahead to 90° abeam either side of the trackline. A center observer monitored the trackline, coordinated with the vessel skipper and acted as data recorder for sightings and environmental conditions. Observations were conducted following standard distance sampling/line transect methods for cetaceans, similar to those employed in Barlow (2006). During ship surveys, the location, species and behavior of each cetacean group were recorded. If turtles were encountered, the location and species were recorded. Each observer estimated group size independently and individual estimates were averaged at the end of the survey to generate an overall estimate of group size. Environmental conditions (weather, sea state, depth and sea surface temperature) were recorded every 30 minutes or more frequently if sighting conditions changed. Both sighting and environmental data were input into an at-sea data collection system (Vis-Survey, developed by Dr. Lance Garrison, NOAA/SEFSC) linked with the onboard GPS.

A shipboard platform allows us to monitor the use of the USWTR and adjacent areas by individual animals using photo-identification techniques. This approach is feasible for sperm whales, beaked whales, humpback whales, bottlenose dolphins, spotted dolphins, pilot whales and Risso's dolphins. Photo identification can provide information on patterns of seasonal, annual and inter-annual residency. Such information will be critical to interpreting any future changes in density in the USWTR area.

Thus, whenever possible, photographs of cetaceans were obtained for species confirmation and individual photo-identification. Photographs were taken with Canon or Nikon digital SLRs (equipped with 100-300 mm zoom lenses) in 24-bit color at a resolution of 3072 X 2048 pixels and saved in jpg format.

Seabird counts were conducted by an experienced observer who recorded seabirds in a 90degree bow-beam arc in a 300-meter strip on the starboard side of the ship (Tasker *et al.* 1984). The observer recorded the time and location of each bird sighting. Species identification, abundance, general behavior (sitting, flying, or foraging), and associations with other marine species were recorded for each sighting. The presence of ship-following birds was noted separately to avoid biases in quantitative analyses.

Passive Acoustic Monitoring

Passive acoustic data were collected in the proposed range using two methods: towed hydrophone array and bottom-mounted recorder.

Towed Array

A four-element array was towed behind the survey vessel at a speed of 10 knots to allow acoustic detection of nearby cetaceans. The towed array (Seiche Instruments, UK) consisted of four hydrophone elements with approximate linear sensitivity to frequencies between 1kHz and 100 kHz. The array was towed 150m behind the vessel and acoustic signals were routed to an analog-to-digital converter/mixer (MOTU Traveler, MOTU, Cambridge, MA) sampling at 192 kHz. These signals were then passed to two personal laptop computers outfitted with software for real-time visualization/recording (*Ishmael* 1.0) and spatial localization (*WhalTrak* 2.0) of cetacean sounds. A trained acoustician monitored the array and made recordings of all potential cetacean sounds detected, as well as other novel sounds. When possible, the acoustician attempted to localize cetacean vocalizations with time difference of arrival (TDOA) techniques involving two or more hydrophone elements and using *Ishmael* and *Whaltrak* software.

Bottom-mounted Recorder

To collect a time-series of acoustic data in the USWTR study area, a High Frequency Acoustic Recording Package or HARP (Wiggins and Hildebrand 2007) was employed. This instrument combined high and low frequency hydrophone elements for detecting the vocalizations of both odontocete and mysticete whales and sampled at rates high enough to capture the echolocation clicks of many odontocetes. The HARP was deployed near the center of the USWTR box, close to the 200 m shelf break. In Year Two the second deployment was at 33.811°N and -76.428°W at a depth of 232 m; and the third deployment was at 33.790°N and -76.519°W at a depth of 174 m (see Fig. 3). In all deployments, the instrument was programmed to record at a sample rate of 200 KHz for five-minute periods separated by an inactive interval of five minutes.

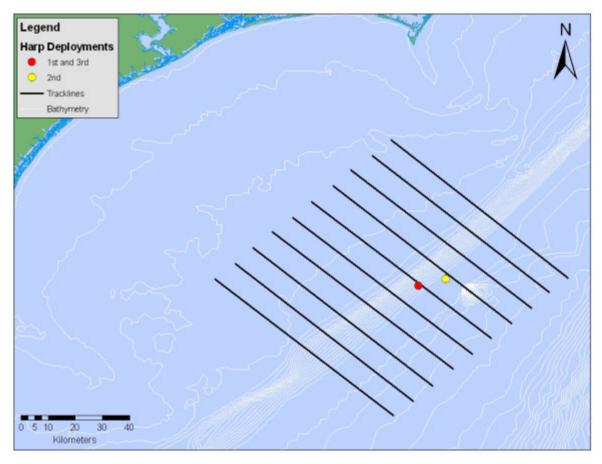


Figure 3. Location of HARP deployments in Onslow Bay, NC.

Data Analysis

Vessel survey effort and sighting data were compiled and mapped using ArcGIS 9.2 to illustrate the location of effort and sightings within the study area. In addition, the statistical distributions of survey effort, sea state and marine mammal sightings by synoptic depth and sea surface temperature were examined using JMP 8.0. The sighting data (including radial distance and bearing estimates for each cue) were forwarded to the CREEM at the University

of St. Andrews, UK for density estimation. Vessel based survey tracks and sighting locations from June-December 2007 have been posted on OBIS-SEAMAP (<u>http://seamap.env.duke.edu/</u>).

Acoustic Analysis

Towed hydrophone array recordings were analyzed with the sound analysis software program *Adobe Audition 2.0.* Selections of whistles and clicks with positive species identifications from concurrent visual observations were saved for future analysis of species-specific patterns. Discriminant function analyses (DFAs) will be performed to look for species-specificity in the whistles after measuring several parameters including, but not limited to, start, end, minimum, and maximum frequency; duration; number of inflection points; and number of steps. This approach is similar to that used by Oswald *et al.* (2003). We also plan to look for species-specific patterns, such as consistent peaks and notches, in the recorded clicks using techniques, similar to those employed by Soldevilla *et al.* (2008). Analyses of variance (ANOVAs) will be used to examine if there are species-specific frequency differences in peaks and notches of echolocation clicks. In addition, techniques that combine both whistles and clicks into a single Classifying analysis will be explored, such as combining certain parameters of each call type into a single DFA. Inclusion of both call types may increase classification rates.

Marine mammal sounds were located in the HARP data using Long-Term Spectral Averages (LTSAs; Wiggens and Hildebrand 2007). LTSAs provide a way to examine hours to weeks of data on the same spectrogram, allowing for rapid review of large data sets. LTSAs made using a MATLAB-based acoustic program called *Triton* (Hildebrand Lab at Scripps Institution of Oceanography) were used to look for odontocete whistle and click events in the HARP data from the second (30 May 2008 – 10 September 2008) and third deployments (24 April 2009 – 9 August 2009; Fig. 4). These LTSAs were manually inspected in *Triton* for high-energy locations denoting whistle and click events. Whistle and click detectors built into the *Triton* software will be used to help find additional vocal events.

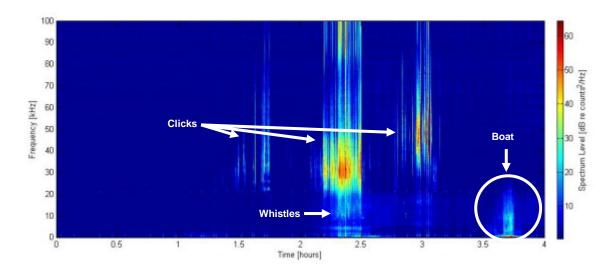


Figure 4. Example of a Long-Term Spectral Average (LTSA) produced using Triton software. This LTSA shows instances of unidentified odontocete vocalizations (clicks and whistles).

Once all whistles have been detected using both methods, loud and clear whistles with acceptable signal-to-noise ratios will be chosen for further analysis. The same parameters used in determining species-specific differences will be measured in these newly selected whistles. These values will then be processed using a combination of DFAs and Classification and Regression Trees (CART) to determine to which species the whistles most likely belong.

Once all click events have been detected, we will select one click from each click train for further analysis. The selected clicks will be examined for peaks and notches that occur within frequency ranges determined by towed array data for different species (if found). This examination will help determine which species produced the clicks.

At this point, for those instances when both whistles and clicks are detected in a single vocal event, the predicted species identification for both the whistles and clicks from that same event will be compared to determine if the same species was selected. In addition to determining the likely vocalizing species in this way, exploratory techniques that combine both whistles and clicks into a single classifying analysis will be tested.

Over the next few months, the HARP data from all three HARP deployments will be decimated to look for baleen whales. Once these analyses are complete and (1) all calls present in the HARP data have been found and (2) the species to which those calls most likely belong have been determined, the vocal events will be sorted by species to look for diel and seasonal patterns in their vocalizations.

Data Storage

All acoustic, visual survey and photographic data are archived on digital media and backed up on a Duke University network server.

Results

Vessel Survey Effort

Between 1 July 2008 and 30 June 2009, 21.75 tracklines were surveyed (Table 1) totaling approximately 102 hours of marine mammal surveys (85 hours on effort, 17 hours off effort) and 70 hours of on effort seabird surveys.

Surveys were conducted in Beaufort Sea States 0 to 4. Most survey effort (73%) was conducted in Beaufort 2 and 3; 19% of effort was conducted in optimal (Beaufort 0 and 1) sighting conditions (Fig. 5).

Table 1. Vessel survey effort. Year 1 includes June 2007 through June 2008. Year 2includes July 2008 through June 2009.

Trackline	Year 1	Year 2
1	0.66	1
2	1.5	2
3	3	3
4	4	2
5	4	4
6	3	1.75
7	4.25	1
8	2.25	1.25
9	3	4
10	3.5	1.75
Total	29.16	21.75

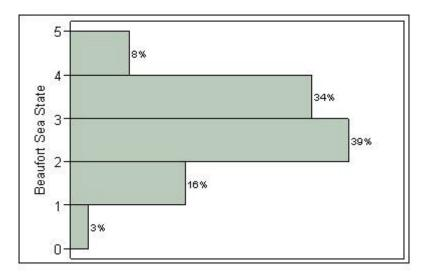


Figure 5. Distribution of sea state conditions (% of total effort) for vessel surveys during Year Two.

Marine Mammal and Sea Turtle Line Transect Sightings

Thirty-three marine mammal sightings were made during vessel surveys (29 while on effort, 4 while off effort) in Year Two (Table 2). Two species of cetaceans were detected visually in the study area: bottlenose dolphins (*Tursiops truncatus*, n=14; all on effort) and Atlantic spotted dolphins (*Stenella frontalis*, n=17; 14 on effort). In addition, the crew made two sightings of unidentified delphinids (one on effort). No mixed-species groups were observed (Table 3). The sightings per unit effort was, not surprisingly, highest in a Beaufort Sea State of 0, but sightings were consistently made in conditions as high as Beaufort 4 (Figure 6).

A total of 49 loggerhead sea turtle (*Caretta caretta*) were sighted during vessel surveys (43 on effort, 6 off effort) from 1 July 2008 through 30 June 2009 (Table 2, Table 4, Fig. 12).

Date	Vessel	Trackline	Depth (m)	Temp (°C)	emp (°C) Species		Effort
7/2/08	Cetus	9	n/a	n/a	Caretta caretta	1	On
7/2/08	Cetus	9	n/a	n/a	Caretta caretta	1	On
7/2/08	Cetus	9	99.0	20.0	Caretta caretta	1	On
7/15/08	Sensation	3	521.2	28.8	28.8 Tursiops truncatus		On
7/16/08	Sensation	5	23.4	29.3	Tursiops truncatus	2	On
7/16/08	Sensation	5	42.6	29.2	Tursiops truncatus	2	On
7/25/08	Cetus	7	n/a	n/a	Tursiops truncatus	31	On
7/25/08	Cetus	7	n/a	n/a	Caretta caretta	1	On
7/25/08	Cetus	7	n/a	n/a	Stenella frontalis	5	On
8/12/08	Sensation	1	374.9	28.2	Tursiops truncatus	42	On
8/15/08	Sensation	5	n/a	n/a	Caretta caretta	1	On
8/15/08	Sensation	5	34.7	27.9	Stenella frontalis	2	On
8/19/08	Sensation	2	294.4	28.4	Tursiops truncatus	90	On
8/27/08	Sensation	8	35.8	28.2	Unid. Delphinid	2	Off
8/27/08	Sensation	10	482.8	28.6	Unid. Delphinid	2	On
8/27/08	Sensation	8	34.9	28.2	Stenella frontalis	4	On
9/29/08	Sensation	9	40.2	26.3	Caretta caretta	1	On
9/29/08	Sensation	9	36.0	26.2	Stenella frontalis	4	On
9/29/08	Sensation	9	33.3	26.1	Caretta caretta	1	Off
9/29/08	Sensation	9	33.3	26.1	Stenella frontalis	7	On
11/24/08	Cetus	9	39.7	24.3	Stenella frontalis	6	On
11/24/08	Cetus	9	36.9	23.5	Stenella frontalis	5	On
2/21/09	Sensation	5	43.9	17.7	Caretta caretta	1	On
2/21/09	Sensation	5	37.1	16.1	Caretta caretta	1	On
2/21/09	Sensation	5	35.8	16.1	Caretta caretta	1	On
2/21/09	Sensation	5	40.0	16.0	Caretta caretta	1	On
2/21/09	Sensation	5	42.4	16.4	Caretta caretta	1	On
2/21/09	Sensation	5	42.2	16.7	Caretta caretta	1	On
2/21/09	Sensation	5	43.0	16.9	Caretta caretta	1	On
2/21/09	Sensation	5	43.3	17.3	Caretta caretta	1	On
2/21/09	Sensation	5	245.1	19.9	Tursiops truncatus	4	On
2/21/09	Sensation	5	43.0	16.9	Caretta caretta	1	On
2/25/09	Sensation	6	70.2	17.6	Caretta caretta	1	On
2/25/09	Sensation	6	34.7	14.6	Tursiops truncatus	2	On
3/5/09	Sensation	3	47.9	19.1	Caretta caretta	1	On
3/5/09	Sensation	3	41.3	17.4	Caretta caretta	1	On
3/5/09	Sensation	3	47.9	19.1	Caretta caretta	1	On
3/5/09	Sensation	3	33.5	14.9	Caretta caretta	1	On
3/5/09	Sensation	3	34.0	15.2	Caretta caretta	1	On
3/5/09	Sensation	3	36.8	15.7	Caretta caretta	1	On
3/5/09	Sensation	3	42.8	18.4	Caretta caretta	1	On
3/5/09	Sensation	3	43.2	19.1	Caretta caretta	1	On

Table 2. Vessel-based cetacean and sea turtle sightings made in the USWTR study area, July 2008 through June 2009.

3/5/09	Sensation	3	43.5	19.1	Caretta caretta	1	On
3/5/09	Sensation	3	43.7	19.1	Caretta caretta	1	On
3/5/09	Sensation	3	44.1	19.1	Caretta caretta	1	On
3/5/09	Sensation	3	63.5	19.6	Caretta caretta	1	On
3/5/09	Sensation	3	37.5	15.3	Caretta caretta	1	On
4/24/09	Cetus	8	39.9	23.8	Stenella frontalis	3	On
4/24/09	Cetus	8	37.4	23.8	Caretta caretta	1	On
4/24/09	Cetus	8	31.8	22.2	Stenella frontalis	17	On
4/24/09	Cetus	8	34.3	22.2	Caretta caretta	1	On
4/24/09	Cetus	8	37.3	24.4	Caretta caretta	1	On
4/24/09	Cetus	8	37.9	23.8	Caretta caretta	1	On
4/24/09	Cetus	8	39.0	23.8	Stenella frontalis	3	On
4/24/09	Cetus	8	39.9	23.8	Caretta caretta	1	On
4/24/09	Cetus	8	39.9	23.8	Caretta caretta	1	Off
4/27/09	Sensation	4	33.3	22.1	Caretta caretta	1	On
4/27/09	Sensation	4	35.3	22.1	Stenella frontalis	5	On
4/27/09	Sensation	4	35.1	22.1	Caretta caretta	1	Off
4/27/09	Sensation	4	34.0	21.9	Caretta caretta	1	Off
4/27/09	Sensation	4	42.8	21.6	Stenella frontalis	26	Off
4/27/09	Sensation	4	36.8	22.1	Caretta caretta	1	On
4/27/09	Sensation	4	37.7	21.9	Caretta caretta	1	On
4/27/09	Sensation	4	407.8	23.8	Tursiops truncatus	6	On
4/27/09	Sensation	4	33.5	21.9	Caretta caretta	1	On
4/27/09	Sensation	4	35.8	21.9	Caretta caretta	1	On
4/28/09	Sensation	2	33.5	22.7	Stenella frontalis	3	Off
4/28/09	Sensation	2	63.3	24.4	Caretta caretta	1	On
4/28/09	Sensation	2	34.2	22.1	Tursiops truncatus	3	On
4/28/09	Sensation	2	34.0	22.3	Caretta caretta	1	Off
4/28/09	Sensation	2	33.3	22.2	Caretta caretta	1	Off
4/29/09	Sensation	5	35.7	22.0	Stenella frontalis	11	Off
4/29/09	Sensation	5	409.7	26.0	Tursiops truncatus	26	On
4/29/09	Sensation	5	51.2	25.5	Stenella frontalis	12	On
6/1/09	Sensation	3	235.9	26.1	Tursiops truncatus	4	On
6/1/09	Sensation	3	223.1	26.1	Tursiops truncatus	3	On
6/1/09	Sensation	3	158.4	25.7	Tursiops truncatus	8	On
6/2/09	Cetus	10	49.3	9.9	Caretta caretta	1	On
6/2/09	Cetus	10	40.8	9.9	Stenella frontalis	27	On
6/2/09	Cetus	10	33.9	9.9	Caretta caretta	1	On
6/24/09	Cetus	9	35.0	9.0	Stenella frontalis	26	On
6/24/09	Cetus	9	30.3	9.0	Caretta caretta	1	On

Table 3. Number of cetacean sightings and mean group size for Year 1 and Year 2 for each species observed.

	Sig	htings	
Species	Year 1	Year 2	Mean Group Size
Globicephala sp.	1	0	40
Grampus griseus	3	0	35.7
Stenella frontalis	6	17	8.7
Tursiops truncatus	23	14	10.8
Unid. Delphinid	3	2	1.6
Total:	36	33	

 Table 4. Number of sea turtle sightings per year for each species observed.

	Sigh	tings
Species	Year 1	Year 2
Caretta caretta	19	49
Unid. Turtle	1	0
Total:	20	49

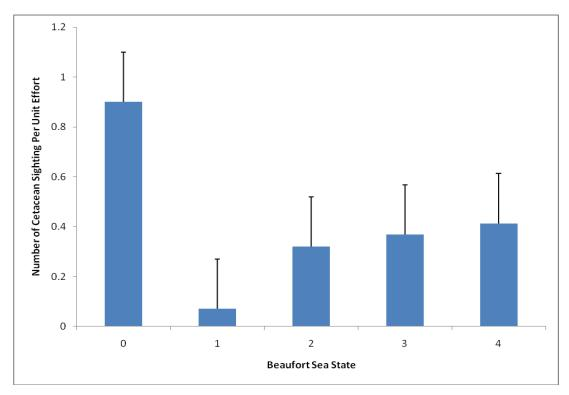


Figure 6. Number of cetacean sightings in Year Two corrected for hours on effort in each Beaufort sea state.

Descriptive statistics for bottlenose dolphins and spotted dolphins are presented in Figures 7 and 8 respectively. In general, bottlenose dolphins were detected in waters deeper than spotted dolphins (mean water depth of 217m *versus* 38m respectively). Mean group size for bottlenose dolphins was slightly greater than for spotted dolphins (15 *versus* 10 individuals per group).

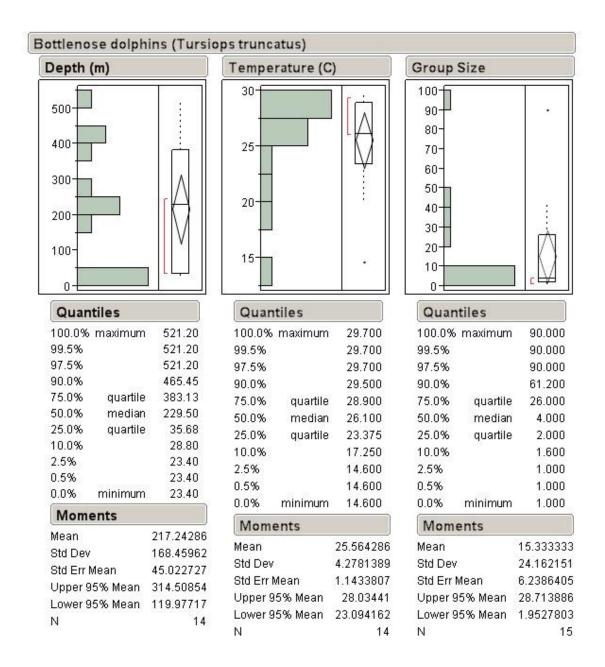


Figure 7. Descriptive statistics for depth, sea surface temperature, and group size estimates for bottlenose dolphin (*Tursiops truncatus*) sightings during vessel line transects surveys in the USWTR study area (July 2008 through June 2009).

Depth (m)		Tempe	rature (C)	Group	Size	J
50-	•	25			30 25		
45					20		
40		20		- V.	15		Å
35		10		:	5	t al	Ă
Quantiles		Quan	tiles		Quan	itiles	
100.0% maximum	51.200	100.0%	maximum	28.200	100.0%	maximum	27.000
99.5%	51.200	99.5%		28.200	99.5%		27.000
97.5%	51.200	97.5%		28.200	97.5%		27.000
90.0%	45.320	90.0%		27.990	90.0%		26.200
75.0% quartile	39.850	75.0%	quartile	25.950	75.0%	quartile	14.500
50.0% median	35.850	50.0%	median		50.0%	median	
25.0% quartile	34.750	25.0%	quartile	22.025	25.0%	quartile	3.500
10.0%	32.850	10.0%	68	9.630	10.0%	1	2.800
2.5%	31.800	2.5%		9.000	2.5%		2.000
0.5%	31.800	0.5%		9.000	0.5%		2.000
0.0% minimum	31.800	0.0%	minimum	9.000	0.0%	minimum	2.000
Moments	27.524.25	Mom	ents		Mom	ents	
Mean Otd Dou	37.53125	Mean		22.425	Mean		9.7647059
Std Dev	4.7411277	Std Dev		5.4600977	Std Dev		8.7929618
Std Err Mean	1.1852819	Std Err I	Viean	1.3650244	Std Err I	Mean	2.1326065
Upper 95% Mean	40.057619		5% Mean	25.334481	1012-001	95% Mean	14.28563
Lower 95% Mean	35.004881	202.01.0313	5% Mean	19.515519		95% Mean	5.2437821
N	16	N		16	N		17

Figure 8. Descriptive statistics for depth, sea surface temperature, and group size estimates for Atlantic spotted dolphins (*Stenella frontalis*) sightings during vessel line transects surveys in the USWTR study area (July 2008 through June 2009).

Distributions and Habitat Associations of Cetaceans

The distributions of marine mammal sightings, by species, are presented in Figures 9 through 11. In general, spotted dolphin sightings were restricted to shallow shelf waters, whereas bottlenose dolphin distributions ranged over a large area with most animals detected in deeper waters. This trend was consistent in both years of the monitoring program.

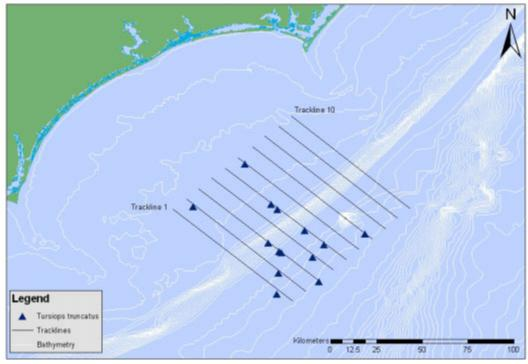


Figure 9. Distribution of bottlenose dolphin (*Tursiops truncatus*) sightings made during vessel-based surveys in Onslow Bay, NC, July 2008 through June 2009.

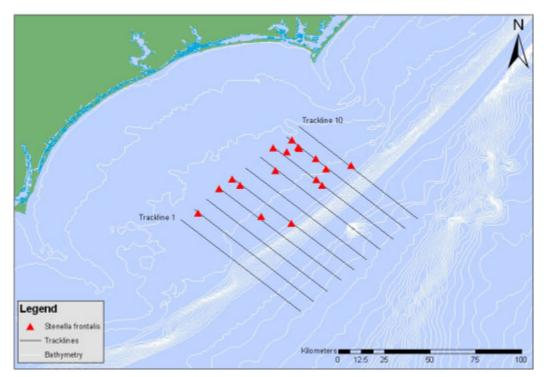


Figure 10. Distribution of Atlantic spotted dolphin (*Stenella frontalis*) sightings made during vessel-based surveys in Onslow Bay, NC, July 2008 through June 2009.

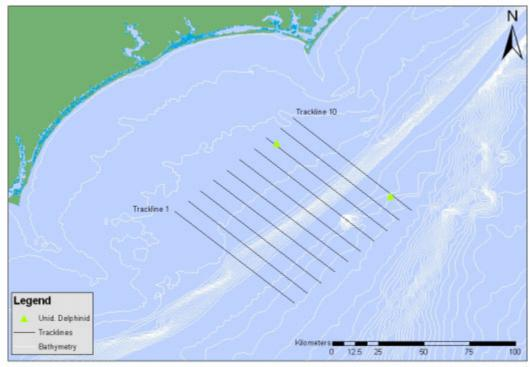


Figure 11. Distribution of other cetacean sightings made during vessel-based surveys in Onslow Bay, NC, July 2008 through June 2009.

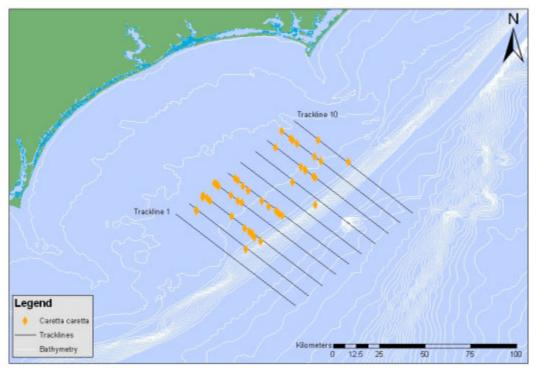


Figure 12. Distribution of loggerhead sea turtle (*Caretta caretta*) sightings made during vessel-based surveys in Onslow Bay, NC, July 2008 through June 2009.

Seasonality of Effort and Sightings

Due to unfavorable survey conditions, there was no effort in four months during Year Two. Trends in seasonality are therefore difficult to interpret (Figs. 13,14). Sea turtle presence appears to peak in February through April, however with no survey effort in January and May this apparent peak may be exaggerated.

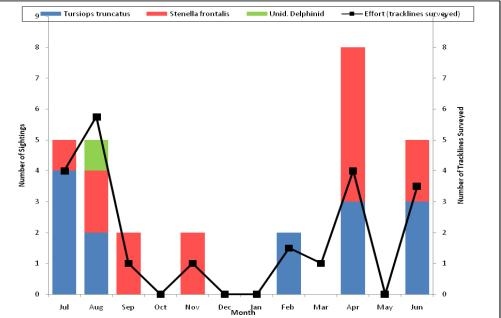


Figure 13. Number of cetacean sightings by month and effort (number of tracklines surveyed) in Year Two.

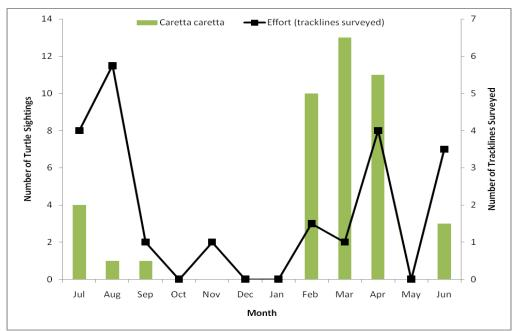


Figure 14. Number of turtle sightings by month displayed with effort (number of tracklines surveyed) in Year Two.

Photographic Effort

Approximately 970 digital images were taken for species confirmation and individual identification. Every attempt was made to photograph all animals encountered, primarily to validate species identification, but also to develop photo-identification catalogs for cetacean species in Onslow Bay. Of the 33 cetacean sightings recorded in Year Two, images were obtained from all but seven encounters. In addition, images taken during the vessel-based surveys have been used to identify diagnostic features and for comparison with images taken on the aerial surveys to improve species identification.

Images taken during surveys in Onslow Bay in Year Two were added to photo-identification catalogs for bottlenose and spotted dolphins. In Year Two, more groups of spotted dolphins were encountered and 26 new identifications were added to the catalog of spotted dolphins (Table 6). However, no pilot whales or Risso's dolphins were observed during the reporting period for Year Two (Tables 5 and 6).

To date, there have been no re-sightings of any individuals photographed, within years or between years. Images of bottlenose and spotted dolphins identified from the USWTR surveys were compared to dorsal fin images taken during monthly surveys conducted in 2000-2003 in the coastal waters up to 15 miles offshore from Masonboro Inlet to New River Inlet. Although there were re-sightings of animals within those surveys, no matches were found to the dolphins identified from the USWTR surveys. Images of the dorsal fins of stranded cetaceans were also compared to photo-identification catalogs for Onslow Bay, but no matches have been found to date.

surveys in Onslow Day, sury 2000 through sure 2009.					
Species	Sightings	Images	Unique IDs	Total Catalog Size	
Tursiops truncatus	14	271	26	78	
Stenella frontalis	17	698	26	29	

Table 5. Number of individual identifications from images taken during vessel-basedsurveys in Onslow Bay, July 2008 through June 2009.

Table 6. Comparison of photo-identification effort between Year 1 (June 2007-July2008) and Year 2 (July 2008 through June 2009).

	Year 1			Year 2		
			Unique			Unique
	Sightings	Images	IDs	Sightings	Images	IDs
Tursiops truncatus	24	472	52	14	271	26
Stenella frontalis	5	76	3	17	698	26
Globicephala spp.	1	105	8	0	0	0
Grampus griseus	2	182	5	0	0	0

Passive Acoustic Monitoring

From 1 July 2008 to 30 June 2009, 17 USWTR line-transect surveys were conducted with the towed hydrophone array. During these surveys, 20 groups of animals positively identified by the visual observers were recorded. Of these 20 groups, seven were visually identified as offshore bottlenose dolphins and 13 were identified as Atlantic spotted dolphins (Table 7). Further spectral analysis (measuring different parameters mentioned above) will be conducted over the next few months.

Table 7. Number of recordings made using towed array between 1 July 2008 – 30 June 2009. Total monitoring time was 70.6 hours.

Species	Total # of Days Detected	Total # of Detections	Total Duration of Recordings (h:mm)
Stenella frontalis	10	13	6:07
Tursiops truncatus	6	7	3:52
Unidentified	9	15	4:45

During this past year, the HARP data from the second and third deployments have been analyzed using LTSAs to look for high-energy events (such as whistles and clicks). In the second HARP deployment 595 marine mammal vocal events and 19 mid-frequency sonar events were found. Most of the marine mammal vocal events have not yet been identified to species (more *in situ* data collection with the towed array is needed), but it was possible to classify eight events as probable sperm whales (one of which consisted of a coda), one as a probable pilot whale, and 20 as probable Risso's dolphins (see Figure 15 for an example of Risso's clicks found in both the towed array and HARP data). The duration of the 595 odontocete vocal events in the second HARP ranged from one minute to just over 10.5 hours, with an average duration of 35 minutes. In the third HARP deployment 399 marine mammal vocal events were found using the LTSAs. As with the data from the second HARP deployment, most of the marine mammal vocal events have not yet been identified to species, but it was possible to classify eight events as probable sperm whales, seven as probable Risso's dolphins, and one as a possible beaked whale. The duration of the 399 odontocete vocal events in the third HARP ranged from one minute to just over 8.5 hours, with an average duration of 36 minutes. These results are summarized in Table 8 and Figures 16-21.

Table 8. Number of days recorded and total number, number of days with, and percentage of hours with vocal events for all HARP deployments to date.

per centage of nours with vocar events for an infinite deployments to date.					
HARP	# Days	# Days with	# Hours	# 1-Hr Bins with	Total # of
Deployment	Recorded	Vocal Events	Recorded	Vocal Events	Vocal Events
1	99	95	2344	924	561
2	104	100	2473	769	595
3	107	93	2559	540	399

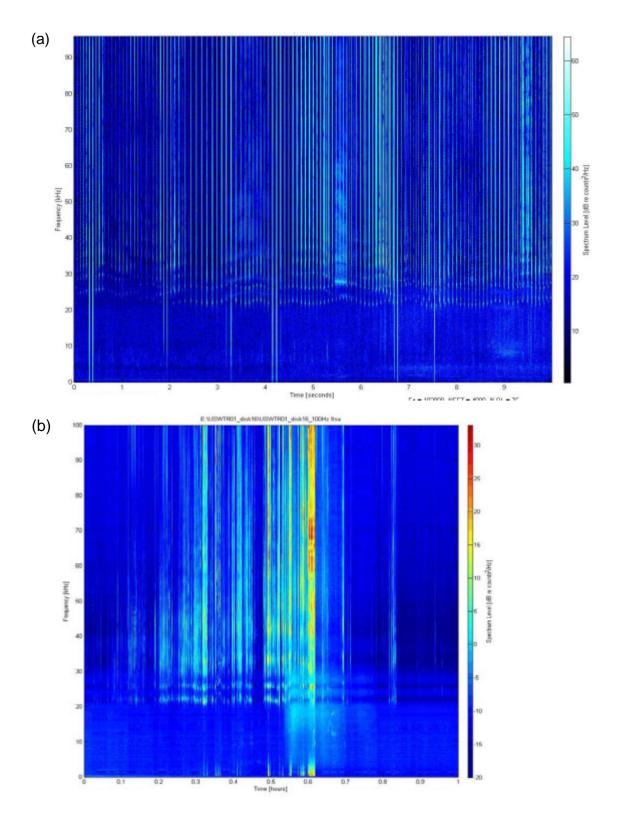


Figure 15. Spectrograms showing (a) Risso's clicks recorded on the towed array and (b) probable Risso's clicks recorded on the HARP. Similar patterns have been described for Risso's dolphins off Southern California (Soldevilla *et al.* 2008).

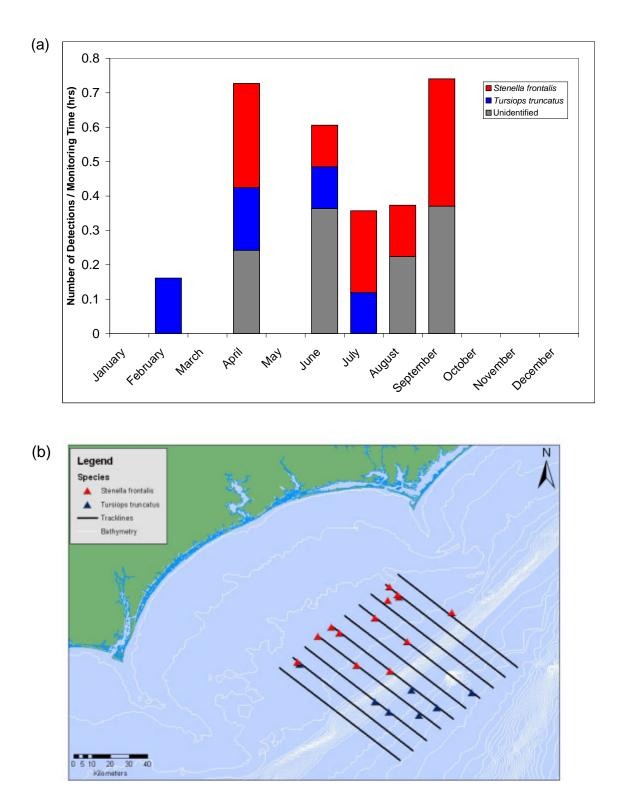


Figure 16. (a) Number of detections from the HARP per monitoring time (hrs) for each species by month and (b) distribution of known species recorded by the array and positively identified by visual observers.

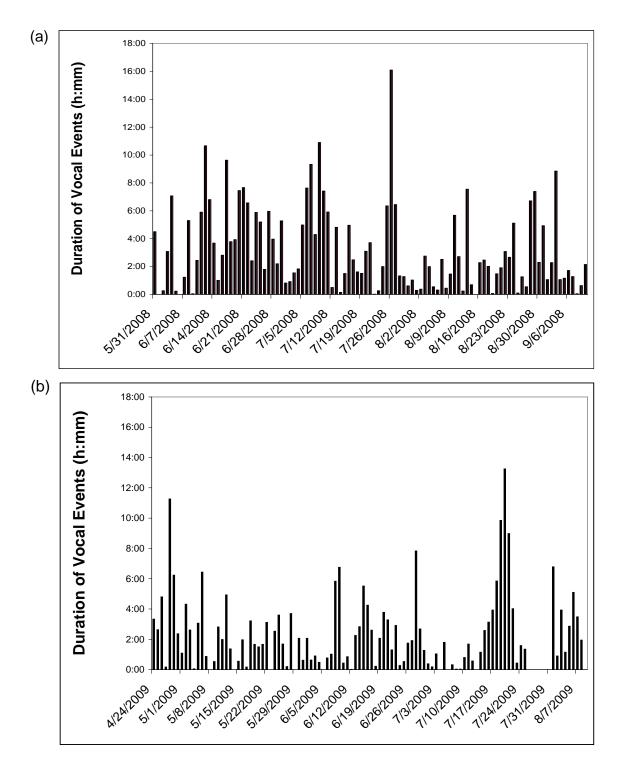


Figure 17. Total duration of vocal events (whistles and clicks) for each day during the (a) second HARP deployment and (b) third HARP deployment. Vocal events were found using LTSAs.

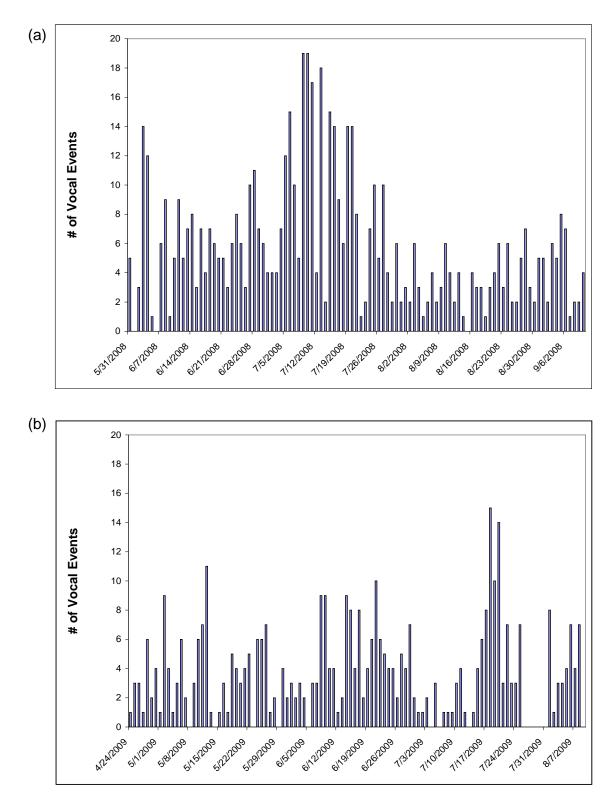


Figure 18. Total number of vocal events (whistles and clicks) for each day during (a) **the second HARP deployment and (b) the third HARP deployment.** Vocal events were found using LTSAs.

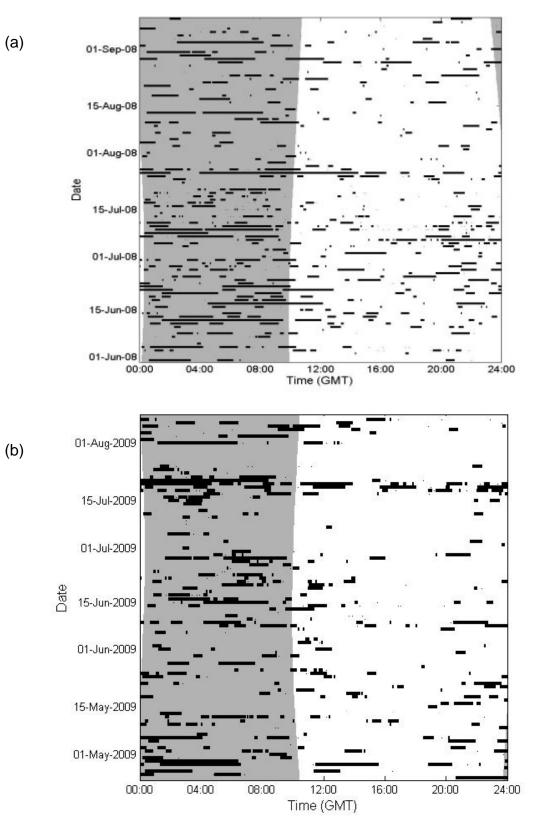


Figure 19. Time of vocal events for (a) the second HARP deployment and (b) the third HARP deployment. Shading indicates periods of darkness, determined from the U.S. Naval Observatory (http://aa.usno.navy.mil).

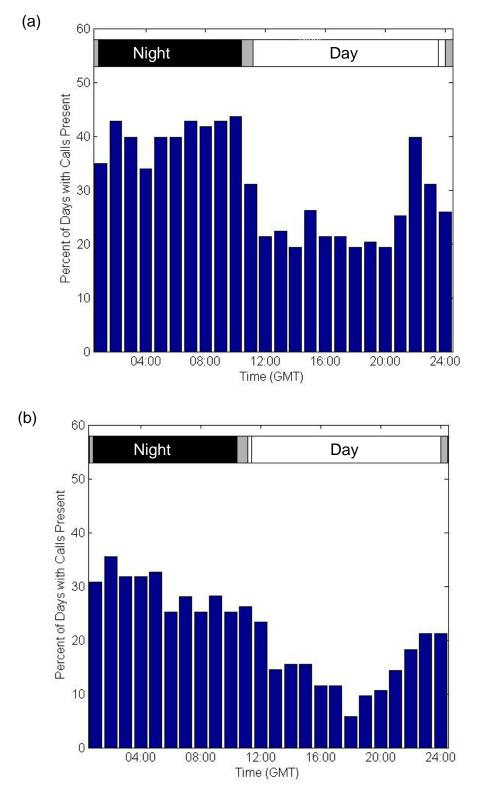


Figure 20. Number of days with calls (normalized by total number of hours recorded by each HARP) by time of day (GMT) for (a) the second HARP deployment and (b) the third HARP deployment.

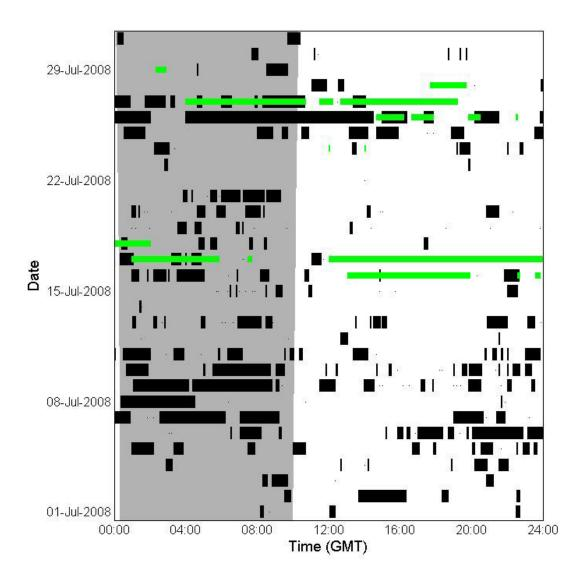


Figure 21. Time of vocal events (black bars) and sonar events (green bars) for the second HARP deployment during July 2008. Shading indicates periods of darkness, determined from the U.S. Naval Observatory (http://aa.usno.navy.mil).

Seabird Observations

During Year Two of Onslow Bay surveys, a total of 788 birds were recorded in approximately 70 hours of seabird observations (Table 9). The sightings-per-unit-effort (SPUE) ranged between 0.72 and 61.64 and was highest in February. A total of 23 bird species were identified, with the largest number of species observed during the months of August 2008 and April 2009. The highest diversity values were observed in July and August of 2008, and in April and June of 2009.

Table 10 shows the species of seabird observed in each survey month. Cory's Shearwaters (*Calonectris diomedea*) were the most commonly sighted species, but Greater Shearwaters (*Puffinus gravis*), Common Terns (*Sterna hirundo*) and Wilson's Storm Petrels (*Oceanites oceanicus*) were also observed frequently. Phalaropes (*Phalaropus* sp.) were also common though it was often not possible to identify these birds to the species level.

The mean depth, sea surface temperature and distance to continental shelf for each observed seabird species is shown in Table 11. Most bird species were associated with warmer Gulf Stream waters, but Northern Fulmars (*Fulmarus glacialis*), Red Phalaropes (*Phalaropus fulicarius*) and Northern Gannets (*Morus bassanus*) were observed in cooler shelf waters. Black-capped Petrels (*Pterodroma hasitata*) and Wilson's Storm Petrels were typically observed in deep waters closer to the continental shelf. The distribution of seabirds observed during surveys in Onslow Bay is shown in Figures 22 through 26.

Figure 27 shows the seasonal SPUE by species in Onslow Bay during both years of seabird surveys. Overall, the highest SPUE values were observed in the fall, followed by the winter and spring. The lowest values of SPUE were observed in summer. Cory's Shearwaters and Common Terns comprised a large proportion of the fall SPUE, whereas Phalaropes accounted for a large proportion of the winter SPUE. Sightings were more evenly distributed among species in the summer and spring. Audubon's Shearwaters (*Puffinus Iherminieri*), Greater Shearwaters, Cory's Shearwaters and unidentified Shearwater species were most frequently observed in the summer, but also observed in spring. Black-capped Petrels, Wilson's Storm Petrels and unidentified Phalarope species were observed during spring months.

Table 9. Seabird sighting statistics by month during surveys in Onslow Bay, NC from June 2008 through June 2009. The sighting per unit effort (SPUE) was calculated by dividing the total number of birds observed by the total number of hours surveyed, while diversity was calculated using the Shannon Diversity Index.

Month	Number of Species Observed	Total Number of Birds Observed	Diversity	Total Hours Surveyed	SPUE by Month
Jun-08	5	35	1.17	7.83	4.47
Jul-08	8	49	1.69	14.95	3.28
Aug-08	12	156	1.48	19.68	7.93
Sep-08	5	146	1.11	4.57	31.97
Nov-08	1	2	0.00	2.77	0.72
Jan-09	1	3	0.00	0.63	4.74
Feb-09	8	187	1.17	3.05	61.64
Apr-09	12	195	1.74	14.78	13.19
Jun-09	6	14	1.63	1.12	12.54
OVERALL	23	788	1.11	69.38	15.61

surveys in Onsiow	•									
Month Audubon's Shearwaters	Jun-08	Jul-08	Aug-08	Sep-08	Nov-08	Jan-09	Feb-09	Apr-09	Jun-09	TOTAL
(Puffinus Iherminieri)	10	5	13	1			5	7	3	44
Cory's Shearwaters										
(Calonectris diomedea)	12	11	56	50				0	2	131
Greater Shearwaters (Puffinus gravis)	1	4	7					62		74
Manx Shearwaters										
(Puffinus puffinus)	0	1	0	10		1	2	1	1	16
Unidentified Shearwaters	0	4.4	10	5			4	6	4	36
(Puffinus sp.) Black-capped Petrels	2	11	10	5			1	6	1	50
(Pterodroma hasitata)	0		1	9				13		23
Leach's Petrel										
(Oceanodroma leucorhoa)	0		0					0	1	1
Wilson's Storm Petrels	0		0					0	1	
(Oceanites oceanicus)	2	12	3					48	1	66
Unidentified Storm	0	4	0					6	4	8
Petrels Bridled Terns	0	1	0					6	1	0
(Onychoprion										
anaethetus)	0	1	33					2		36
Sooty Terns (Onychoprion fuscatus)	0	1	1					5		7
Arctic Tern (Sterna	0	· · ·						5		
paradisaea)	0		1					2	4	7
Black Tern (Chlidonias										0
niger) Common Tern (Sterna	0		0					0		U
hirundo)	0		2	70				4		76
Unidentified Tern	0		5					8		13
White-tailed Tropicbirds	0		5					0		15
(Phaethon lepturus)	1		0					0		1
Parasitic Jaeger										
(Stercorarius parasiticus)	0		1					3		4
Pomarine Jaeger	0							5		-
(Stercorarius pomarinus)	0		0					14		14
Unidentified Jaeger	0		0					6		6
(Stercorarius sp.) Red Phalarope	0		0					0		0
(Phalaropus fulicarius)	0		0				31	2		33
Red-necked Phalarope	-									3
(Phalaropus lobatus) Unidentified Phalarope	0	2	1					0		3
(Phalaropus sp.)	6		20				74	0		100
Northern gannet (Morus										
bassanus)	0		0				2	0		2
Northern fulmar (Fulmarus glacialis)	0		0				2	0		2
Herring gull (Larus	<u> </u>						-			
argentatus)	0		0				3	0		3
Bonaparte's Gull (Chroicocephalus										
philadelphi)	0		0				64	0		64
Unidentified Gull	0		0		2	2	1	0		5
					۷	۷				
Common Loon	0		0				1	0		1
Falcon (Falco sp.)	0		0					0		0
Great Blue Heron (Ardea herodias)	0		1					0		1
Mourning Dove (Zenaida	U		1					0		
macroura)	0		0					0		0
Unidentifed bird	1		1				2	3		7
Unidentified swallow	0	1					_	0		0
			0							
Unidentified sparrow	0		0	1				0		1
Unidentified sandpiper	0		0					3		3
TOTAL	35	49	156	146	2	3	188	195	14	788
				140	-	<u> </u>	100	100		

Table 10: Seabird sightings by month from June 2008 through June 2009 during surveys in Onslow Bay, NC.

Species	Mean SST	Mean depth (m)	Mean distance to shelf (km)
Audubon's Shearwater (<i>Puffinus Iherminieri</i>)	78.70	-284.65	54.09
Black Tern (Chlidonias niger)	77.80	-217.67	66.37
Black-capped Petrel (Pterodroma hasitata)	78.83	-529.41	28.69
Bridled Tern (Onychoprion anaethetus)	80.63	-196.17	75.15
Common Tern (Sterna hirundo)	78.22	-100.25	79.00
Cory's Shearwater (Calonectris diomedea)	82.59	-188.86	66.24
Greater Shearwater (Puffinus gravis)	80.97	-246.18	60.64
Manx Shearwater (Puffinus puffinus)	80.40	-331.82	43.30
Northern fulmar (<i>Fulmarus glacialis</i>)	61.47	-43.00	89.20
Northern gannet (Morus bassanus)	63.84	-48.00	82.78
Parasitic Jaeger (Stercorarius parasiticus)	78.27	-304.25	57.65
Pomarine Jaeger (Stercorarius pomarinus)	75.66	-234.64	63.88
Red Phalarope (Phalaropus fulicarius)	62.39	-40.43	94.06
Red-necked Phalarope (Phalaropus lobatus)	81.21	-344.00	50.45
Sooty Tern (Onychoprion fuscatus)	80.40	-193.00	62.87
White-tailed Tropicbird (Phaethon lepturus)	79.21	-307.21	52.35
Wilson's Storm Petrel (Oceanites oceanicus)	82.72	-609.00	11.99

Table 11. Mean depth, sea surface temperature (SST) and distance to continental shelf for commonly sighted seabird species from surveys in Onslow Bay, NC

Table 12. Species codes for seabirds observed on Onslow Bay surveys

Seabird Species	Species Code
Arctic Tern (Sterna paradisaea)	ARTE
Audubon's Shearwater (Puffinus Iherminieri)	AUSH
Black Tern (Chlidonias niger)	BLTE
Black-capped Petrel (Pterodroma hasitata)	BCPE
Bridled Tern (Onychoprion anaethetus)	BRTE
Common Tern (Sterna hirundo)	COTE
Cory's Shearwater (Calonectris diomedea)	COSH
Greater Shearwater (Puffinus gravis)	GRSH
Leach's Petrel (Oceanodroma leucorhoa)	LESP
Manx Shearwater (Puffinus puffinus)	MASH
Northern Fulmar (<i>Fulmarus glacialis</i>)	NOFU
Northern Gannet (Morus bassanus)	NOGA
Parasitic Jaeger (Stercorarius parasiticus)	PAJA
Pomarine Jaeger (Stercorarius pomarinus)	POJA
Red Phalarope (Phalaropus fulicarius)	REPH
Red-necked Phalarope (Phalaropus lobatus)	RNPH
Sooty Tern (Onychoprion fuscatus)	SOTE
Unidentified Jaeger (Stercorarius sp.)	UNJA
Unidentified Phalarope (Phalaropus sp.)	UNPH
Unidentified Shearwater (Puffinus sp.)	UNSH
Unidentified Storm Petrel	UNSP
Unidentified Tern	UNTE
Wilson's Storm Petrel (Oceanites oceanicus)	WISP
White-tailed Tropicbird (Phaethon lepturus)	WTTR

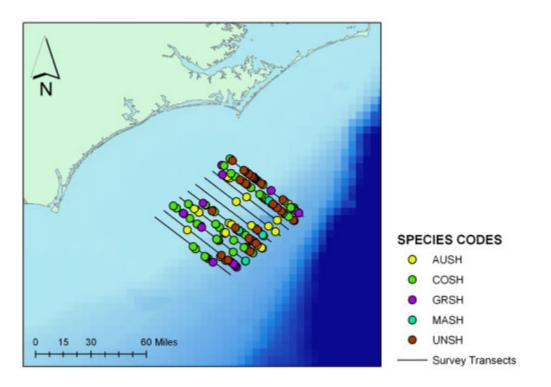


Figure 22: Distribution of Shearwater species observed during surveys in Year Two in Onslow Bay, NC. Seabird codes are listed in Table 12.

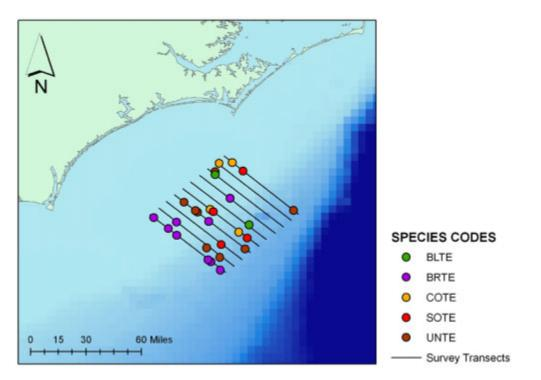


Figure 23: Distribution of Tern species observed during surveys in Year Two in Onslow Bay, NC. Seabird codes are listed in Table 12.

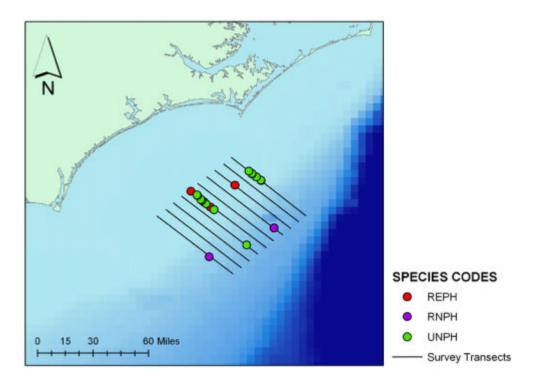


Figure 24. Distribution of Phalarope species observed during surveys in Year Two in Onslow Bay, NC. Seabird codes are listed in Table 12.

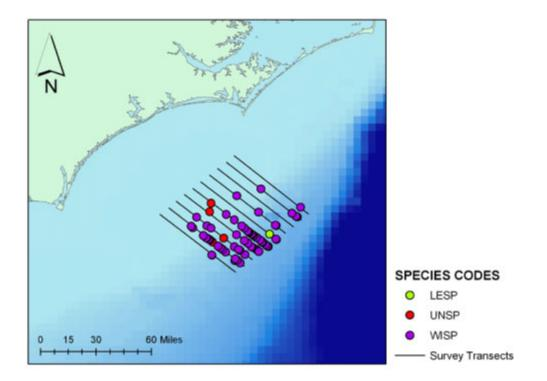


Figure 25. Distribution of Storm Petrel species observed during surveys in Year Two Onslow Bay, NC. Seabird codes are listed in Table 12.

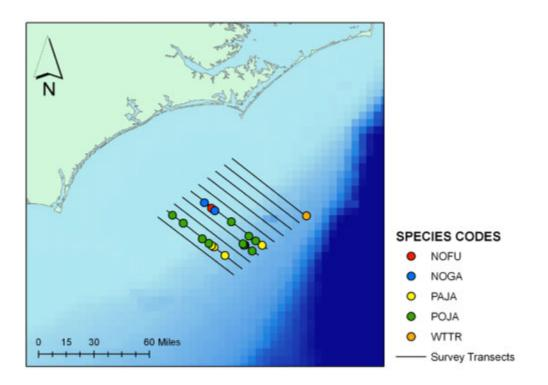


Figure 26: Distribution of seabird species uncommonly observed during Year Two surveys in Onslow Bay, NC. Seabird codes are listed in Table 12.

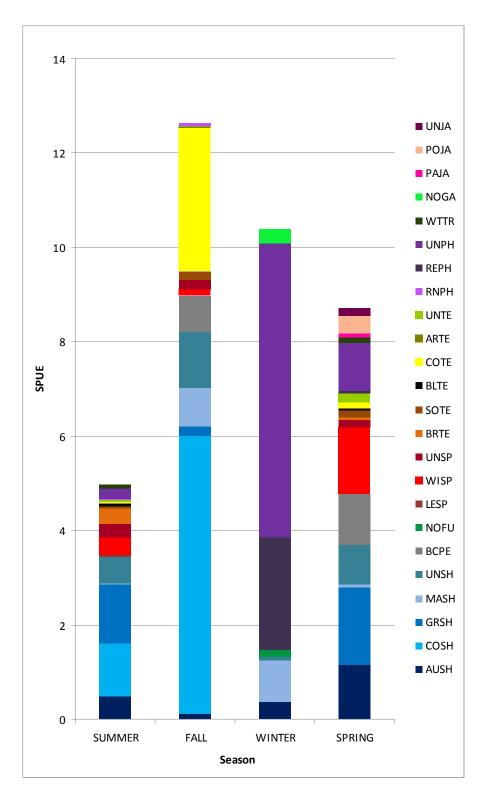


Figure 27. Seasonal sightings per unit effort (SPUE) by species in Year One and Year Two of Onslow Bay surveys. Seabird codes are listed in Table 12. Seasons were defined as follows: Summer (June, July and August); Fall (September, October and November); Winter (December, January and February); and Spring (March, April and May).

Vessel Sightings

A total of 118 vessels were encountered in the study area during vessel surveys, ranging from small recreational boats to large cargo vessels. The number of each category of vessels sighted, classified by category, is presented in Figure 28.

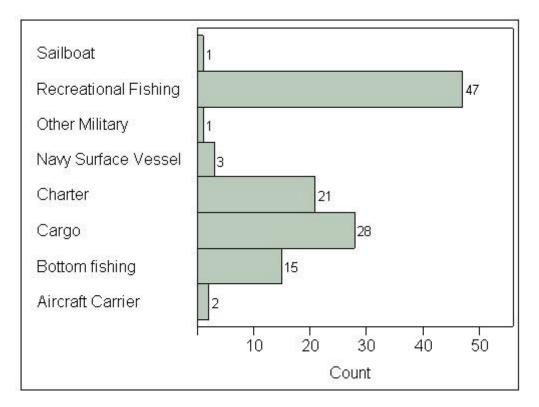


Figure 28. Distribution of vessels observed during surveys in Onslow Bay, NC, July 2008 through June 2009.

Acknowledgements

We thank Joel Bell (Naval Facilities Engineering Command Atlantic) for support and guidance and Jason See (GeoMarine, Inc.) for contract administration. Keith Mullin and Kathy Foley allowed us to work under their biopsy permit (779-1633). Dr. Lance Garrison modified VisSurvey for our use. For assistance with the HARP we thank Dr. John Hildebrand, Chris Garsha and Tim Boynton. For the shipboard surveys, we thank Matt Besch, Pete Zook, Ryan McAlarney, Peter Nilsson and numerous other observers. A special thanks goes to Captain Dale Britt for his expertise and good nature. Surveys were conducted under NOAA Scientific Permit No. 948-1692-00, held by the UNCW.

Analysis of the UNCW and Duke University Aerial and Shipboard Surveys of the USWTR on the Atlantic Coast of the USA for the period June 2007 to August 2009 (also including analysis of the UNCW aerial survey data 1998 – 1999)

C.G.M. Paxton & D.L. Borchers, CREEM, University of St Andrews

Abstract

Analysis of the data from the combined aerial and shipboard surveys of the USWTR carried out by Duke University and the University of North Carolina at Wilmington for the period June 2007 through August 2009, combined with that of the earlier aerial surveys of the UNCW for Onslow Bay 1998/1999, allowed estimation of de nsity surfaces f or bot tlenose dol phins *Tursiops t runcatus*, spotted dol phins, *Stenella frontalis*, pilot and beaked whales combined, and loggerhead turtles (*Caretta caretta*) as well as providing some evidence of the environmental correlates of the animals distributions.

Detection functions were estimated from the multi-platform, multi-year USWTR survey data with additional data from the UNCW right whale surveys as well as the 1998/1999 UNCW aerial surveys of Wallop I sland a s well a s a dditional sightings data from the shipboard surveys that to ok p lace off Cape Hatteras. Abundance for the USWTR region and an outer margin of 20 nm about it, was estimated using the estimated detection probabilities and separately estimating (a) animal presence/absence using a logistic general additive model and (b) estimating density given presence. Detection functions were not fitted to all of the detected species owing to a paucity of data (shipboard whale sightings).

Depending on the best fitted spatial models used, estimates were obtained as an average over the entire time period, for each year or for each month. At the highest resolution, estimates were obtained for the USWTR c ore r egion and the outer region for S eptember 19 98 through to July 1999 and June 2007 through to August 2009. E stimated bot tlenose dol phin numbers varied be tween 20 (95% C I: 10 - 90, August 2008) and c. 100 (30 - 180, Jan 2008) for the inner region and from 60 (30 - 240, August 2008) to 290 (80 - 540, May 1999) for the outer region. Estimated spotted dolphin numbers varied from 0 (0 - 0) in 1998/1999 to 400 (110 - 1200) in January 2009 in the inner region and from 0 (0 - 0) in 1998/1999 to c. 920 (260 - 2700, in January 2009) in the outer region. Spotted dolphins only appeared in the shallower parts of the region of interest from 2007.

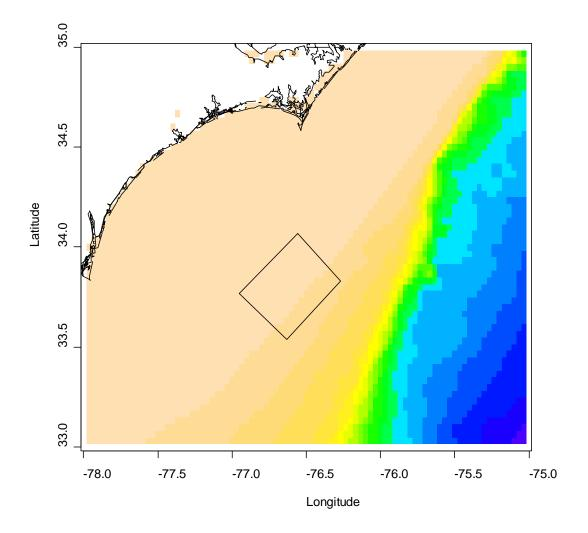
Pilot and b eaked whale numbers were v ery low (< 10, 2 - 14) throughout the s urvey p eriod. Estimated loggerhead turtle numbers varied from 2 (2 – 6, July 1999) to 270 (50 – 800, March 2009) in the inner region and from 5 (1 – 13, July 1999) to 530 (90 – 1600, March 2009) in the outer region. All the above estimates assumed perfect detection on the trackline. Small sample sizes result in very little power to detect trend in abundance but there was no evidence of a systematic decline in any species in the last ten years and substantial evidence for an increase in spotted dolphin numbers. There was evidence that the abundance of bottlenose dolphins fluctuated with season (perhaps in response to temperature), as did the presence of loggerhead turtles who were likely to be associated with water b etween $1.8 - 20^{\circ}$ C. *Stenella* dolphins an dl oggerhead turtles p referred were as sociated with shallower waters of less than 100m.

Introduction

This document explains the analysis of the USWTR aerial and shipboard survey data for 2007 – 2009, carried out by the University of North Carolina at Wilmington (UNCW) and Duke University respectively. The a im of these surveys was to establish base line data on the density of marine mammals in the USWTR region and if possible to develop a preliminary density surface of animals in the area of interest. Of further interest was the possibility that there could be environmental predictors of the marine animal density as well as any trends in abundance. Given the paucity of actual sightings within the region of i nterest s uch a n a nalysis c an s upply onl y a pr eliminary i nvestigation of a nimal numbers a nd a ll c onclusions f rom t his a nalysis s hould be r egarded a s t entative. Fortunately further survey data from the area was available from the aerial surveys done by UNCW of f Onslow Bay from S eptember 1998 to July 1999. A dditionally sightings data u ndertaken f rom t he s ame a erial p latform was available from the ongoing r ight whale surveys carried out by UNCW closer to the coastline and the surveys undertaken near W allop Island i n 1998 a nd 1999. A dditional s hipboard s ightings data w as a lso available from a dedicated survey off Cape Hatteras in 2007.

Thus the analysis undertaken here, aimed to integrate the sightings and effort data from t he 1998 -1999 O nslow B ay s urvey (hereafter "Onslow s urvey"), the cu rrent ongoing a erial survey by UNCW (hereafter "USWTR a erial" survey) and the ongoing shipboard survey by Duke University (hereafter "USWTR ship" survey) augmented with sightings a lone data from the 1998 – 1999 W allop Island surveys (hereafter "Wallop" survey), s hip s ightings da ta from C ape H atteras (hereafter "Hatteras" s urvey) and t he ongoing a erial right whale s urveys (hereafter "r ight w hale" s urvey) t o i ncrease t o precision a ssociated w ith th e e stimate o f the d etection f unctions a nd u ltimately abundance.

Figure 1. The core USWTR area and depths (m) at 2 minute intervals. Each colour represents 200 m intervals from 4200 m depth (violet in lower right hand corner)

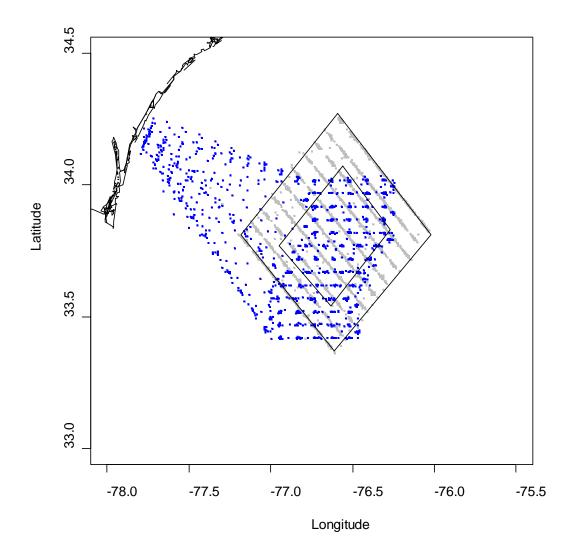


Methods

Area of interest and survey area

The USWTR area is given in figure 1 with approximate boundaries given by the black line. The boundaries are approximately 25 m iles long (SW to NE) and 20 m iles wide (NW to SE). The survey area extended to outside of this USWTR core by 20 nm (see grey transect lines in figures 2 a nd 3) so the total survey area is 1800 s quare nautical miles, with 500 of this (28%) within the USWTR itself. The survey area could be divided into a c ore r egion (inside t he U SWTR) a nd a n out er non -core r egion. A bundance estimates were obtained for both regions.

Figure 2. Realized aerial effort segments for USWTR 2007/2008 (grey) and Onslow 1998/1999 (blue). Individual points represent the midpoints of each segment.



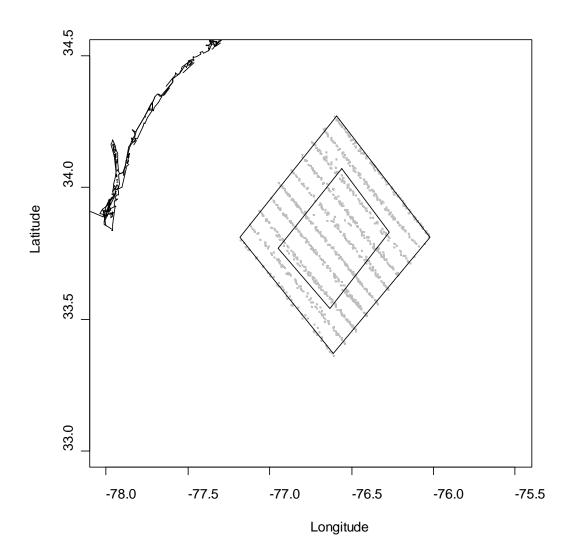
The realized aerial survey effort consisted of 12821 km in 1998/1999 and 31800 km from June through and including August 2009 and can be seen in figure 2.

The a rea c overed b y t he s hipboard s urvey w as a lmost i dentical t o t hat of t he USWTR aerial survey (Figure 3) except no realized effort was expanded outward from the shore. The total realized effort analysed here was 4294 km. Two vessels were used: the *Sensation* and the *Cetus*. There was no evidence that detection varied between the two (see results). The temporal coverage of the surveys is given in table 1.

Month	1998	1999	2007	2008	2009
Jan		A			A,S
February				A	A,S
March		A		A,S	A,S
April		A		A	A,S
May		A		A,S	A
June		A	A,S	A,S	<i>A</i> , <i>S</i>
July		A	A,S	A,S	<i>A</i> , <i>S</i>
August			A,S	A,S	<i>A</i> , <i>S</i>
September	A		A,S	A,S	
October	A		A,S	A	
November	A		A,S	A,S	
December	A		A	A	

Table 1. Temporal Coverage of Surveys (A = Aerial, S = Shipboard)

Figure 3. Realized ship effort for USWTR 2007/2008 (grey)



Statistical analysis

Overview

In order to generate a density estimate of each species/taxa of interest and where possible to identify environmental variables driving animal abundance, the data were analysed by first e stimating th e p robability o f d etection a ssociated w ith e ach s ighting a nd th en estimating a bundance p er s egment o f tr ackline w ithin th e tr uncation d istance. T his assumed t hat de tection on t he t rackline oc curred w ith pr obability one (see be low f or discussion). T he e stimated de nsities c omprised the i nputs f or a two s tage mo delling process. First p robability of p resence is mo delled (as a lo gistic generalized additive model (GAM) and t hen estimated d ensity given p resence is modelled. Predictions ar e

made for all over the area of interest based on the two models. The product of these two predictions gives an estimated relative abundance surface for the area. Relative because it does not t ake i nto a ccount of t ime s pent s ubmerged and i mperfect de tection on t he trackline.

From this an estimate of the total number of animals in the area of interest was obtained. All animal species were initially considered but only 4 taxa were modeled in detail: bot tlenose dol phins *Tursiops t runcatus*, spotted dol phins *Stenella f rontalis*, medium sizes whales (i.e. p ilot whales *Globicephala* sp. and z iphids) and l oggerhead turtles *Caretta c aretta*. It may be that with increased s ample s izes, da ta f rom ot her species will become adequate for analysis.

Estimation of Detection Probabilities

In conventional line transect sampling the probability of detection depends only on the perpendicular distance of the sighting to the transect, and at zero perpendicular distance this is assumed to be one (denoted by g(0) = 1). In this analysis the effects of covariates, other than p erpendicular distance w ere incorporated into the detection function m odel. This w as ach ieved b y s etting the s cale p arameter in the m odel t o b e an exponential function of the covariates (Marques 2001). Thus the probability of detection becomes a multivariate function, g(y, v), r epresenting the probability of detection at perpendicular distance y and covariates v ($v = v_1, ..., v_Q$ where Q is the number of covariates). Using either a hazard-rate $(1-\exp(-y/\sigma)^{-b})$ or half-normal detection function $(\exp(-y^2/2 \sigma^2))$ (Buckland et al. 2001), the covariates were incorporated via the scale term, σ , where for sighting j, σ has the form::

$$\sigma_{k} = \exp\left(\beta_{0} + \sum_{q=1}^{Q} (\beta_{q} v_{kq})\right)$$

here β_0 and β_q (q=1,...,Q) are parameters to be estimated. With this formulation, it is assumed that the covariates may affect the rate at which detection probability decreases as a function of distance, but not the shape of the detection function.

A stepwise backward s election procedure was used (starting from the previous best m odels) t o d ecide w hich c ovariates t o i nclude i n t he m odel, w ith a m inimum Akaike's Information Criterion (AIC) in clusion c riterion. All mo del s election w as performed in the program *Distance* (v5.0; Thomas *et al.* 2002), and then the final selected models were re-fitted using a set of customized functions (mrds v.1.3.1) in the statistical programming package *R* (*R* Developmental Core Team, 2002). This facilitated estimation of variance within R – (see below).

This procedure was followed for dolphins. In the case of aerialsightings of turtles, shipboard sightings of turtles and shipboard sightings of medium whales. The paucity of data required a slightly different approach. Here the sightings were considered as coming from fairly narrow strip half transects of 500, 80 and 200 m width respectively.

Estimation of density surfaces

In most cases the number of transect segments containing sightings was extremely low. This made fitting of models difficult s oa variety of modelling approaches were undertaken. The initial aim was to implement a modified version of the 'count model' of Hedley et al. (1999) was used to model the trend in spatial distribution of the different species. The response variable for the model was calculated from the estimated number of individuals for a segment \hat{N}_i , for each i^{th} segment. This was calculated using a n estimator similar to the Horvitz-Thompson estimator (Horvitz and Thompson 1952), as follows:

$$\hat{N}_{i} = \sum_{j=1}^{n_{i}} \frac{s_{ij}}{\int_{o}^{w} \hat{g}(y, v_{ij}) \pi(y) dy}, \qquad i = 1, \dots, T,$$

where, for segment i, $\int_{0}^{w} \hat{g}(y, v_{ij}) \pi(y) dy$ is the estimated probability of detection of the *j*th detected pod, n_i is the number of detected pods in the segment and s_j is the size of the *j*th pod. The total number of transect segments is denoted by *T*. By assumption, p(y), the probability density function of actual (not necessarily observed) perpendicular distances is uniform up to the truncation distance. This is satisfied by randomly located transects.

Having obtained the estimated number of individuals in each segment, the density in segment *i*, \hat{D}_i , was estimated by \hat{N}_i / a_i where a_i is the area of segment *i*. Segment area was calculated as the length of the segment multiplied by twice the truncation distance used to model the detection function. The survey tracklines were initially divided up into distinct s egments ba sed on w hen c rafts ha d gone of f e ffort a nd/or a ch ange i n environmental characteristics. A variety of segment lengths was tried in the range of 5 - 13 km. E ventually 10 km km w as s elected a s a n a ppropriate c ompromise be tween maximising the ratio of non-zero to zero segments, maintaining environmental resolution and giving some measure of spatial independence (see results). In the case of the main USWTR aer ial data s et this g ave 3374 s egments. In the case of the O nslow d ata this meant 1370 s egments for the aerial survey with 738 s egments for the shipboard survey (143 for *Cetus* and 1045 for *Sensation*).

Attempts t o m odel de nsity di rectly w ere uns uccessful be cause of t he hi gh frequency of z eros. Zero-inflated m ethods w ere t ried but t hese pr oved i mpossible t o implement successfully for this data set. Therefore the presence or absence of animals in a particular s egment w as m odeled us ing a logistic GAM. The predicted probability of presence of animals in a segment was then multiplied by the predicted non-zero density in a segment. Again be cause of the paucity of the data attempts to model varying non-zero density pr oved unsuccessful s o in all c ases the m ean of the non-zero density w as used. T his m ay i ntroduce a pot ential bi as i n that z eros a re ov er r epresented i .e. s ome zeros are not true zeros but simply segments of low density where the animals though present were not observed.

The covariates considered in the analyses were longitude (*Lon*) and latitude (*Lat*), sea surface temperature (*Temp*) and depth (*Depth*), day of the year (*Dayofyear*) and year of s urvey (*Year*). U nlike pr evious a nalyse of da ta *Dayofyear* was now c onsidered considered as a cyclic cubic spline so the second derivative of the curve for *Dayofyear* would meet at the beginning and end of the year. S ea surface temperatures were taken during the shipboard survey but additional data was needed for the aerial survey and the prediction grid. S ea surface temperatures were obtained from the National Oceanic and Atmospheric Administration (NOAA, http://dss.ucar.edu/datasets/ds277.0/data/oiv2/) at one de gree a nd weekly resolution a nd were a n updated s et (based on t he a nalysis o f Reynolds *et al.* (2002)). D epths were obtained from the ETOPO2 2 m inute r esolution relief d ata available f rom N ational O ceanographic a nd Atmospheric Administration (http://www.ngdc.noaa.gov/mgg/image/2minrelief.html). T emperatures and d epths were associated with e ffort s egments b y finding t he c losest point i n t he t emperature a nd

bathymetry data to the midpoint of the effort segments using great circle distances (and additionally, time for temperature). Finally *Survey* was a factor variable which indicated the platform used (plane, *Cetus* or *Sensation*) but this was only considered in a model if the level associated with surveying from a plane took the lowest value i.e. the use of *Survey* reflects differences in g(0) between aerial and shipboard surveys.

Scatterplots of the explanatory variables are shown in figure 4. Unsurprisingly *Temp* and *Dayofyear* were strongly correlated with each other as were *Lon, L at* and *Depth* thus the inclusion of only one of these correlated variables in the final models should not be interpreted as necessarily precluding the influence of others. As *Temp* and *Dayofyear* were correlated on *Dayofyear* was used in the abundance analyses.

Unbiased risk estimation implemented in the *mgcv* package (v. 1.5-2, Wood 2009) in R (v. 2.9.0) was used for covariate selection in the logistic model, a ugmented with diagnostic plots, us ing the principles de scribed in Wood (2001). All covariates were considered for inclusion in the model as 1D smooths of untransformed covariate values. In addition, 2D smooths of *Lat* and *Lon* (as kilometer deviations from the equator and longitude 77°W) were considered for inclusion into the Selection of 1D smooths for *Depth, Temp* and *Dayofyear*. In the case of *Lat* and *Lon*, 6 de grees of freedom (7 knots) and up t o 13 degrees of freedom (14 knots) were allowed in the case of 2D smooths, thus allowing moderate f lexibility b ut r educing the possibility of semivariograms of the residuals of the models. Data was fitted to all data across all years.

Due to gaps, changes in direction, stops in search effort along transects and changes in environmental conditions, effort could not always be split into segments of the desired length (see l ater). T herefore, t he s ize o f ea ch s egment v aried an d s o t he m odel w as weighted by segment area.

The presence only data was modeled in the same way as above although sometimes models had to have smooths removed in order not generate spuriously high results in the bootstrap.

The aim of all the initial models above was to estimate a density surface (see below). To investigate the underlying biological basis of the distributions of the animals,

model s election f or *Tursiops, St enella* and *Caretta* presence-absence m odels was repeated w ithout *Lon* and *Lat*. Sometimes the f inal b iological mo del s elected corresponded to the density surface only models. In this case s ea surface t emperature *Temp* was also considered as a variable as a replacement for *Dayofyear*.

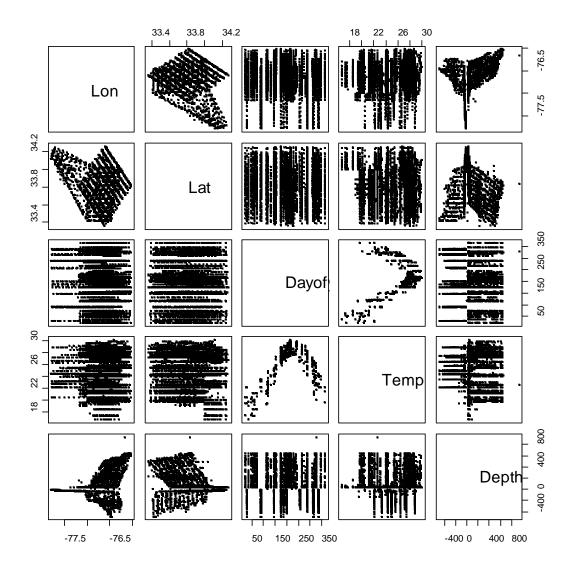
Prediction

The f inal m odel w as us ed t o pr edict de nsity of m arine a nimals t hroughout t he survey region over a 2 minute resolution grid that was spanning the inner core USWTR area and the surveyed area around it. Animal ab undance was estimated by numerically integrating und er t his p redicted d ensity s urface. If s urvey m ode w as i ncluded i n t he model, abundance was predicted assuming the survey mode with the largest coefficient in the model as this would reflect the best detection on the trackline. Predictions were made for June of each of the survey years (although June was not surveyed in 1998) to allow comparison be tween years. Obviously models that did not c ontain *Dayofyear, Temp* or *Year* produced identical predictions for each of the four years and months.

Variance estimation

Variance estimation was undertaken by bootstrapping the entire process above based on a selection of e ffort le gs. S ometimes mo dels h ad to b e s implified to work w ithout generating unrealistically high estimates in the bootstrap.

Figure 4. Relationship of potential explanatory continuous variables used in density surface modeling.



Results

Aerial Surveys

In the case of the USWTR and right whale a erial surveys the surveys were carried out from the observation plane flying at a height of 305 m (1000 ft). The aerial surveys from 1998/1999 w ere c arried out with a lmost pr ecisely t he s ame pr otocol a s t he ong oing USWTR surveys except that the plane flew at 230 m (750 ft). Thus the sightings data from these two surveys could be readily combined. Estimates of perpendicular distance were o btained ei ther by r eference t o d irect es timates o f d istance b y o bservers, trigonometry from the declination angle of the plane to the obs erved animals or by trigonometry from the position of the plane at first o bservation of the a nimals and subsequent location directly above the animals. A total of 2832 s ightings were initially available from all surveys (Onslow: 163, W allop: 229, U SWTR: 761 and right whale surveys: 1679). T hese n umbers a re f or a nimals t hat c ould be assigned t o r easonably specific taxonomic categories (see below). However for some sightings (primarily turtles) distance es timates w ere not av ailable. It w as as sumed t hat s uch s ightings o ccurred at random s o de tection pr obabilities (and he nce e stimated num bers, s ee be low) w ere allocated to these sightings after estimation of the detection function with a proportion assumed lost due to being beyond the truncation distance (as in the sample of known distance sightings).

Sightings were grouped together based on t he a priori similarity of form of the species seen. Table 1 gives the number of sightings before and after truncation, for taxa where t here were sufficient num bers to allow further investigation. There were three morphologically similar groups dolphins (all species commonly referred to as dolphins), turtles (all turtles species) and whales (baleanopterids, pilot whales and beaked whales). Future work may allow splitting of these groups.

Table 1. Aerial sightings with distances by species group

Sightings group	Species within group (where identified)	Number of sightings before truncation	Truncation distance	Number of sightings after truncation
Dolphins	Bottlenose, common, Risso's, spotted, rough toothed and unidentified dolphins	226	1500 m	215
Whales	Beaked whales, pilot whales, other whales	40	1500 m	35
Turtles	Loggerhead, Leatherback, Kemp's Ridley and unidentified turtles	534*	500 m	419

*Does not include sightings without distances.

Shipboard Surveys

In the case of the shipboard sightings there were few sightings (n = 1.68) even when complemented by the additional sightings from off C ape Hatteras. A gain the sightings were grouped by visual type to determine a detection function (table 2).

Table 2. Shipboard sightings by species group. Includes sightings from aerial surveys off Wallop Island and right whale surveys as well as shipboard surveys off Cape Hatteras.

Sightings group	Species within group (where identified)	Number of sightings before truncation	Truncation distance	Number of sightings after truncation
Dolphins	Bottlenose, common, Risso's, spotted, rough toothed and unidentified dolphins	86	300 m	59
Medium whales	Beaked whales and pilot whales	10	200m	6
Turtles	Loggerhead, Leatherback, Kemp's Ridley and unidentified turtles	60	80 m	43

*Does not include sightings without distances who are subsequently randomly assigned to be in or out of the truncation distance.

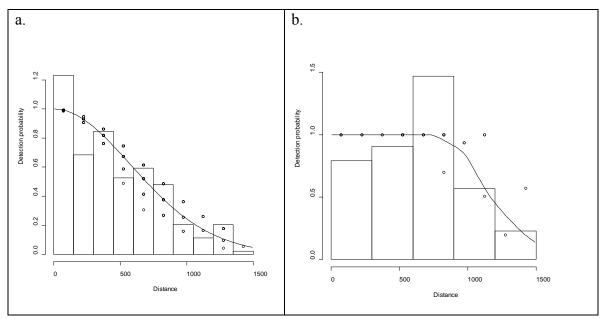


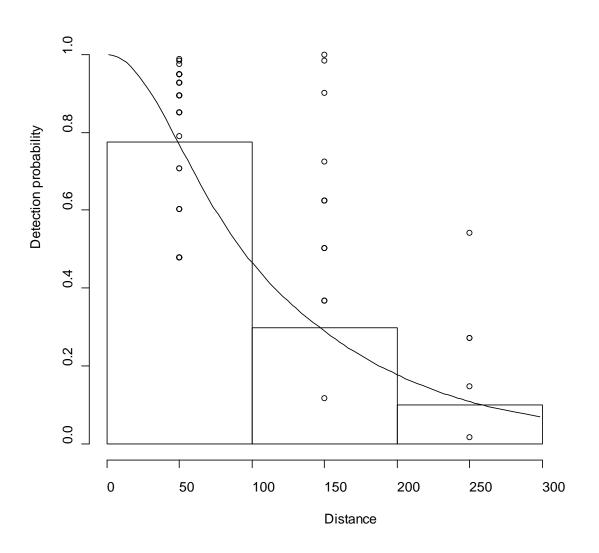
Figure 5. Aerial survey detection functions for a. dolphins (data binned into 150 m intervals), b. all medium and large whales.

Aerial survey detection functions

In the case of dolphins and turtles, sightings data were fitted in *Distance* initially and then integrated into the whole analysis. Dolphin sightings were binned into 150 m widths and right truncated at 1.5 km. The best fit detection function for dolphins was a half normal function with distance and Beaufort Sea State. The detection function associated with the lowest A IC f or m edium w hales were h azard r ate f unctions w ith Beaufort s ea s tate (Figure 5).

The perpendicular distance distribution of turtle detections did not conform to the usual a ssumption of m onotonically d eclining detection pr obability w ith i ncreasing distance and s o a flat d etection f unction of 1 o ut t o 500m (corresponding t o a s trip transect survey with a strip of 1000m width) was used in this case. The reasons for the unusual distribution are not known but it may have been caused in part by rounding of distances.

Figure 6. Ship survey detection functions for dolphins



Ship survey detection functions

Dolphin sightings were binned into 100 m widths and right truncated at 300 m. The best fit for dolphins was a half-normal detection function (see Figure 6). B eaufort sea state was included as a variable. Turtles were assumed to be in a strip transect out to 80 m. Medium size whales were also assumed to be in a strip transect to 200 m.

Species	Model	Terms in model	Figure number
	Predictive, logistic component	s(Depth) + s(Dayofyear) + Year	7
Tursiops truncatus	Explanatory logistic component.	s(Depth) + s(Dayofyear) + Year	8
	Non-zero density component	Year	7
	Predictive, logistic component	Survey + s(Depth) + s(Dayofyear) + Year	9
Stenella frontalis	Explanatory logistic component	Survey + s(Depth) + s(Dayofyear) + Year	10
	Non-zero density component	Year	9
Collective medium	Predictive, logistic component.	None	
sized whales	Explanatory logistic component	None	
sized whates	Non-zero density component	None	
Caretta caretta	Predictive, logistic component.	Survey + s(Depth) + s(Dayofyear) + Year	11
Curena carena	Explanatory logistic component	Survey + s(Depth) + s(Temp) + Year	12
	Non-zero density component	Year	

Table 3. Predictive and explanatory biological models for each species. s() indicates a smoothed function of the variable of interest. The final column gives the number of the relevant figure.

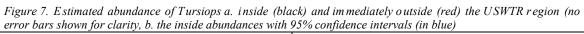
Estimation of density surfaces

The final fitted models for predicting abundance and for biological explanation are given in table 3. The best performing models can be found in table 3.

Bottlenose dolphins Tursiops truncatus

In the case of bot tlenose dol phins only 129 s egments had a density greater than z ero. Figure 7 s hows monthly predicted abundances and their confidence intervals. Estimated bottlenose dolphin numbers varied between 20 (95% CI: 10 - 90, August 2008) and c. 100 (30 - 180, Jan 2008) for the inner region and from 60 (30 - 240, August 2008) to 290 (80 - 540, May 1999) for the outer region. Note that the upper boundary of the estimates are moderately high especially for the outer zone. This is probably caused by edge effects in the boot strap. Nonetheless it c ompares favourably with a n analysis equivalent t o a conventional distance analysis with different encounter rates for each year (i.e. assuming constant but different mean density for each year) had a mean abundance in the USWTR box of 65 (51 - 590).

A de pth association can a lso pos sibly b e di scerned (figure 8) but t he pattern probably r eflects de pth a s a de scribing t he d ata s patially rather t han a r eal s patial preference. A difference both across and within years can be seen (figure 7), this is also seen in the figure. There is however evidence of a difference over the course of the year with num bers pe aking i n w inter (figure 8) p resumably as a r esponse t o t emperature changes. There was no evidence that there was residual spatial correlation in the data.



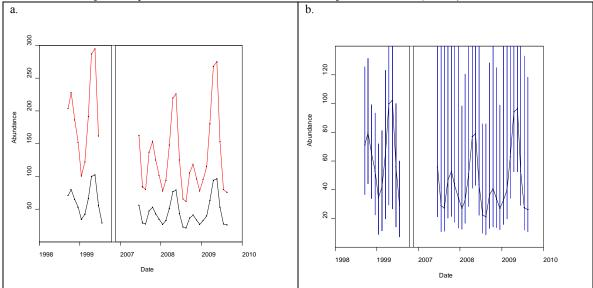
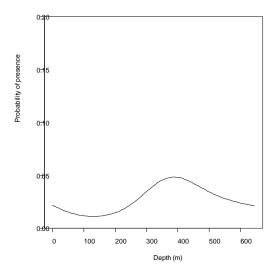


Figure 8. Probability of presence of Tursiops in response to a. Depth, and b. Dayofyear in 2009.

a.



Spotted dolphin Stenella frontalis

In the case of *S. frontalis* there were 51 non-zero segments. A predictive model was fitted consisting of s mooths of *Depth, D ayofyear* with *Year* as a factor. Unsurprisingly the estimates were as sociated with a wide confidence interval. Figure 9 gives the predicted abundances for of each month of interest. Estimated spotted dolphin numbers varied from 0 (0 - 0) in 1998/1999 to 400 (110 - 1200) in January 2009 in the inner region and from 0 (0 - 0) in 1998/1999 to c . 920 (260 - 2700, i n J anuary 2009) i n the out er r egion. *Stenella* was not s een i n t he a rea dur ing t he U NCW 1997 - 1998 s urveys a nd onl y appeared in 2007 since then its predicted numbers have increased considerably.

If a spatial model of presence absence is based with *Year* only as a predictor then the predctions for the USWTR box are 1998 & 1999 (0, 95% confidence interval 0 - 0), 2007 (5, 0 - 35), 2008 (20, 9 - 44), and 2009 (110, 70, 230). In this case, the use of spatial model has not reduced the variance in the abundance estimates although it does allow elucidation of the specific factors that influence the distribution spotted dolphins.

There w as n o ev idence of s patial correlation in t he d ata ex cept o ver v ery s mall distances (<0.5 km) p resumably c aused b y s uccessive de nsities of z ero a cross years. Although year considered as a factor, was in the model selected using ubre, the resultant stepping of t he pr edictions l ooks unr ealistic w ith a s udden j ump in nu mbers b etween December and January.

The explanatory m odel c onsisted of *Temp, D epth* and *Year* although *Temp* explained little of the variation and there is no obvi ous explanation for the pattern of responses seen. *Stenella frontalis* was strongly associated with shallower water (Figure 10).

Ziphids and pilot whales

In the case of the ziphids and pilot whales only 11 segments has non-zero estimates thus no attempt was made to model density. As the estimates were not based on t emporal variables the values did not vary. The best MEAN estimate of these whales abundance is 5 (2 - 8) in the inner zone and 9 (3 - 14) in the outer zone. Little interpretation can be made of these results at this stage but it should be stressed that these numbers represent animals at the surface only.

Figure 9. Estimated abundance of Stenella a. inside (black) and immediately outside (red) the USWTR region (no error bars shown for clarity, b. the inside abundances with 95% confidence intervals (in blue)

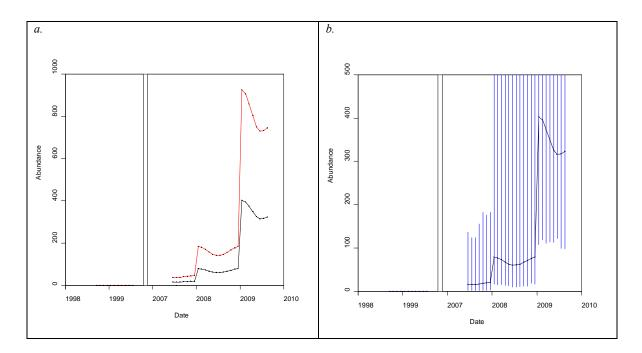
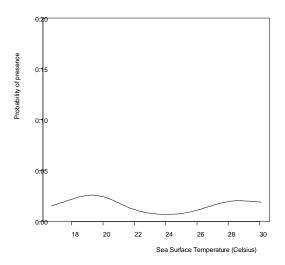


Figure 10. Probability of presence of *Stenella frontalis* in response to *a. Sea surface temperature* and *b. Depth in 2009.*.

a.



Caretta caretta

In t he c ase of 1 oggerhead t urtles t here w ere 2 53 non -zero s egments. Presence w as modelled with smooths of *Depth and Dayof year with Year as a factor*. alone to ensure stability in bootstrap with density if present assumed to be constant. Figure 9 gives the estimates by month. If a constant density surface is assumed then the point estimate of population size in the USWTR box is 44 (18 – 89) outside the USWTR box it is 84(34 - 170)

Explanatory model selection suggested that both *Depth* and *Temp* were significant with turtles were more likely to be present in shallower and surprisingly colder waters (figure 12). This result was also seen in the analysis of the data from last year as well. This could reflect a real temperature preference or reflect an annual cycling. In terms of day of the year this corresponds to a decreased probability of presence in late July. There was no evidence of spatial correlation in the data except over very small distances (<0.5 km) presumably caused by successive densities of zero across years.

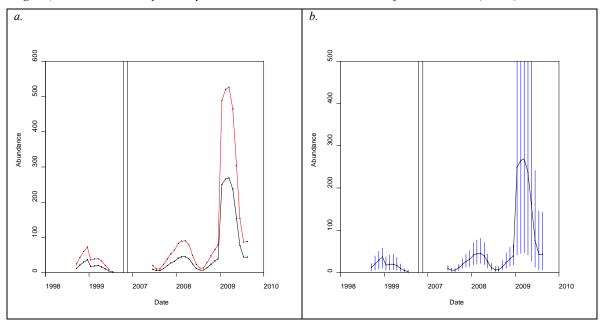
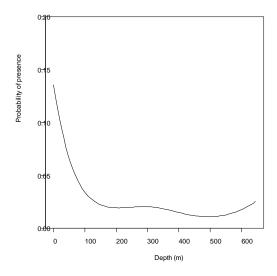


Figure 9. Estimated abundance of loggerhead turtles a. inside (black) and immediately outside (red) the USWTR region (no error bars shown for clarity, b. the inside abundances with 95% confidence intervals (in blue)

Figure 12. Probability of presence of *Caretta caretta* in response to a. depth and b. sea surface temperature. Rug marks indicate a datum at that covariate value.

а.



Discussion

Given t he l ack of s ightings a ny conclusions a bout t he r easons f or t he e stimated distributions i n t he r egion s hould be r egarded a s e xtremely t entative. T he l ack of sightings f or s pecies ot her t han t hose a nalysed a bove pr ecluded e stimates f or ot her species. Nonetheless it seems reasonable to conclude that the region as a whole has few large marine fauna (save perhaps turtles, see below), data are inadequate to estimate trend except in the case of *Stenella* and there is no evidence that any species h as reduced in numbers over the time period c onsidered. H owever the above results are all based on single observers with g(0) (detection probability) assumed to be one on the trackline for the species of interest.

There are two reasons that g(0) may be less than 1. Firstly there is an availability bias as sociated with the p resence of s pecies at the surface. C etaceans and turtles can spend only a small proportion of their time at the surface (see b elow). This bi as was ameliorated here by only predicting using the factor associated with ships in models that had factors for s hip or a ircraft (this effectively makes the g(0) estimate for a ircraft n o more negatively biased than that for ships). The second reason is perception bias: animals are missed on the trackline even if they are at the surface. Smaller cetaceans that don't form highly detectable pods and some of the more cryptic species that are not prominent at the surface may not be detected even when on the trackline. Both availability bias and perception bias tend to be greater for fast-moving observers and are therefore greater for aircraft than for ships (see comparisons of g(0) in Palka 2005a and 2005b)

It m ight b e ex pected t hat *Survey* should a lways a ppear in t he m odels as g(0) should generally be higher for a ship than a p lane. This was not always the case here - due in part to the low power to detect this effect because of the low number of sightings. In the case of bottlenose dolphins, a higher density was associated with aerial surveys! Survey was not included in the final models if this was the case.

Correcting for availability bias due to diving can be done if the expected times of availability and unavailability are known as well as the transit speed of the observation vessel (e.g. Laake et al. 1997, Hedley and Bannister 2004, Paxton et al. submitted). These correction methods break down somewhat as the speed of the survey platform gets closer to that of the animals. They may therefore not work well for shipboard surveys but are

likely t o b e qui te adequate f or a erial s urveys. T hey do, ho wever, de pend on ha ving reliable estimates o f me an times o f availability and unavailability. Because me an times were not available for all species, because they may differ within the species groups used in our analysis (groups determined in part by small sample size), and because mean times may be location-dependent, we have not used them here. Instead we correct g(0) bias for aircraft t o be no greater t han t hat f rom s hips a nd a ccept t hat de nsity a nd a bundance estimates are likely negatively biased by some unknown amount.

Where it has been investigated *Mesoplodon densirostris* has been found to spend c. 26% of the time underwater (Baird *et al.* 2004) and Barlow (1999) estimated g(0)s of 0.45 and 0.23 for *Mesoplodon* and *Ziphius* respectively.

Forney et al. (1995) estimated g(0) to be 0.67 for smaller dolphin groups and Palka (2005a and b) estimated g(0) for small cetaceans to be in the range 0.58 - 0.95 depending on the craft used.

Where investigated loggerhead turtles have been found to spend c. 90% of their time diving (Houghton et al. 2002) but animals who are just submerged (which can be 60% of the time (Polovina *et al.* 2003) may be amenable to detection especially from air dependent on water opaqueness. g(0) for this species could very considerably and the abundance estimates given here could be severely biased. Further no attempt was made (at this stage) to include sightings of animals recorded only as unspecified turtles.

Numbers in the inner and outer boxes are clearly correlated suggesting that there is no reason to believe animals are being displaced from the USWTR box.

The limite d te ntative b iological conclusions that c an b e d rawn r effect existing knowledge in t he l iterature. T he bot tlenose dol phins pr efer de eper w ater c ompared t o spotted dolphins and last years finding of an association of loggerhead turtles with cooler waters is confirmed this year.

Recommendations for the future

The USWTR survey work is ongoing, issues of potential interest in USWTR survey work in the future might include:

1. Improving d etection f unction and density e stimates by s upplementing existing detections with those from future surveys.

- 2. Investigation of r eliable m ethods f or e stimating g (0) w ithout doubl e-observer survey. O ptions i nclude c ue-based m ethods a nd us e of a ppropriate a vailability correction methods based on data on availability patterns for each species.
- 3. Further elucidation of the environmental drivers of cetacean density in the area of interest perhaps by the use of additional variables.
- 4. Records of water opa queness may be us eful for in the generation of detection functions of turtles.

References

- Baird, R. W., Webster, D.L., McSweeney, D.J., Ligon, A.D., Schorr, G.S. and Barlow, J. (2006). D iving b ehaviour of C uvier's (*Ziphius c avirostris*) a nd B lainville's (*Mesoplodon densirostris*) beaked whales in Hawai'i. *Cand. J. of Zool.* 84(8):1120-1128.
- Bannister, J.L. & Hedley, S. (2001) Southern hemisphere group IV humpback whales: their status from recent aerial survey. *Mem. Queensland Mus.* 47: 587-598.
- Barlow, J. (1999) Trackline detection probability for long-diving whales. In Garner et al. (eds.) Marine Mammal Survey and Assessment Methods. Balkema. Rotterdam. Pg. 209 – 221.
- Buckland, S. T., A nderson, D. R., Burnham, K.P., Laake, J.L., Borchers, D.L. and Thomas, L. 2001. *Introduction t o di stance s ampling: e stimating ab undance of biological populations*. Oxford University Press, London. 432pp.
- Gelman, A., Sturtz, S & Ligges, U. (2008) R2WinBUGS. Available from <u>http://cran.r-project.org/web/packages/R2WinBUGS/index.html</u>.
- Gelman, A, C arlin, J.B., S tern, H. a nd R ubin D.B. (1995) Bayesian Data A nalysis. Chapman and Hall. London
- Hedley, S.L., Buckland, S.T. and Borchers, D.L. 1999. S patial modelling f rom line transect data. J. Cetacean Res Manag. 1: 255-264
- Hedley, S. L. and Buckland, S. T. 2004. Spatial models for line transect s ampling. J. Agric. Biol. & Environ. Stat 9: 181-199.

- Hedley, S.L., Buckland, S.T. and Borchers D. L. 2004. Spatial distance sampling models.
 In *Advanced Distance Sampling*. Buckland S.T., Anderson D.R., Burnham K.P.,
 Laake J.L., Borchers D.L. and Thomas L. (Eds) Oxford University Press, Oxford
- Hooker, S.K. and Baird, R.W. 1999. D eep-diving behaviour of the northern bottlenose whale (*Hyperoodon ampullatus*) *Proc. Roy. Soc.*. London. B. 266: 671 676.
- Horvitz, D.G. and Thompson, D.J. 1952. A generalization of s ampling without replacement from a finite universe. *J. Amer. Stat. Assoc.* 47: 663 685.
- Houghton, J.D.R, Broderick, A.C., Godley, B.J. Metcalfe, J.D. Hays, G.C. (2002) Diving behaviour during the internesting interval for loggerhead turtles *Caretta caretta* nesting in Cyprus. *Mar. Ecol. Prog. Ser.* 227: 63 – 70.
- Laake, J.L., Calambokidis, J., Osmek, S.D. and Rugh, D.J. 1997. Probability of detecting harbour porpoise from aerial surveys: estimating g(0). J. Wildl. Manage. 61: 63-75.
- Lunn, D.J., Thomas, A., Best, N., and Spiegelhalter, D. (2000) WinBUGS -- a Bayesian modelling framework: concepts, structure, and extensibility. *Stat. and Comp*, 10: 325--337.
- Marques, F.F.C. 2001. Estimating wildlife distribution and abundance from line transect surveys conducted from platforms of opportunity. PhD Thesis. University of St Andrews
- Palka, D. (2005a) A erial s urveys i n t he nor thwest A tlantic e stimation of g (0). E CS Newletter 44: 14 – 19.
- Palka, D. (2005b) Shipboard surveys in the northwest Atlantic estimation of g(0). ECS Newletter 44: 33 – 38.
- Paxton, C.G.M, Burt, M.L., V ikingsson, G.A., Gunnlaugsson, Th. D esportes, G., N ils Øien, N. & Harwood J. Density surface fitting to estimate abundance of humpback, sperm, nor thern bot tlenose and long-finned pi lot w hales based on the combined NASS aerial and shipboard and Norwegian shipboard surveys in the North Atlantic and Barents Sea in 2001. (submitted)
- Polovina J. J.Howell, E, Parker, D.M., Balazs, G.H. (2003) Dive-depth distribution of loggerhead (*Carretta carretta*) and olive ridley (*Lepidochelys olivacea*) sea turtles

in the central North Pacific: Might deep longline sets catch fewer turtles? *Fishery Bulletin* **101**, 189 – 193.

- R D evelopment C ore Team (2007). R : A 1 anguage a nd e nvironment forstatistical computing. R F oundation f or S tatistical Computing, Vienna, A ustria. ISBN 3 -900051-07-0, URL http://www.R-project.org.
- Reynolds, R. W., R ayner, N. A., S mith, T. M., S tokes, D. C. and W ang, W. 2002. An Improved In Situ And Satellite SST Analysis For Climate. J. Climate 15: 1609 – 1625.
- Thomas, L., Laake, J.L., Strindberg, S., Marques, F.F.C., Buckland, S.T., Borchers, D.L., Anderson, D.R., Burnham, K.P., Hedley, S.L. and Pollard, J.H. 2002. *Distance 4.0.* Release 1 . R esearch U nit f or Wi Idlife P opulation A ssessment, U niversity of S t. Andrews, UK. <u>http://www.ruwpa.st-and.ac.uk/distance/</u>
- Wood, S.N. 2006. *Generalized A dditive Models. An Introduction with R*. Chapman & Hall. London.